





NC Primary Roads



Participating Municipalities



Craven County



NC County Boundary

MAP 1



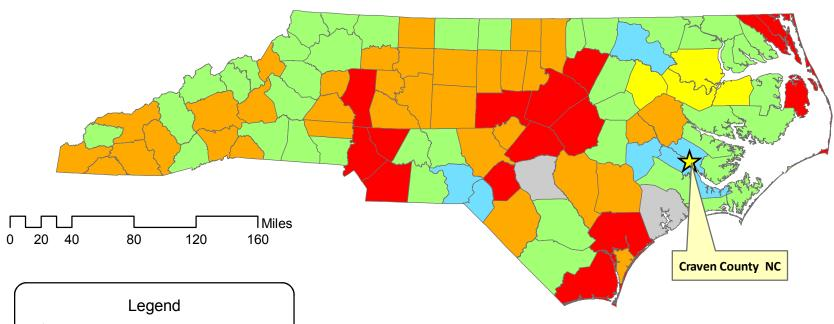


Craven County, North Carolina Regional Location





Population Growth 1990-2000 North Carolina Counties



Craven County, NC

Population Change

High Growth, High Net In-Migration

Modest Growth, Net In-Migration

Low Growth, Net In-Migration

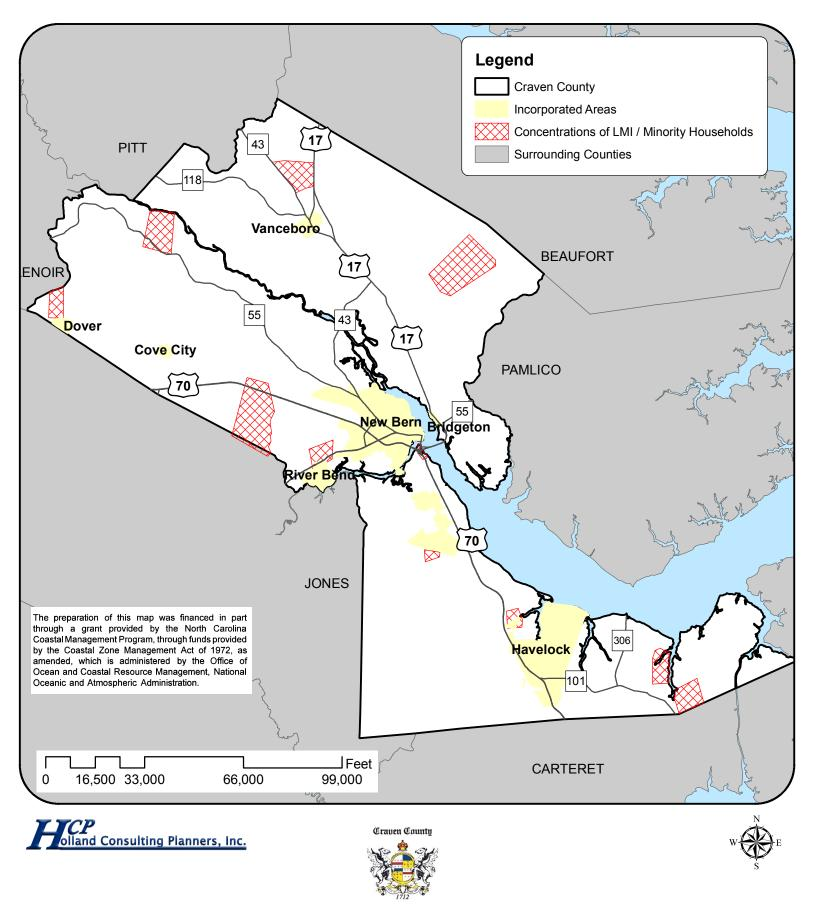
Low/Modest Growth, Net Out-Migration

Population Loss, Net Out-Migration

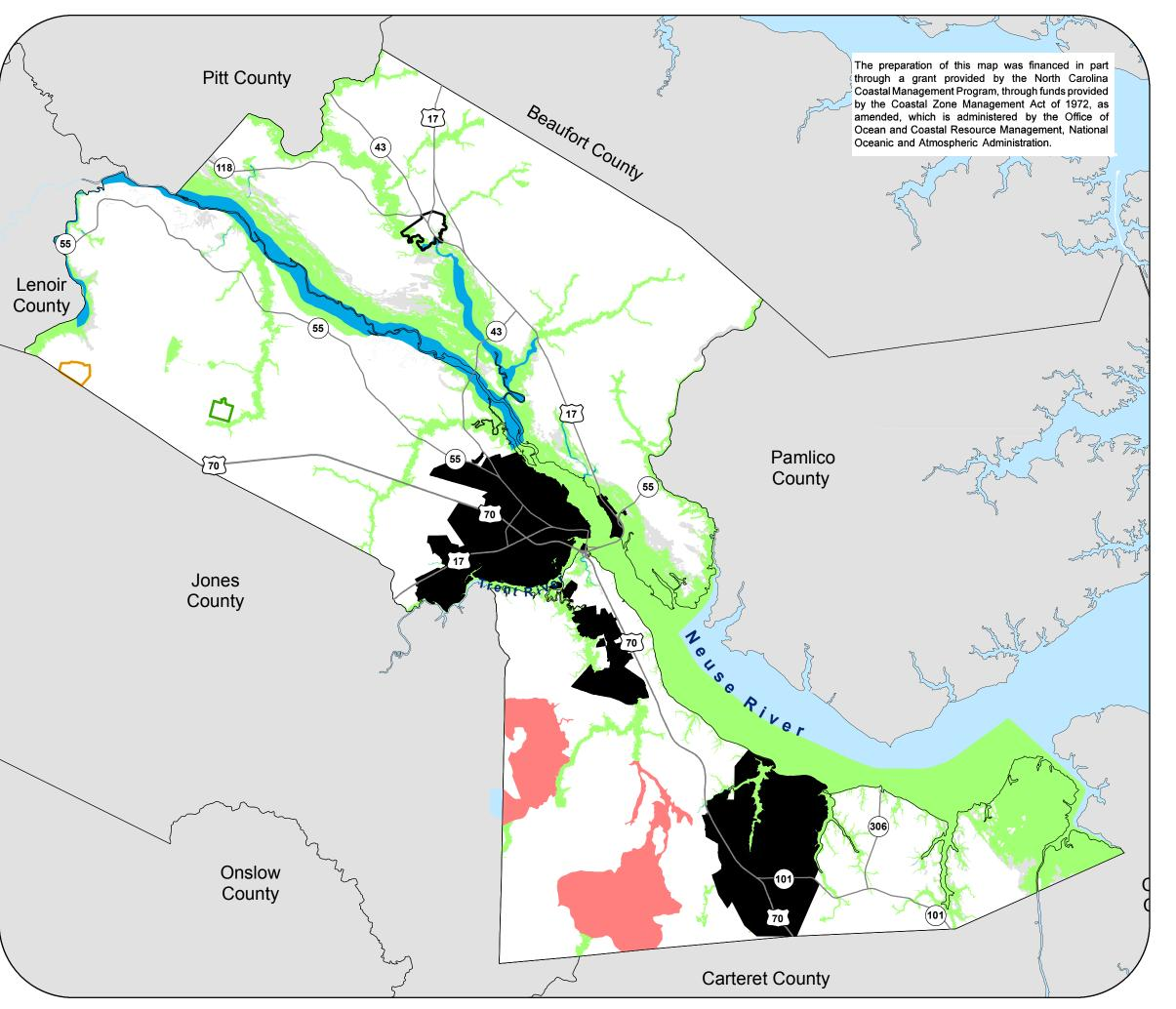
Extreme Natural Increase, Net Out-Migration

The preparation of this map was financed in part through a grant provided by the North Carolina Coastal Management Program, through funds provided by the Coastal Zone Management Act of 1972, as amended, which is administered by the Office of Ocean and Coastal Resource Management, National Oceanic and Atmospheric Administration.





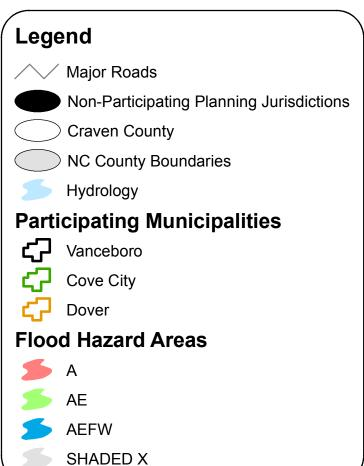
MAP 3 Craven County, NC Land Use Plan







Flood Hazard Areas

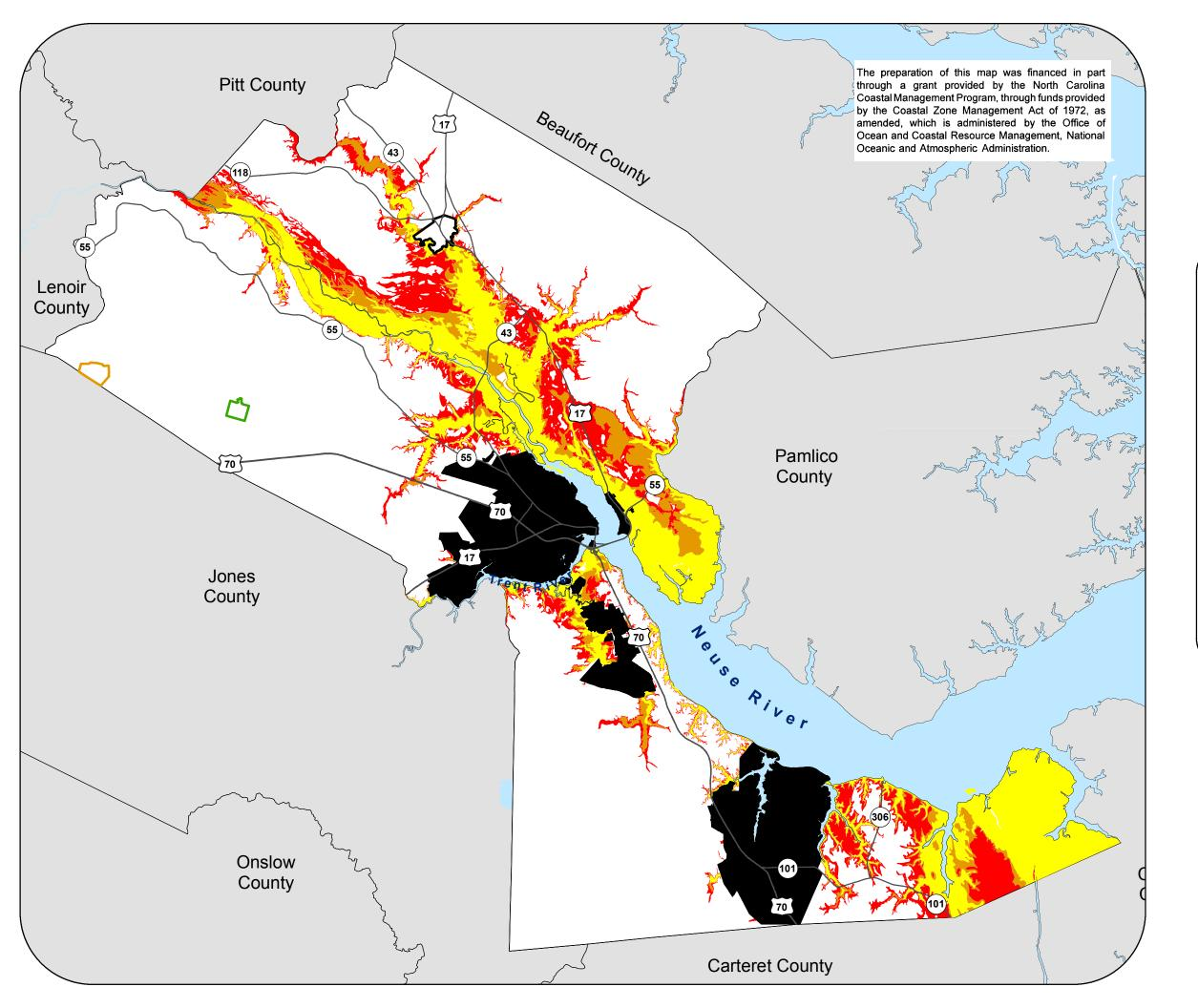




1 inch = 4 miles

Miles
0 1.5 3 6 9 12





MAP 5A

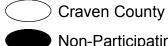


Craven County, North Carolina

SLOSH- Hurricane Inundation Slow Moving Hurricane

Legend

NC County Boundaries



Non-Participating Planning Jurisdictions



Major Roads



Hydrology

Participating Municipalities

Vanceboro



Cove City



SLOSH-Slow Moving Hurricane



Category 1 & 2



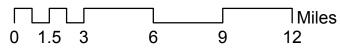
Category 3



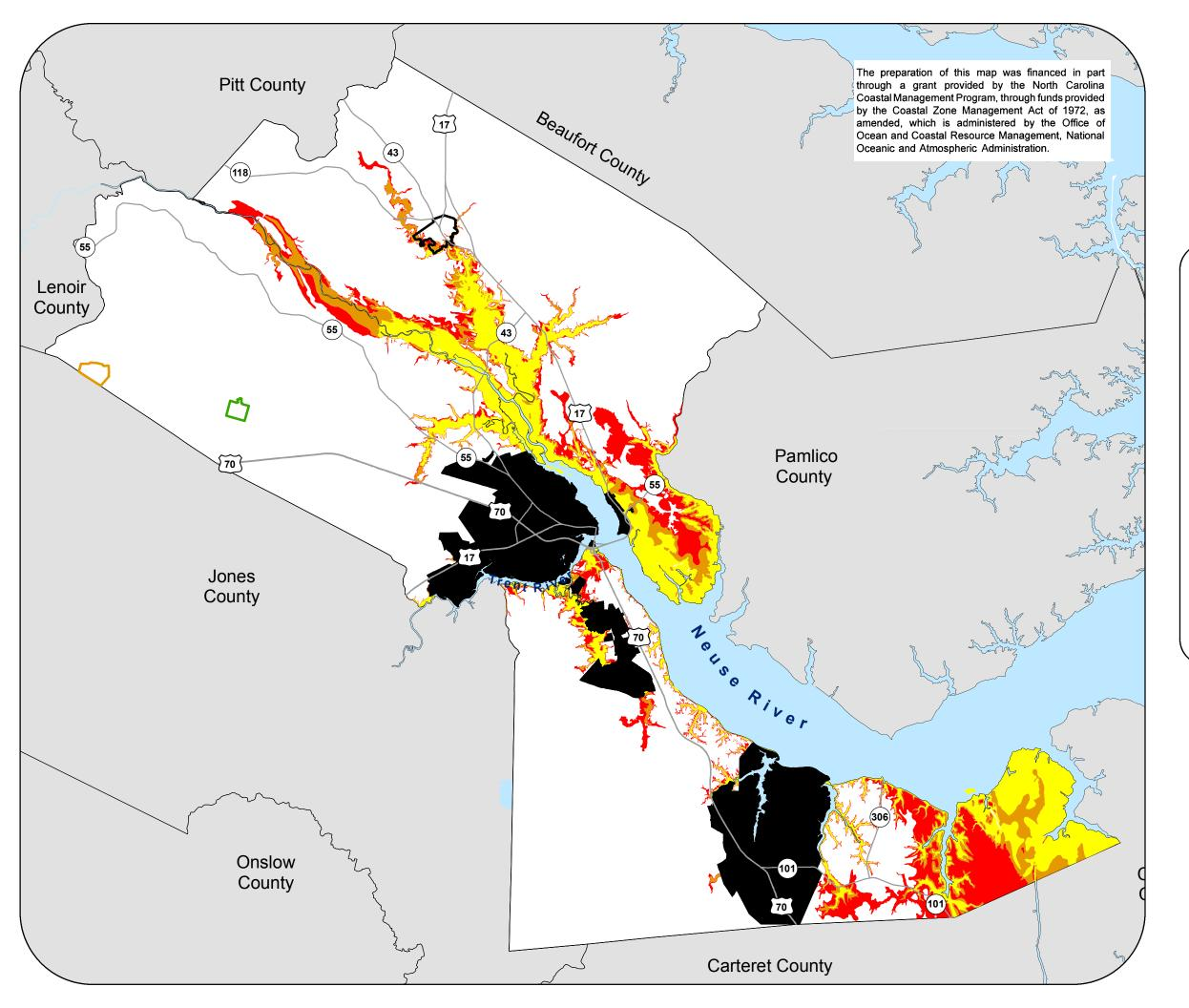
Category 4 & 5



1 inch = 4 miles









SLOSH- Hurricane Inundation Fast Moving Hurricane



NC County Boundaries

Craven County

Non-Participating Planning Jurisdictions

Hydrology

Participating Municipalities

C Vanceboro

Cove City

Dover

SLOSH- Fast Moving Hurricane

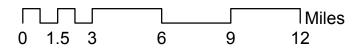
Category 1 & 2

S Category 3

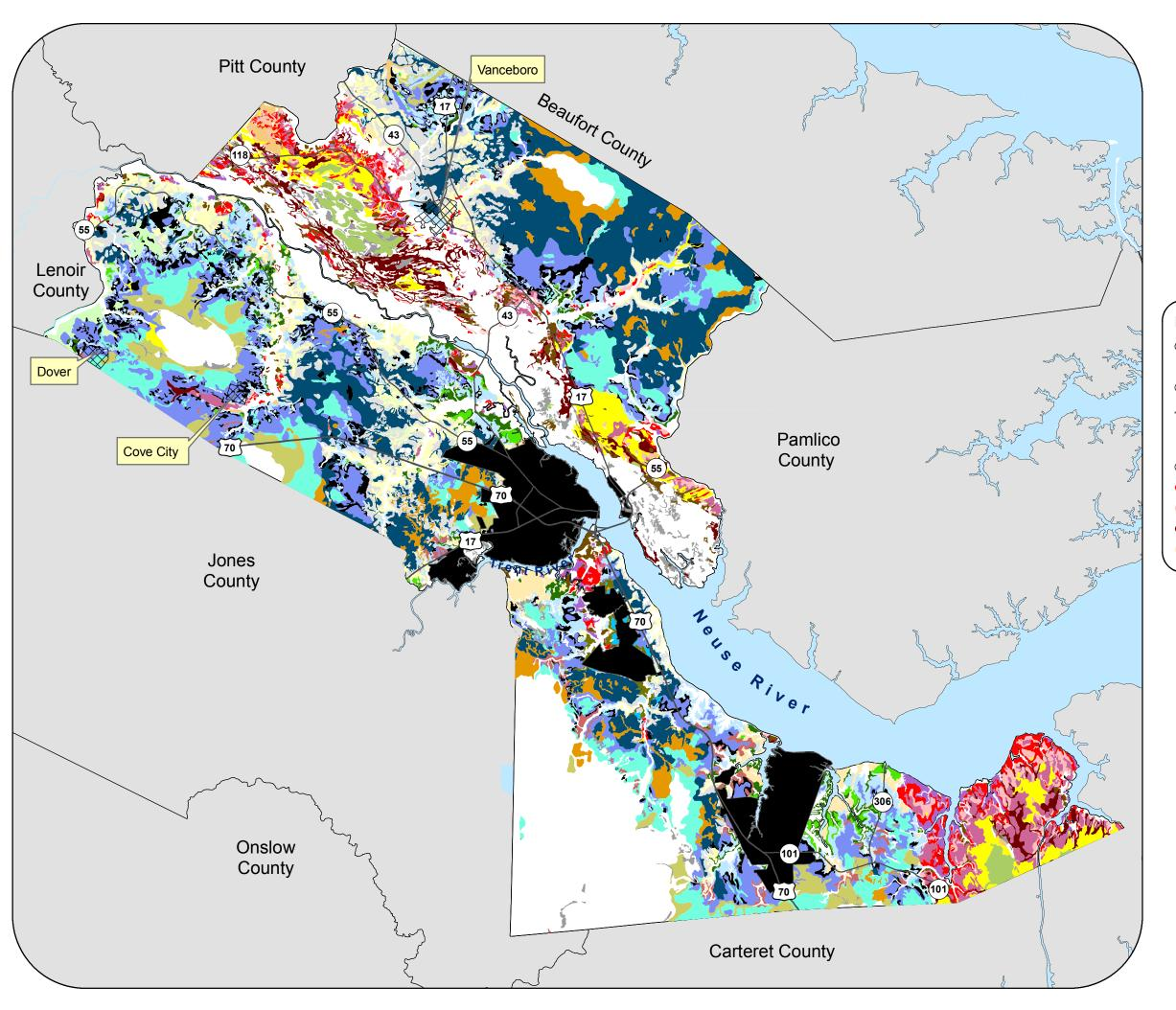
Category 4 & 5




1 inch = 4 miles








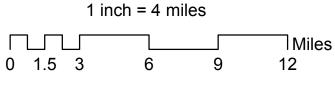


Prime Farmland Soils

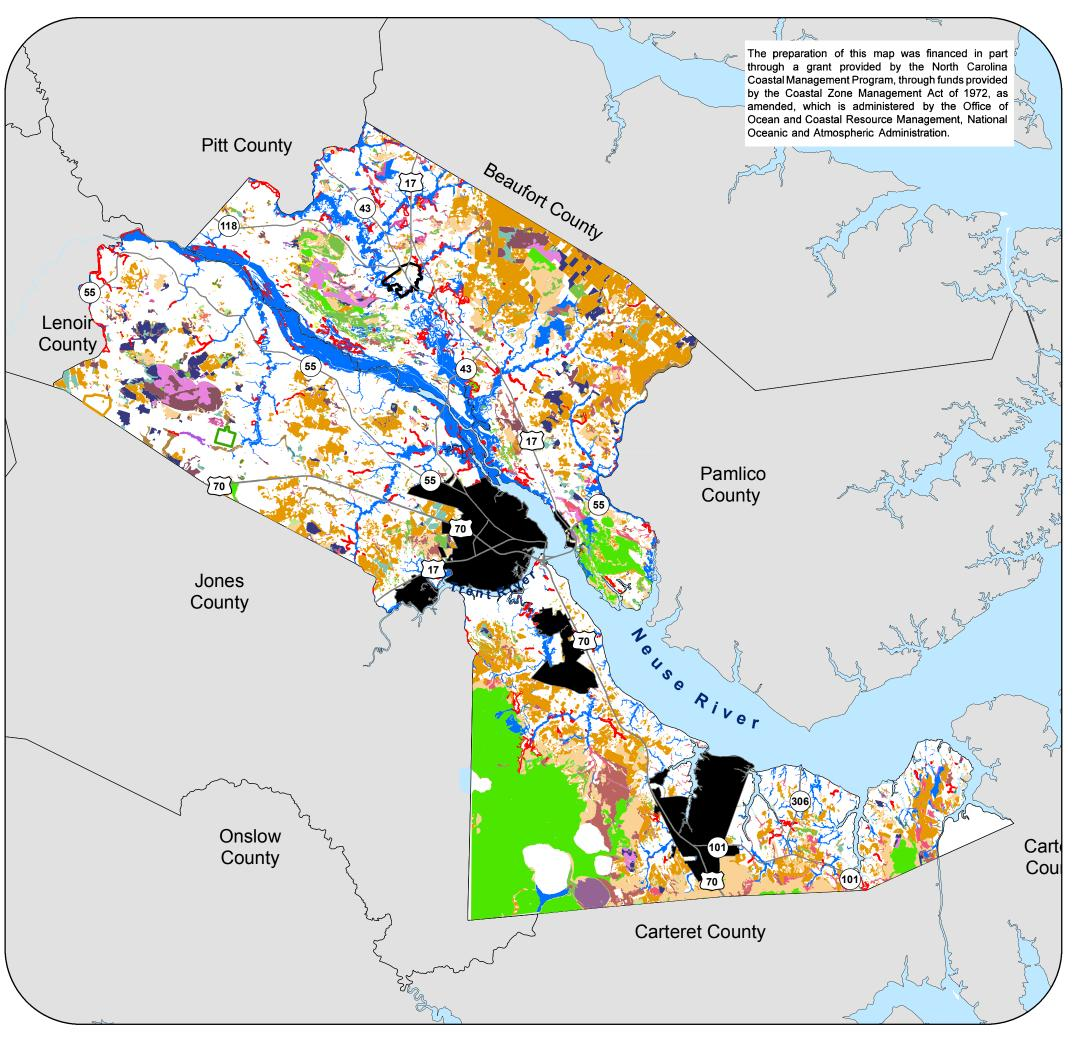




The preparation of this map was financed in part through a grant provided by the North Carolina Coastal Management Program, through funds provided by the Coastal Zone Management Act of 1972, as amended, which is administered by the Office of Ocean and Coastal Resource Management, National Oceanic and Atmospheric Administration.





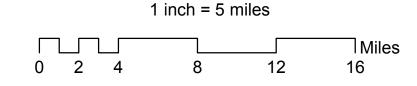




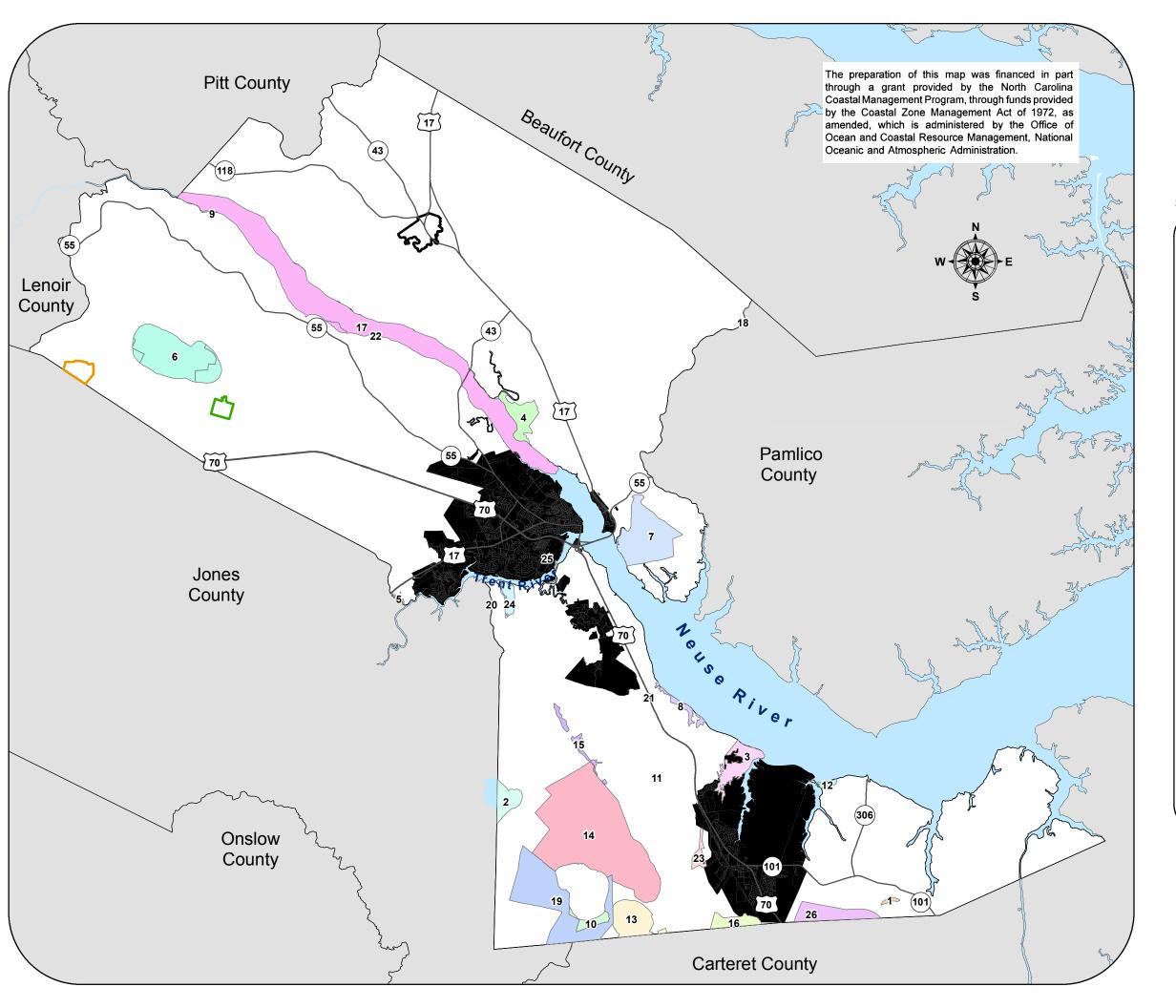
Wetlands







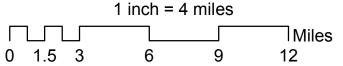






Significant Natural Heritage Areas







26. UNION POINT POCOSIN