

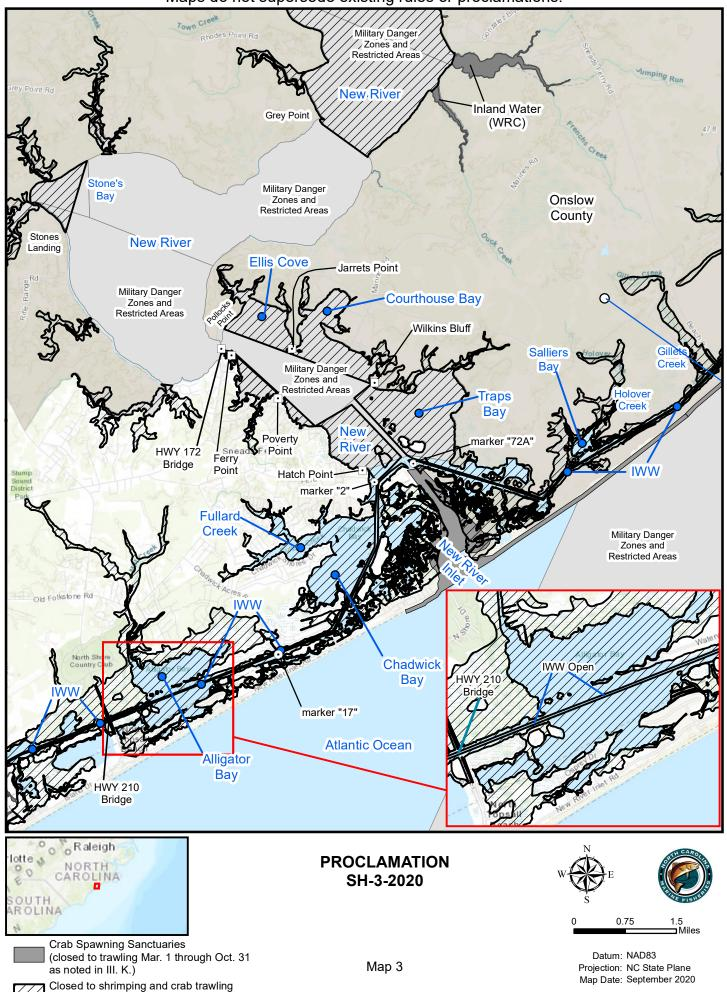
Map Date: September 2020

Closed to shrimping and crab trawling except as noted in III. G

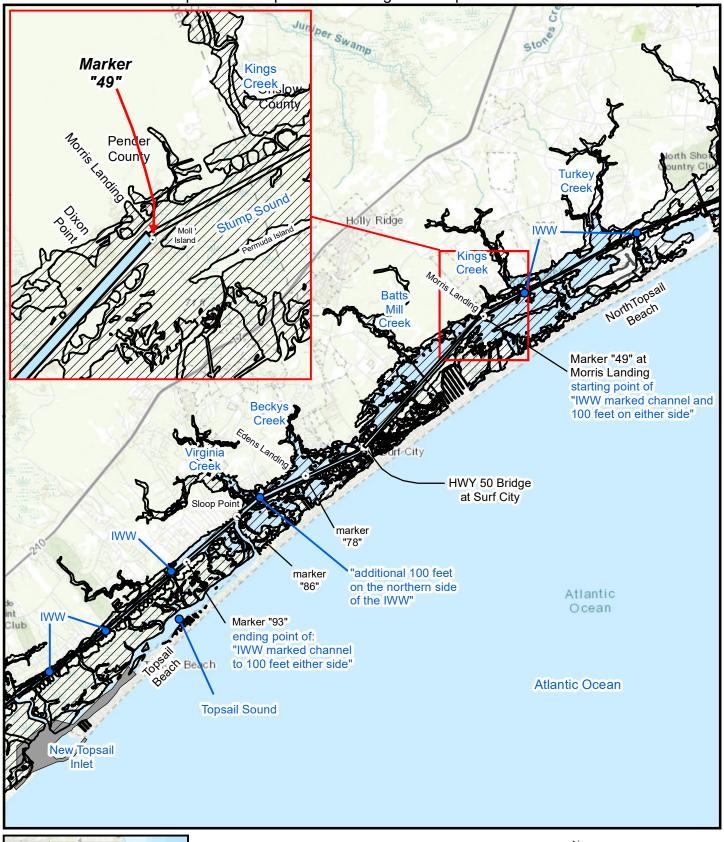
Maps are provided for illustrative purposes to assist the public. Maps do not supersede existing rules or proclamations. Onslow County Uniflite Bear Creek Rd IWW **Boat Basin** $Lym_{\partial n}Rd$ **IWW** marker Willis Landing "55" IWW Marine Corps Base Camp Lejeune Bear Island Marine Corps Base Camp Lejeune Banks Channel Suanders (Sanders) Creek Muddy Creek Military Danger Bear Zones and Creek Restricted Areas Shackelfoot The Channel Horseshoe marker "61" Banks **Atlantic Ocean** Channel marker "63" **Atlantic Ocean** Military Danger Zones and Restricted Areas Military Danger Zones and **Restricted Areas PROCLAMATION** SH-3-2020 0.25 0.5 Crab Spawning Sanctuaries Datum: NAD83 Map 2 (closed to trawling Mar. 1 through Oct. 31 Projection: NC State Plane as noted in III. K.) Map Date: September 2020

Closed to shrimping and crab trawling

except as noted in III. G



except as noted in III. G





Crab Spawning Sanctuaries (closed to trawling Mar. 1 through Oct. 31 as noted in III. K.)

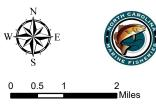
Map 4

PROCLAMATION SH-3-2020



Maps are provided for illustrative purposes to assist the public. Maps do not supersede existing rules or proclamations. Hampstead Pender County Inlet ge Creek **New Hanover** Marker 98 Channel County beacon "98" to the Futch marker "105" Green Channel IWW ounts **Butler Creek** (Utleys Channel) Nixon Channel Ogden Kings Grant **Mason Channel** to the all **IWW** Wrightsville Beach Mason Inlet drawbridge to the Atlantic Ocean ersity of NC Bradley Stokley Cut (Old Moores Inlet Channel) ilmington Beach Lee's Cut (Spring Landing Channel) Seagate **IWW Mott Channel Atlantic Ocean** Hewletts **Banks Channel** Masonboro Inlet Raleigh **PROCLAMATION** SH-3-2020





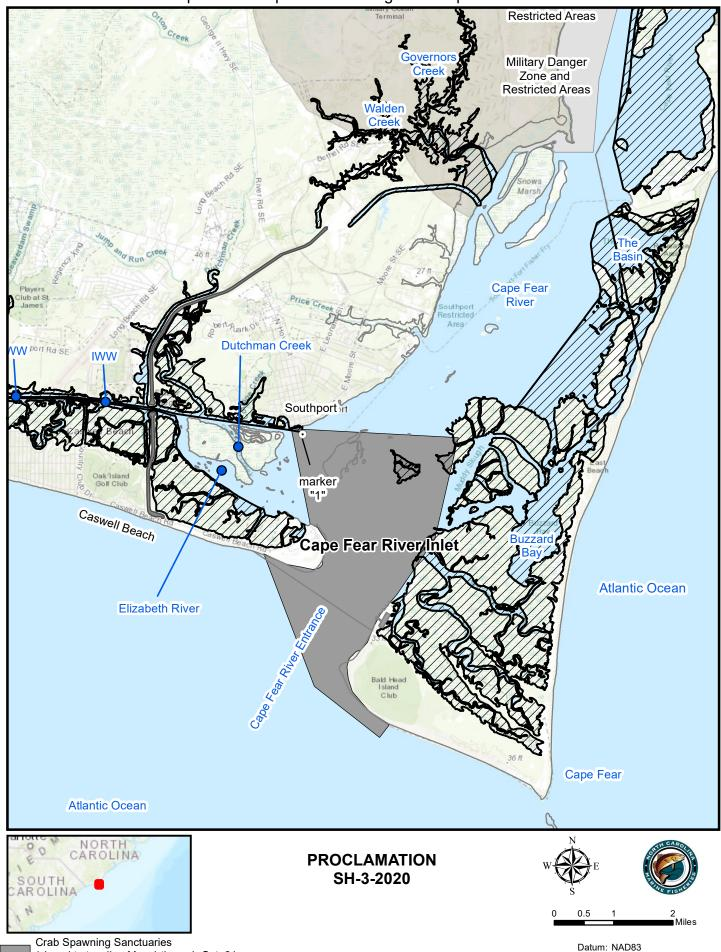


Map 6

Projection: NC State Plane

Map Date: September 2020

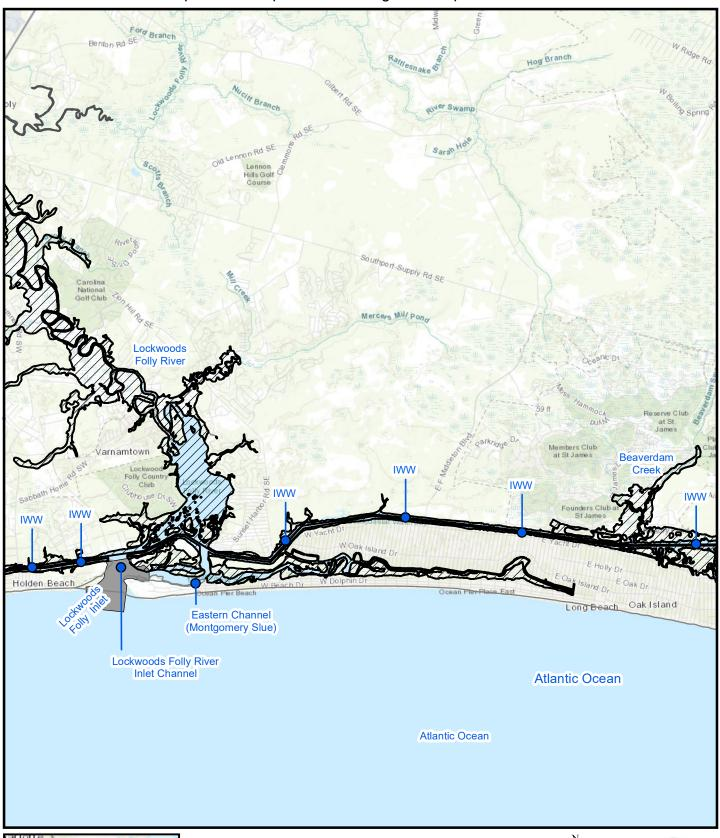
as noted in III. K.) Closed to shrimping and crab trawling except as noted in III. G



(closed to trawling Mar. 1 through Oct. 31

Projection: NC State Plane

Map Date: September 2020





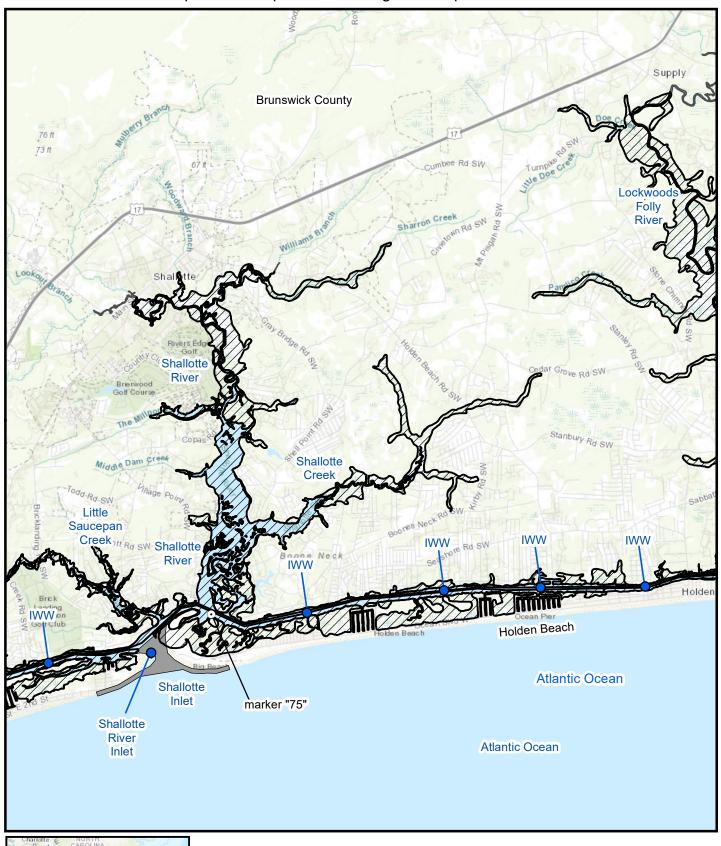
PROCLAMATION SH-3-2020





0 0.375 0.75

1.5 Miles





PROCLAMATION SH-3-2020





0.375 0.75

Map 9



Closed to shrimping and crab trawling except as noted in III. G

Map Date: September 2020