

Low Impact Development Basics for Water Quality Protection

April 18 & 19, 2023







National Estuarine Research Reserve System





Currituck Banks Reserve

Albemarle Sound

Kitty Hawk Woods Reserve

Buckridge Reserve

Greenville

Goldsboro

Rocky Mount

Kinston

New Bern

Pamlico Sound

Buxton Woods Reserve

Concord

Havelock

Jacksonville

Rachel Carson Reserve

Permuda Island Reserve

Wilmington **Masonboro Island Reserve**

Onslow Bay

Zeke's Island Reserve Bald Head Woods Reserve Bird Island Reserve

N.C. Coastal Reserve and National Estuarine Research Reserve

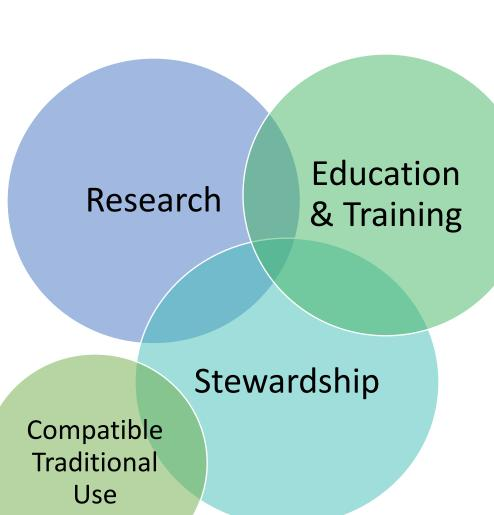


National Reserves



State Reserves

To practice and promote stewardship of coasts and estuaries through innovative research, education, and training using a place-based system of protected areas.



Mission



Social Media





North Carolina Coastal Reserve



Rachel Carson Reserve



Masonboro Island Reserve



@NCReserve



@NCReserve

Presentations Available Online

Home Permits & Rules Y

Outreach & Education ✓

Energy & Climate 🗸

Conservation ✓ News ✓

About 🗸

Past Workshop Resources



To obtain additional course documents from past workshops, please contact Coastal Training Program Coordinator <u>Whitney Jenkins</u> at 252-838-0882.

Coastal Training Program

Scheduled Workshops

Past Workshops

Today's Purpose

- Learn how land use decisions impact water quality
- Learn about Low Impact Development (LID) techniques that help protect water quality
- Learn about the costs and benefits of implementing LID
- Learn about managing stormwater control measures (SCMs) to meet state and local regulations and to maintain functionality and aesthetics
- Discuss how we can influence the use of LID within the development community
- Provide you continuing education credits while increasing your professional knowledge

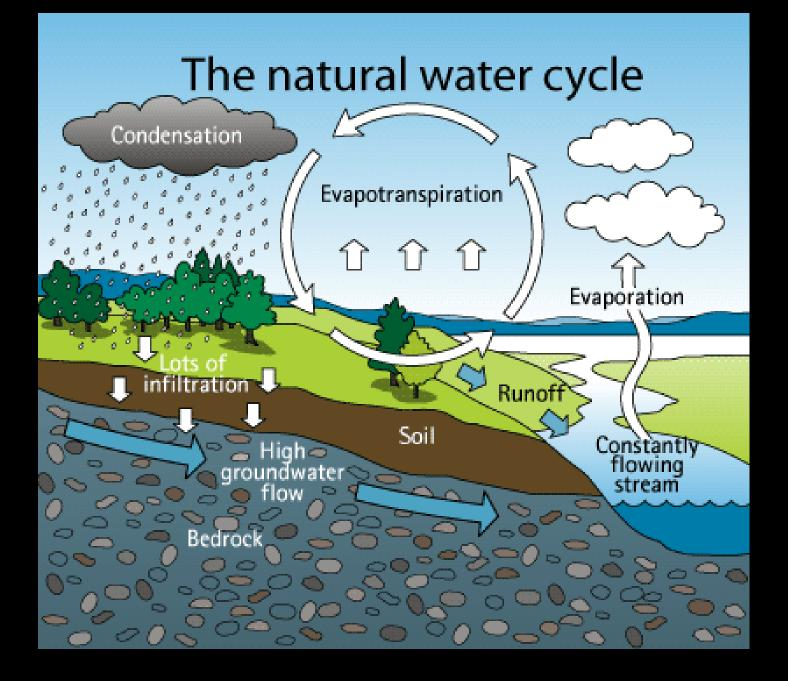
Agenda

- The Land Use Water Quality Connection Whitney Jenkins
- The North Carolina Watershed Game
- Break
- Low Impact Development (LID) Basics Whitney Jenkins
- Why LID makes Economic Sense Lauren Kolodij, North Carolina Coastal Federation
- Break
- Maintenance Costs of Stormwater Control Measures in North Carolina – Sarah Waickowski & Amber Ellis, N.C. State University
- Break
- Group Discussion: How do we influence LID within the development community? John Lennon, River Bluffs Development Corporation, Lauren Kolodij & Whitney Jenkins
- Adjourn

Logistics

- Your certificate of completion will be available at the end of today's class
- I will upload your license numbers to the NC Real Estate Commission this week
- I will send you an email this week that will include:
 - Workshop web page with links to presentations and resources
 - Workshop evaluation

The Land Use – Water Quality Connection



We have changed the natural hydrology.

Parking Lots



Parking Lots Continued



Parking Lot & Street Runoff


Ditching



Rooftop Runoff

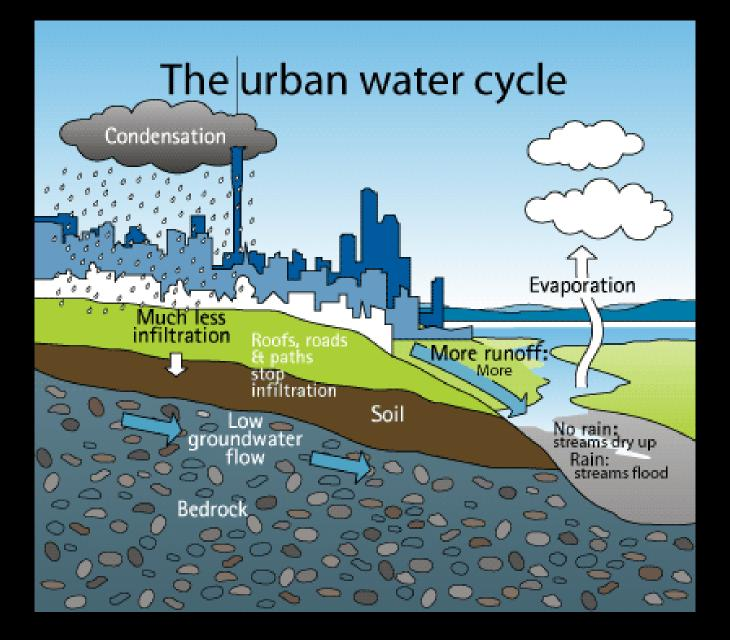


Curbs and Gutters



Vegetated Buffers & Living Shorelines






What is a watershed?

- A. An area of land defined by topography, not political boundaries?
- B. An area of land that catches rain and drains or seeps into a marsh, stream, river, or groundwater
- C. An area of land located in a river basin
- D. All of the above

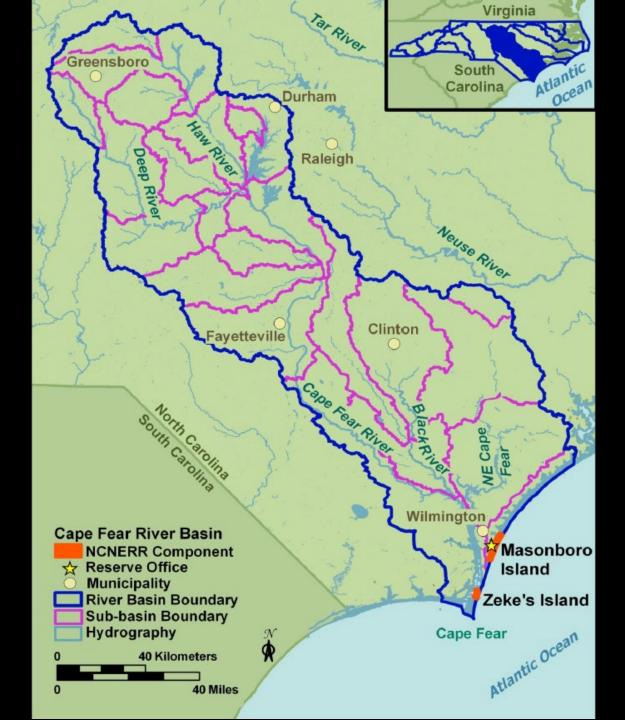
What is a Watershed?



What North Carolina River Basin do you live in?

- A. Cape Fear
- B. Chowan
- C. Lumber
- D. Neuse
- E. Pasquotank
- F. Roanoke
- G. Tar-Pamlico
- H. White Oak
- I. Other
- J. Don't know





What are the intended uses of our water resources?

- A. Aquatic life habitat
- B. Drinking water
- C. Swimming and fishing
- D. All of the above







Intended Uses of Water Resources

- Aquatic life habitat
- Drinking water
- Swimming
- Fishing

What is a Water Quality Impairment?

The inability of a water resource to meet its intended uses.

For example, an estuary is impaired when high levels of bacteria ban the harvesting of oysters.

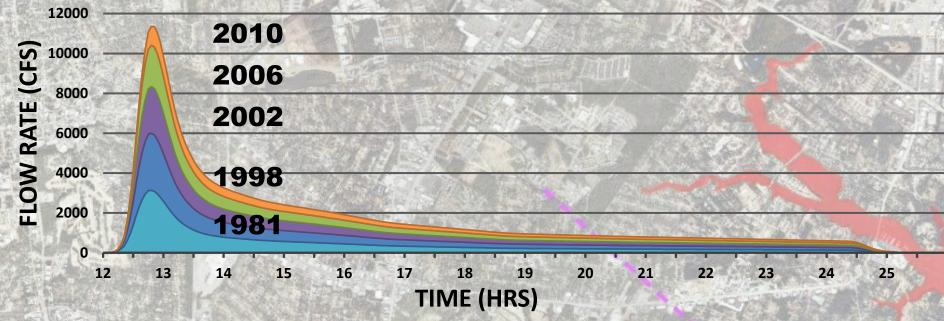
Shellfish Water Harvest Closure Map

https://ncdenr.maps.arcgis.com/apps/webappvi ewer/index.html?id=5759aa19d7484a3b82a8e4 40fba643aa

Swimming Advisory Map

https://ncdenr.maps.arcgis.com/apps/webappvi ewer/index.html?id=3a38378983874a88aeaf6c3 027292587

HEWLETTS CREEK WATERSHED 1-YR STORM HYDROGRAPHS



CHANGES IN SHELLFISH CLOSURE BOUNDARIES

	- AL		S-E-V	- MARIA	
A-1 SGA Identifier	ALL AND		17 Contractor	C. C. C. C.	
SGA Boundary	1. Com		Sec. Sa		
—— Closure Lines	RAN STI	C. A State of the second			A Star Star
SGA Classifications	2 2 2 2 2 2 2 2 2 2 2 2 2 2 2 2 2 2 2			1981	
APP		N	THE ARE SHE		a ser
CA-O		NAD83			0
CA-C	Locator Map	NC State Plane		Star 2	1 57 1
CSHA-P	Carlor Map	0 0.375 0.75		20	10

Pollution Sources: Point Source

Pollution Sources: Nonpoint Source

Pollutants of Concern

- Nutrients- nitrogen and phosphorus can lead to algal blooms, eutrophication, and fish kills
- Microbes- public health risk, can lead to closure of fishing areas and loss of revenue (i.e. bacteria, viruses, parasites)
- Sediment- clogs drainageways, clouds rivers, and degrades aquatic habitat





Nutrients



Eutrophication

®yamaha 115







1

CLOSED AREA UNLAWFUL TO TAKE OYSTERS, CLAMS OR MUSSELS.

CLAMS, OR MUSSELS. SHELLFISH MAY CAUSE SERIOUS ILLNESS IF EATEN.

NC MARINE FISHERIES



ATTENT SWIMMING IN THIS AREA **IS NOT RECOMMENDED. BACTERIA TESTING INDICATES LEVELS OF CONTAMINATION THAT MAY BE HAZARDOUS TO** YOUR HEALTH. THIS **ADVISORY AFFECTS** WATERS WITHIN 200' OF THIS SIGN. OFFICE OF THE STATE HEALTH DIRECTOR

Sediment

315C

CAT

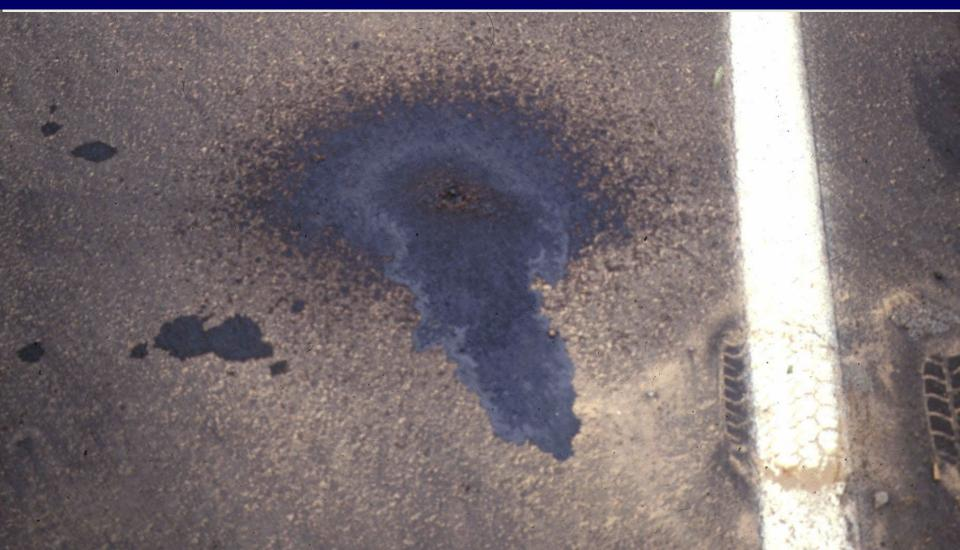
CAT



Sediment

Sediment

Stormwater pollutants also include any materials that can build up on impervious surfaces: oil, grease, trash, auto fluids, dirt, etc.



So what's the bottom line...

- Everything is connected
- What we do on the land affects...
 - Water quality
 - Animal habitat
 - Our economy (i.e. tourism, commercial fishing)
 - Our quality of life
- It has been proven that conventional development does not protect water quality
- We can develop the land AND protect water quality



Overall Goals:

- Introduce concepts
- Be involved in land use decisions
- Wear different hats
- Learn from each other

- Board is a fictional watershed
- Currently, there are 300 pollution units entering the waterbody, including upstream sources

Algal blooms are occurring periodically & there were fish kills this summer. What can cause this?

- A. Excess nutrients
- B. Bacteria
- C. Viruses
- D. Sediment
- E. All of the above

Submerged aquatic vegetation (or seagrass) has been lost in some areas of the sound because the sunlight cannot reach the plants. What can cause this?

- A. Excess nutrients
- B. Bacteria
- C. Viruses
- D. Sediment
- E. All of the above

Oyster beds have been closed to harvesting. This is due to high levels of bacteria found in the water. Where are the microbes coming from?

- A. Pet waste
- B. Wildlife waste
- C. Failing septic systems
- D. Sewer system overflows
- E. Improperly managed livestock
- F. Marinas with no pump-out stations
- G. All of the above

This waterbody isn't meeting its intended uses!

- There needs to be a reduction in pollution reaching the waterbody
- Goal: Reduce the pollution load to the sound to the pre-established limit of 130 pollution units
- Local government, businesses, & residents have decided to reduce pollution coming from stormwater before new rules are imposed upon them

- There are five land uses on this game board
 - Agriculture/Forest
 - Residential
 - Downtown
 - Commercial
 - Park/Golf Course/Undeveloped
- You will be divided into game groups
- Two or three-person teams for each land use
- Each land use has five "solution cards" that can be played to reduce pollution, but all cost "money"

Rules of Game

- Each team gets a budget of 6 candies
- Each team plays 1 solution card per round and explains the card and why it was chosen
- Pay the banker after playing the solution card
- Teams cannot swap solution cards
- After each round the banker will determine the new pollution unit amount for the waterbody
- Goal: reduce pollution (as a group) from 300 to 130 units
- Have fun!