North Carolina Oyster Fishery Management Plan AMENDMENT 3

By

North Carolina Division of Marine Fisheries

North Carolina Department of Environment and Natural Resources Division of Marine Fisheries 3441 Arendell Street Post Office Box 769 Morehead City, NC 28557

April 2014

Petition for rulemaking presented to and approved by MFC Amendment Process Initiated Draft Amendment presented for public and regional AC comments* Draft Amendmentapprovedby MFC for review by the secretary andJLCGO Draft Amendment approved by MFC for rulemaking

Amendment adopted and rules implemented

May 2012 May 2012 July/August 2012

August 2012 February 2013 April 2014

Amendment 3 to the N.C. Oyster Fishery Management Plan Seed Oyster Management Areas April1, 2014

I. ISSUE

The issue is a petition for rulemaking submitted by shellfish lease and franchise holders in Onslow County to add a seed oyster management area in the vicinity of New River Inlet to reduce travel time and costs compared to using existing seed oyster management areas in Carteret and Pender counties. The N.C. Marine Fisheries Commission accepted the petition for rule making at the May 9-11, 2012 business meeting. The proposed changes in oyster management strategy require an amendment to the N.C. Oyster Fishery Management Plan.

II. ORIGINATION

This issue originates from Tony and Gilbert Grant and other shellfish culturists in Onslow County.

III. BACKGROUND

The use of natural and managed oyster producing areas as a source of seed for oyster culturists has been a major resource for the oyster industry in many states including Connecticut, New Jersey, Delaware, Virginia, and Louisiana. The oyster areas set aside as a source for seed typically (but not always) contain oyster stocks that exhibit growth or survival characteristics that make them unsuitable for production of marketable oysters. These oysters can be transplanted to more suitable environmental and habitat conditions and produce a marketable product. Transplanting of seed oysters is usually done by holders of private shellfish rights but can also be accomplished by government agencies on public bottoms.

Seed oysters are normally stunted, slow growth or thin, elongated oysters found in areas near the limits of environmental tolerances for the species. When removed from overcrowding and salinity stresses, these oysters change their growth patterns and become suitable for marketing in a period ranging from 10-12 months to three years depending on source and growout area conditions. The importance of seed oyster areas has diminished as relaying of polluted oyster stocks increased due to proliferation of closed harvest areas and a much shorter time to market of from six weeks to four or five months. However, sources of seed continue to be a concern in areas where resources in permanent harvest closure areas are not abundant.

Shellfish lease and franchise holders are required to obtain a permit to transplant oysters from seed oyster management areas and must submit a report of the amount of seed oysters and shell transplanted. Oyster transplanting activities may be conducted from the end of oyster season through September 15 each year. During the period 1997-2011 there were 539 reports filed by shellfish growers holding permits to transplant oysters from seed oyster management areas. They reported transplanting 92,211 bushels of seed oysters during that 15-year period. On average, 36 permit holders each reported transplanting 171 bushels of seed oysters annually [Division of Marine Fisheries (DMF), Resource Enhancement Section]. Most of the transplanting activity occurs in the Pender County seed oyster management areas.

The resources utilized from seed oyster areas are surprisingly similar to those taken from polluted areas on an average, annual per permit basis: 171 bushels for seed areas vs. 221 bushels for polluted areas. The differences become evident when comparing cumulative numbers over the 15-year analysis period when there were 421 more permit reports filed and 120,324 more bushels reported for relay activities (DMF, Resource Enhancement Section). These differences are most likely attributable to the widespread availability and much larger

resource base of polluted areas. However, the amount of oysters transplanted from seed oyster management areas and relayed from polluted areas to private shellfish beds has shown an increasing trend since the last analysis in 2005.

There are currently six designated seed oyster management areas in North Carolina: two in Dare County at the southern end of Roanoke Island, one in Pamlico County in Bay River, one in White Oak River that occurs in Carteret and Onslow counties, and two in Pender County in and near Virginia Creek (Attachment 1). The seed oyster areas in Virginia Creek and White Oak River have been impacted by pollution closures. Pollution closures limit the time allowed for transplanting since relay from polluted areas can only occur during a six-week period following the closure of oyster season.

IV. AUTHORITY

North Carolina General Statutes

113-134. Rules.

113-182. Regulation of fishing and fisheries. Legislative findings and declaration of policy; authority of Marine Fisheries Commission.

113-203. Transplanting of oysters and clams.

143B-289.52. Marine Fisheries Commission – powers and duties.

North Carolina Fisheries Rules for Coastal Waters (15A NCAC)

03K .0208 Seed Oyster Management Areas

V. DISCUSSION

The petitioners assert that the addition of a seed oyster management area in the Swan Point area and Possum Bay would minimize travel time and greatly reduce gasoline consumption (Figure 1). They also claim the proposed seed oyster management areas are not used for harvesting oysters due to their small size.

A survey of the bottom types and shellfish resources in the proposed seed oyster management areas conducted by DMF's Shellfish Mapping staff between June 28 and July 17, 2012 substantially confirmed their assertions. Only 7.5% of the 15,409 oyster sampled in the proposed Possum Bay area and 7.3% of the 12,860 oysters sampled in the proposed area near Swan Point were of legal harvestable size. It should be noted that in each of the proposed areas there were a few meter square samples that produced 200-300 legal-size oysters each with individual percentages of legal-size oysters up to 23%. However, the overall percentages would not indicate high harvest activity especially considering the growth patterns of the oysters in these areas. Oyster resources in areas adjacent to the proposed seed oyster management areas were similar to those sampled within the proposed sites. The vast majority of the oysters sampled were on intertidal, hard, non-vegetated, shell bottoms (Attachment II).

The three largest producers of oysters from private shellfish bottoms are Topsail Sound, Stump Sound and Newport River. These water bodies are located in Pender, Onslow and Carteret counties. These three counties also contain the highest number and acreage of private shellfish bottoms in the state. The proposed seed oyster management areas will be centrally located between the existing areas at Virginia Creek in Pender County and White Oak River on the Onslow-Carteret county border and will be centrally located in the area of highest oyster culture activity and occurrence of privately held shellfish bottoms. In Onslow County there are 27 shellfish franchises encompassing 201 acres and 53 shellfish leases encompassing 488 acres.

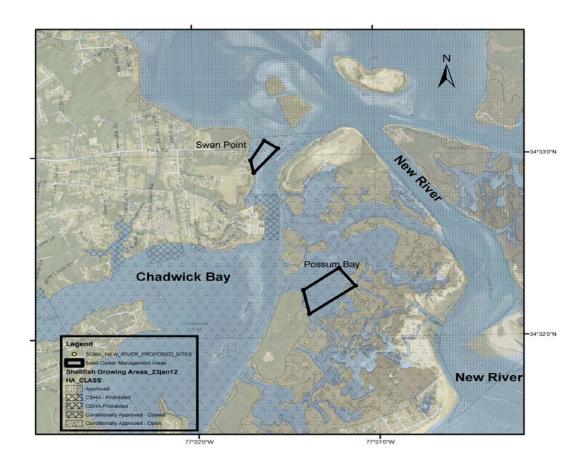


Figure 1. Proposed Seed Oyster Management Areas in Onslow County

In 2011, 37 shellfish franchise and lease holders obtained permits to transplant seed oysters. In 2012, the number obtaining permits was 30. The seed oyster management areas in White Oak River and Virginia Creek have been impacted by pollution closures reducing the time period for transplanting oysters form those areas. Transplanting activities from polluted areas (called relaying) are only allowed during a six-week period following the close of the regular oyster season. Transplanting activities from seed oyster management areas may be conducted from April 1 through September 15.

The Blue Ribbon Advisory Council on Oysters (1995) identified the lack of seed oyster resources as an impediment to oyster culture in North Carolina and recommended establishing managed seed oyster beds in each major coastal water body in the state.

Seed oyster management areas are open to public harvest during the regular oyster season. Shellfish lease and franchise holders are limited to transplanting no more than 100

bushels from seed oyster management areas for each acre of area held under lease or franchise with a maximum of 1000 bushels for the entire lease or franchise.

VI. PROPOSED RULE(S)

15A NCAC 03R .0116 DESIGNATED SEED OYSTER MANAGEMENT AREAS

The Seed Oyster Management Areas referenced in 15A NCAC 03K .0208 are delineated in the following coastal water areas:

- (1) Croatan Sound and tributaries: Cedar Bush Bay Seed Oyster Management Area, within the area described by a line beginning at a point 35° 50.0383' N 75° 40.0712' W; running easterly to a point 35° 50.2328' N 75° 39.4930' W; running southeasterly to a point 35° 49.3831' N 75° 39.1521' W; running southwesterly to a point 35° 48.8000' N 75° 39.5000' W; running westerly to a point 35° 48.6333' N 75° 40.7000' W; running northerly to a point 35° 49.7000' N 75° 40.6333' W; running northeasterly back to the point of beginning;
- Croatan and Roanoke sounds and tributaries: Wanchese Marshes Seed Oyster Management Area, within an area described by a line beginning at a point 35° 49.0000' N 75° 38.3000' W; running northerly to a point 35° 49.2243' N 75° 38.3000' W; running easterly to a point 35° 49.0806' N 75° 37.5293' W; running easterly to a point 35° 49.2893' N 75° 37.0335' W; running northeasterly to point 35° 49.5541' N 75° 36.9715' W; running southerly to a point 35° 49.0000' N 75° 36.5500' W; running southwesterly to a point 35° 48.1500' N 75° 36.9500' W; running westerly to a point 35° 48.1000' N 75° 37.6333' W; running northwesterly to the point of beginning;
- (3) Pamlico Sound and tributaries: Bay River Seed Oyster Management Area, within an area described by a line beginning at a point 35° 10.7670' N 76° 36.7000' W off Spencer Point; running southeasterly to a point 35° 10.5330' N 76° 36.4670' W; running westerly to a point 35° 10.4670' N 76° 36.6500' W; running northwesterly to a point 35° 10.8000' N 76° 36.9170' W, running easterly to the point of beginning;
- (4) White Oak River: White Oak River Seed Oyster Management Area, within an area described by a line beginning at a point 34° 43.0774' N 77° 06.8610' W on the White Oak River/Stevens Creek polluted area line; running northeasterly to a point 34° 43.4006' N 77° 06.1293' W on the east shore; running southerly along the shoreline to a point 34° 43.0755' N 77° 06.1187' W; running southwesterly to a point 34° 42.8800' N 77° 06.7975' W on the White Oak River/Stevens Creek polluted area line; running northerly to the point of beginning;
- (5) New River area:
 - (a) Possum Bay Seed Oyster Management Area, within an area described by a linebeginning at a point 34° 32.1256' N 77° 21.3781' W; running northeasterly to a point 34° 32.2773' N 77° 21.1194' W; running northwesterly to a point 34° 32.3365' N 77° 21.1720' W; running southwesterly to a point 34° 32.2068' N 77° 21.3958' W; running south to the point of beginning; and
 - (b) Swan Point Seed Oyster Management Area, within an area described by a line beginning at a point 34° 32.9488' N 77° 21.6843' W; running southerly to a point 34° 32.9040' N 77° 21.6704' W; running northeasterly to a point 34° 33.0376' N 77° 21.5339' W; running northwesterly to a point 34° 33.0693'N 77° 21.5923' W; running southwesterly to the point of beginning; and
- (6) Topsail Sound and tributaries:

- (a) Virginia Creek Seed Oyster Management Area, within an area described by a line beginning at a point 34° 25.4620' N 77° 36.0074' W on the north shore; running southerly to a point 34° 25.1346' N 77° 36.0640' W on the south shore; running easterly and southerly along the shoreline to a point 34° 24.9438' N 77° 35.5325' W on Sloop Point; running northeasterly to a point 34° 25.0988' N 77° 35.2920' W on the north shore; running northwesterly along the shoreline to the point of beginning; and
- (b) Topsail Sound Seed Oyster Management Area, within an area described by a line beginning at a point 34° 24.6555' N 77° 35.6012' W across the IWW from Sloop Point; running southeasterly to a point 34° 24.3677' N 77° 35.2015' W; running northeasterly to a point 34° 24.5260' N 77° 35.1070' W; running northwesterly to a point 34° 24.8690' N 77° 35.2872' W; running southwesterly to the point of beginning.

History Note: Authority G.S. 113-134; 113-182; 113-201;113-203; 113-204; 143B-289.52;

Eff. October 1,2008. October 1, 2008;

Amended Eff. April 1, 2014.

VII. PROPOSED MANAGEMENT OPTIONS

(+ Potential positive impact of action)(- Potential negative impact of action)

A. Status quo

- Less harvest pressure and negative habitat impacts on an existing oyster resource and habitat
- + No additional enforcement and administrative responsibilities on limited staff
- Continued hardship on area leaseholders attempting to supply markets with oysters
- Fails to take advantage of an opportunity for expansion of a low impact fishery

B. Create the proposed seed oyster management areas

- Decreases expenses and travel time for leaseholders transplanting seed oysters for growout
- + Provides an opportunity to expand a low impact fishery
- Creates a modest increase in enforcement and administrative responsibilities for staff
- Increases harvest pressure and habitat impacts on an existing oyster resource and habitat

VIII. RECOMMENDATION

The proposal to create seed oyster management areas at Swan Point and Possum Bay in Onslow County is supported by the Shellfish/Crustaceanadvisory committee and the Southern and Northern regional advisory committees. The DMF position is support of the designation of the seed oyster management areas with modifications to align the boundaries more closely with the seed oyster producing areas.

The N.C. Marine Fisheries Commission approved draft Amendment 3 to the N.C. Oyster Fishery Management Plan for review by the secretary of the Department of Environment and Natural Resources and the Joint legislative Commission on Governmental Operations at the August 2012 business meeting. The preferred management option selected by the commission for Amendment 3 included the modifications to the boundaries of the seed oyster management

areas in the DMF position. The modified boundaries are included in section VI. Proposed Rule(s) above.

IX. LITERATURE CITED

Frankenberg, D. 1995. North Carolina Blue Ribbon Advisory Council on Oysters: Final Report on Studies and Recommendations. North Carolina Department of Environment, Health, and Natural Resources. Raleigh, NC.

Prepared by Mike Marshall

Mike.Marshall@ncdenr.gov 252-808-8077

4/1/2014

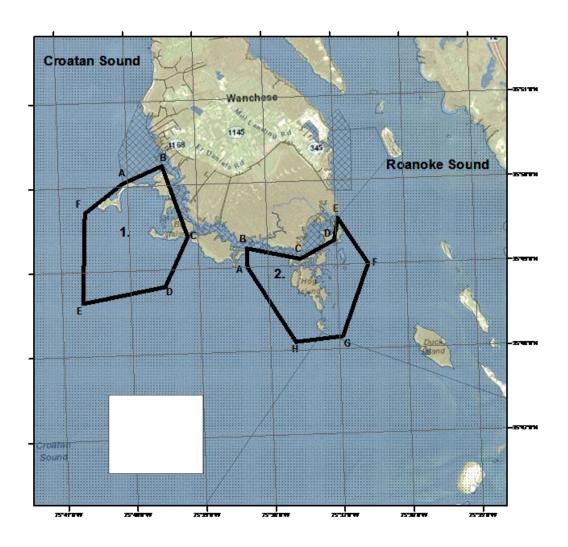
Brian Conrad

Brian.Conrad@ncdenr.gov

252-808-8061

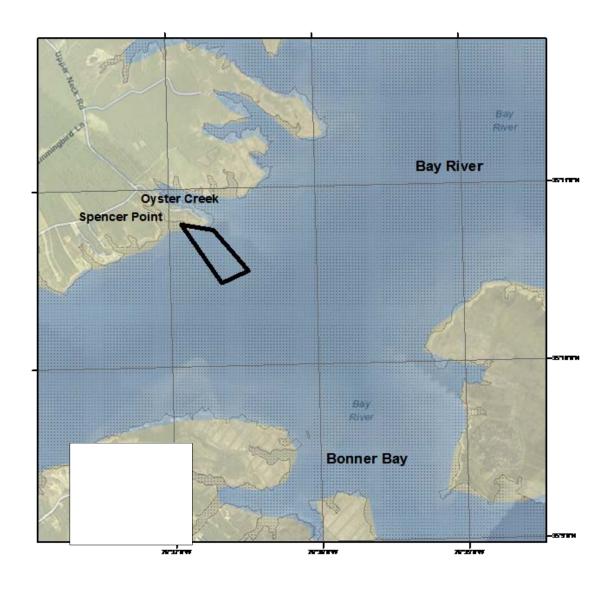
ATTACHMENT 1. EXISTING SEED OYSTER MANAGEMENT AREAS

CEDAR BUSH BAY & WANCHESE MARSHES SEED OYSTER MGMT. AREAS Dare County



BAY RIVER SEED OYSTER MANAGEMENT AREA

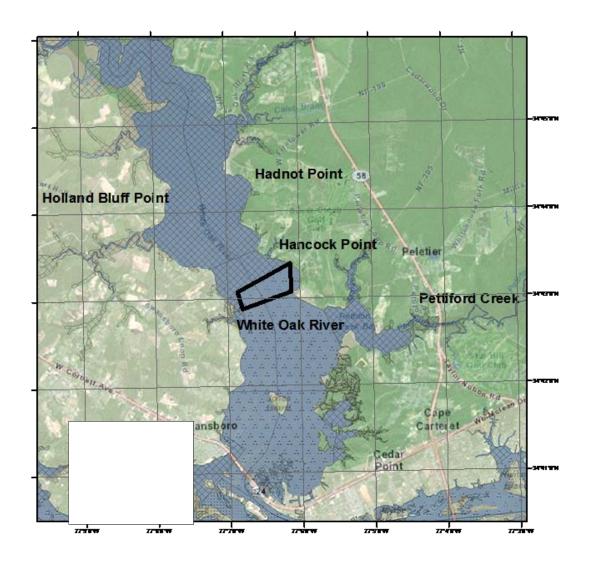
Pamlico County



WHITE OAK RIVER SEED OYSTER MANAGEMENT AREA

Carteret and Onslow Counties

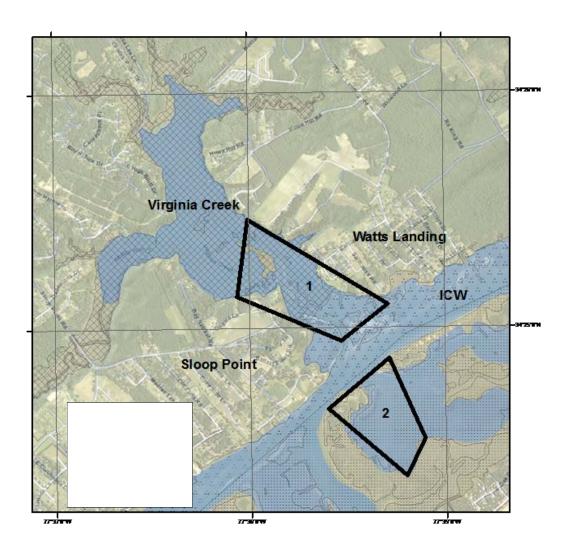
HAND HARVESTING ONLY



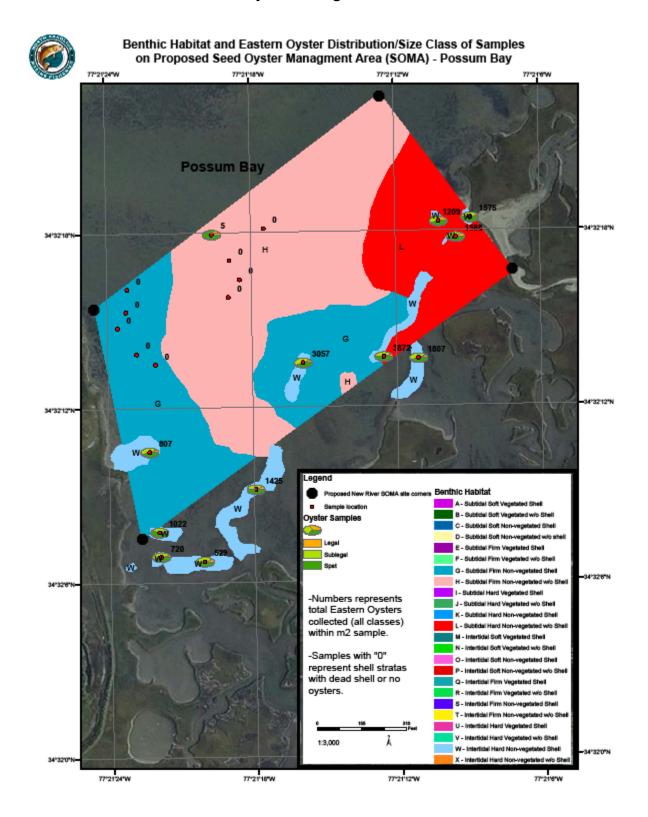
VIRGINIA CREEK SEED OYSTER MANAGEMENT AREAS

Pender County

HAND HARVESTING ONLY

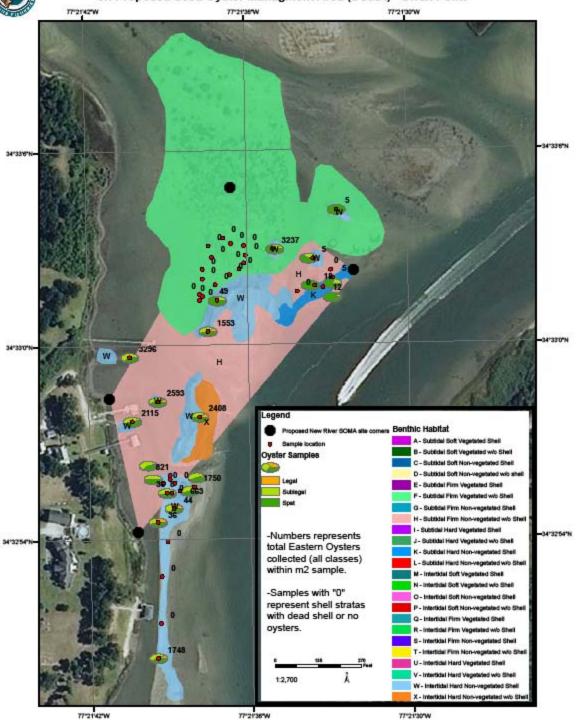


Attachment II. Shellfish Bottom Survey Results for the Proposed Possum Bay and Swan Point Seed Oyster Management Areas





Benthic Habitat and Eastern Oyster Distribution/Size Class of Samples on Proposed Seed Oyster Managment Area (SOMA) - Swan Point



			П	П	Оуни	Oyeer	Oyeav	Total			Own	Chen		Total	-	Sameta.		Sediment. Type:	DMEN	SAV		Temp Surface (*	Temp Batters (*	Suffice	Salesy Ballon	DO ENGL)	DO IngsJike	LAT_DD	LONLDO		
Service	Looder	Steam D	Spen	Date	6046	Select	Lace	OHEN	Ches sand	Ownt M.	Cherry	Char	Sand Care	Torse.	Concert	101000	Own	Rabon	Ches	Steader	Death (No.	a	a	5000	000	Burbace	- 90	MManon	Microso	LAT DD	SON DD
- 1	Proposed Seron Point SCANA	W-1	w	83812	735	890	135	1,350		2			2	0		1.00	905	894.	0		۰	30.6	30.5	30.0	800	81	5.1	34 X2 40F	77 21 605	34.54F%1000031	.77.390563830033
2	Proposed Swen Polici SCMR.	W-2	w	83813	۰	0		0	۰				0	0	chead shell	1.00	905	166.	0		۰	30.6	30.5	300	300	81	5.1	34 32 929	77 21 054	34.540010000007	.77.2500000000000
3	Proposed Seen Point SCARS.	wa	w	83812	290	463	6	821	۰	2			2	0		1.00	905	694.	0		۰	20.6	30.5	38.0	910	81	5.1	34 32 660	77 21 050	14.540001000001	-77.250833810033
4	Proposed Serin Polici SCMA	W4	w	83813	٥	0		0	۰	0			0	0	chead shell	1.00	905	694.	0		0	20.6	30.5	38.0	910	81	5.1	34 32 601	77 21 050	34.540010000000	J77.28000338100035
	Proposed Seen Point SCAR.	W.S	w	83813	ø	0		a	٥	0			0	0	cheal shell	1.00	905	694.	0		۰	30.6	30.5	30.0	910	81	5.1	34 32 929	772100	34.540310000007	.77.2500763410038
	Proposed Serin Polici SCB/R.	Will	w	83813	390	289	41	663	٥	0			0	0		1.00	905	694.	0		0	20.6	30.5	38.0	870	81	5.1	34 32 425	77 21 644	34.54(70000000	.77.390733810033
7	Proposed Seen Point SCAN.	W.7	w	83812	4	4			٥	0		a	0	0	chead shell	1.00	905	104.	0		0	20.6	30.5	30.0	910	51	5.1	34 82 924	772100	34.54(73)000000	J77.250810050887
	Proposed Swen Point SCANA	wa	w	83913	10	20		38	٥	0			0	0	cheal shell	1.00	965	894.	0			20.6	30.5	36.0	800	81	5.1	34 X2 92N	77 21 052	34 Ser13300003	.37.3500000650007
-	Proposed Symp Point SCArts.	wa	w	82972	10	20		- 91	ò				0	ė	cheat shell	1.00	95	894.	0			20.6	20.5	30.0	300	51	5.1	34 32 916	77.21.048	Se Senecommon	.77.350000Q:00000
100	Proposed Symp Point SCAria	W/10	w	828/12	10	*	10	38		1		-	•	0	destabili	1.00	965	894.	0		-	20.6	20.5	300	300	61	5.1	34 32 939	77 21 058	34 Senga (2003)	.77.200000000007
11	Proposed Swee Point SCANA	Witt	_	83813	ø	0		0	0	0			ò	ó	deal shall	1.00	905	104.	0			20.6	30.5	37.0	100	81	5.1	34 32 899	77 21 052	34 September	.77.2500000000007
12	Proposed Swee Point SCAN	Witt	_	\rightarrow	0	0			à	0		•	ò	0	delde	1.00	95	104.	0	-		20.5	30.5	38.0	018	81	5.1	34 32 880	77 21 050	34 Secrement	.77 3500033130003
19	Proposed Symphonic SCANA	W/S	_	62012	ò	0			0	0			ò	0	desired	100	95	104.	0	-		205	20.5	300	800	81	5.1	34 32 657	77 21 667	34.547esMexer	.77.250000000000
-			-		-	_	_	_	_	_	_	_		-	Charl Street		****		_		_				-					1-2	
14	Proposed Swen Point SCAN	With	-	82812	101	882	172	1,748	1	*			4	0	\vdash	1.00	905	104.	0			20.6	30.5	30.0	100	81	5.1	34 32 850	77 21 058	34.547300000007	.77.31000.0110000
16	Proposed Swen Point SCARS.	W-15		83913	1,305	811	262	2,408	0	*		0	3	0	<u> </u>	1.00	965	1/4.	0		0	20.6	30.5	38.0	800	81	5.1	34 32 950	77 21 601	34,54681000031	-37.2005100000K7
186	Proposed Swen Point SCANA	W-10	-	83912	690	619	201	1,850	٥			۰	4	0	\vdash	1.00	905	694.	0		۰	20.6	30.5	304	300	81	5.1	34 38.000	77 21 625	34.550119860007	.27.250410050007
10	Proposed Serie Point SCARA	W.ID	_	83912	39		1		0	*		۰	- 3	0	_	1.00	905	104.	0		۰	20.6	30.1	37.0	100	=	5.1	34 38.029	77 21 619	34.55081003311	J77.20001001000007
18	Proposed Serin Polici SCARA	W-98	w	83912	2,300	1,000	23	3,287	2	ti		۰	29	0		1.00	95	164.	0		۰	20.6	30.5	300	300	81	5.1	34 33.049	77 21 584	34.550219860007	.77.250733850035
190	Proposed Serin Policitions	W:19	w	83912	3	2		- 5	2	16			12	0		1.00	905	1/4.	0		۰	30.6	30.5	30.0	810	81	5.1	34 33.040	77 21 559	34 METHODOS	.77.250010000007
20	Proposed Seen Polic SCARS.	W-20	w	83912	6	0		5	,			- 1	T	0		1.00	905	164.	0		۰	20.6	30.5	36.0	800	81	5.1	34 33.090	77 21 544	34.55110000000	J77.25000000000007
21	Proposed Fossum Bay SCHM.	W-21	w	2012	730	560	138	1,425	۰				0	0	moses	1.00	905	TM.	0			30.6	30.5	30.0	310	81	5.1	34 32 150	77 21 290	34.50500.0000000	J77.354003810038
22	Proposed Fossum Bay SCHM.	W-22	w	7/3/12	249	349	36	529	,	*			- 3	0		1.00	905	TM.	0		۰	20.6	30.5	35.0	0.18	81	5.1	34 82 112	77 21 305	34.50030000000	-77.25800M10008
28	Proposed Fossum Bay SCHA.	W-28	w	2/3/12	829	368	26	720	٥	0			0	0	moses	1.00	905	TM.	0		0	20.6	30.5	38.0	870	81	5.1	34 82 115	77 21 385	34.50ft290000000	J77.2580033530033
24	Proposed Fossum Bay SCHA.	W.M	w	3/3/12	886	405	96	1,022	0	0			0	0		1.00	905	TM.	0		0	20.6	30.5	30.0	910	81	5.1	34 82 129	77 21 386	34.505461000001	.77.350100000000
26	Proposed Fossum Bay SCHM.	W-26	w	7/3/12	812	188	98	807	٥	2			2	0		1.00	965	694.	0		0	20.6	30.5	38.0	100	61	5.1	34 82 115	77 21 372	34.50025000000	.77.358200000000
26	Proposed Fossum Bay SCHM.	W-26	w	2612	1,308	1/63	261	3,057	1	0		0	1	0		1.00	905	TM.	0		۰	20.6	30.5	38.0	800	81	5.1	34 82 225	77 21 285	94.507081000001	J77.254410000007
27	Proposed Fossure Bay SCHM.	W-27	w	2012	1,896	1,730	238	3,812	٥	2			2	0	more	1.00	905	TM.	0		0	20.6	30.5	300	800	61	5.1	34 82 229	77 21 200	34 507 181003381	J77.353483810038
26	Proposed Fossure Bay SCHM.	W-26	w	2012	304	820	128	1,800	0	0			0	0	more	1.00	905	TM.	0			20.6	30.5	36.0	500	81	5.1	34 83 307	27 21 185	34 S07110000007	.77.250003410035
29	Proposed Symp Point SCAria	W.29	w	2012	1,390	1994	72	3,200	ò	1			•	ó		1.00	95	TM.	0	-		20.5	20.5	304	300	81	5.1	34 32 090	77 21 604	de Sengcommon	.77.30r23330000
20	Proposed Fossum Bay SCHM.	W.00	_	31012	810	441	288	1,200	ò				0	0	-	1.00	865	694.	0			20.6	20.5	300	100	81		34 32 306	77 21 109	34 53841000007	.77.25283810035
21	Proposed Fossure Bay SCHM.	wan	_	31012	718	688	192	1,898	ò	0			ò	0		1.00	95	696.	0			20.6	30.5	300	100	81	5.1	34 33 390	77 21 158	34 S0030000007	JT 25203810000
22	Proposed Fossers Bay SCHM.	Wat	w	31012	906	677	89.	1,615	ò	6		-	ò	ó	-	1.00	95	TM.				20.5	20.5	300	300	51	5.1	34 32 307	77.21.148	3 4 500-et00000000	.77.25240000MET
20.	Proposed Symphonic SCAN.	W.BS	w	311/12	1212	1.90	234	289	0	6		-	ò	0	-	1.00	95	TM.	0			20.0	20.0	30.0	200	48	48	34 32 667	77.21.667	34 September	.77.250000000000
34	Proposed Services SCAN	Wat	w	311/12	950	1,007	192	2,115	0	10			19	0	\vdash	1.00	95	TM.	0			310	30	30.0	250	48	48	34 32 981	77 21 607	34.54000000000	.77.30/2100000F
_			-	31013	4.0	1,001	-42	4,119	_			_	19		\vdash				-	Street Sec	_										
20	Proposed Sween Point SCBAN.	F/1	-		9	-			0				9	0		1.00	905	96	*	Shoel Stees	05	21.6	31.5	363	363	43	43	34 38.029 34 38.025	77 21 600	34 MONTHWEST	.77.350500000000 .77.350400000000
**	Proposed Swen Point SCB/A	F-2	_	31012	9	0		0	9	'		۰	,	0	_	1.00	905	66	1	Shoet Greek	05	21.6	31.5	34.3	363	4.3			77 21 628	,-,,,,,,,,,,,,,,,,,,,,,,,,,,,,,,,,,,,,,	
307	Proposed Swen Point SCBA	F4	_	_	9	0		0	0	1		۰	1	0	—	1.00	965	66	4	Short Street	05	21.6	31.5	34.3	343	4.3		34 33.029	77 21 600	345042100003	.77.3905000.00000
*	Proposed Swen Point SCAN	F4	_	_	9	0		0		0			9	0	\vdash	1.00	905	66	4	Shoel Stees	05	21.6	31.5	343	343	4.3	-	34 33.001	77 21 629	34.5501100000007	.77.310033810033
20	Proposed Swen Point SCANA	F-8	p	31012	0	0		0	0	0		۰	0	0		1.00	905	66		Shoel these	05	21.6	31.5	343	363	4.3	43	34 35.054	77 21 628	34.5500000000000000000000000000000000000	.77.250400000EE
40	Proposed Serin Point SCARA	F4	p	31012	0	¢		0	0	1	1		2	0		1.00	905	w	4	Shoel these	05	21.6	31.5	343	343	4.3	43	34 33.050	77 21 028	34.5500f0000000	-77.21040001MEE7
41	Proposed Serie Point SCARA	FJ	p	3/10/12	0	0		0	0	0			0	0		1.00	905	98	2	Shoel these	05	21.6	31.5	343	343	4.3	43	34 35.000	77 21 8111	34.550000000000	-77.8101KM10035
40	Proposed Swen Point SCANA	F4	p	3/10/12	ø	¢		0	0	0			0	0		1.00	905	66	*	Shoel Stees	05	21.6	31.5	343	343	4.3	4.3	34 35.050	77 21 805	34.550010000000	J77.25000038100038
49	Proposed Seron Point SCARA	F-P	p	3/10/12	0	0		•	۰	0		•	0	*		1.00	8	8	*	Shad these	65	21.6	31.5	343	363	43	43	34 33.045	77 21 622	34.550710000000	-77.25000006MBK7
-64	Proposed Swen Point SCANA	F/10	p	3/10/12	0	0	0	0	0	0	0	0	0	2		1.00	905	W.		Shoel these	05	21.6	31.5	343	363	4.3	43	34 35.051	77 21 824	34.550210000000	.77.310400000000
46	Proposed Swen Point SCARA	F/11	p	3/10/12	ø	¢			٥	0			0	2		1.00	905	96	4	Shoel Stees	05	21.6	31.5	34.3	363	4.3	43	34 38.042	77 21 802	34.55670000000	.77.2100333130033
-46	Proposed Swen Point SCANA	F/10	p	31012	0	0		0	0	1			1	0		1.00	905	w		Shoel Stees	05	21.6	31.5	343	343	4.3	43	34 35.048	77 21 801	34.5507000000007	-77.200010000007
40	Proposed Swen Point SCARA	F/18	p	31012	ø	¢		0	٥	¢		0	0	0		1.00	905	98	*	Shoel Stees	05	21.6	31.5	343	343	4.3	43	34 38.050	77 21 602	34.550210000000	.77.390033450033
-46	Proposed Swen Point SCARA.	F/H	p	311012	0	0		0	0	0		0	0	0		1.00	905	166	4	Shoel Stees	05	21.6	31.5	343	363	4.3	43	34 38.055	77 21 815	34.550010000000	.77.890250000000
- 49	Proposed Swen Point SCANA	6/8	p	31010	ø	0		0	0	0		0	o o	0		1.00	905	98	4	Shoel Steed	05	21.6	31.5	363	363	4.3	43	34 35.052	77 21 81B	3 4 SSCOR SAMMOR?	J77.2507100050007