Shellfish Lease Investigation Report								
Investigation Date	8/5/2021							
Applicants name	Chadwick's Seafood, LLC - James T. Chadwick							
Lease Number	21-037BL/21-038WC							
County	Carteret							
Waterbody/location	South Leopard Creek							
Proposed Lease Size (acres)	1.72							
Lease Type	Bottom/Water Column							
Investigation Team	S. Tripp/A. Wells							
Gear Used	766 - Patent Tong							
Sediment Type	8 - sand (sand in hard and firm strata)							
Bottom Composition	O - no grass							
Depth (m)	0.75							
Tidal Stage	High							
Water Temperature (°C)	24.1							
Salinity (ppt)	15							
Dissolved Oxygen (mg/L)	5.31							
Comments on SAV in or around Proposed Lease location Other Species Collected In PNA? In Polluted Area? In Mechanical Clam Harvest	No - Special Secondary Nursery Area No: Conditionally Approved - Open							
Area?	No							
In Mechanical Methods								
Prohibited Area	Yes							
Other Comments								

Application	Coordinates	Modified Coordinates		Actual Coordinates		
34.76024100	-76.57824300	34.76090056	-76.57865457	34.76090056	-76.57865457	
34.76092000	-76.57867300	34.76088874	-76.57806783	34.76088874	-76.57806783	
34.75970400	-76.57815800	34.75970400	-76.57815800	34.75983507	-76.57812324	
34.75973000	-76.57887600	34.75973000	-76.57887600	34.75974107	-76.57878374	

Coordinate Changes 2 of 11

Proposed Shellfish Lease Biological Investigation Sampling Data

Applicant: Chadwick's Seafood, LLC - Proposed Lease #: 21-037BL/21-038WC Date: 8/5/2021

James T. Chadwick

Lease size: 1.72 acres # of Samples: 42

Lease size:	1.72	acres		# of Samples:		•			
Sample #	Presence of SAV Density class	# of Oysters (Eastern Oyster)	# of Clams (Quahogs)	# of Scallops	Date collected	Comments	Bottom Comp.	Sediment Type	
1	0	0	2	0	8/5/2021	NA	O - no grass	8 - sand (sand in hard and firm strata)	
2	0	0	0	0	8/5/2021	NA	O - no grass	8 - sand (sand in hard and firm strata)	
3	0	0	0	0	8/5/2021	NA	O - no grass	8 - sand (sand in hard and firm strata)	
4	0	0	0	0	8/5/2021	NA	O - no grass	8 - sand (sand in hard and firm strata)	
5	0	0	0	0	8/5/2021	NA	O - no grass	8 - sand (sand in hard and firm strata)	
6	0	0	0	0	8/5/2021	NA	O - no grass	8 - sand (sand in hard and firm strata)	
7	0	0	0	0	8/5/2021	NA	O - no grass	8 - sand (sand in hard and firm strata)	
8	0	0	1	0	8/5/2021	NA	O - no grass	8 - sand (sand in hard and firm strata)	
9	0	0	0	0	8/5/2021	NA	O - no grass	8 - sand (sand in hard and firm strata)	
10	0	0	0	0	8/5/2021	NA	O - no grass	8 - sand (sand in hard and firm strata)	
11	0	0	0	0	8/5/2021	NA	O - no grass	8 - sand (sand in hard and firm strata)	
12	0	0	0	0	8/5/2021	NA	O - no grass	8 - sand (sand in hard and firm strata)	
13	0	0	0	0	8/5/2021	NA	O - no grass	8 - sand (sand in hard and firm strata)	
14	0	0	0	0	8/5/2021	NA	O - no grass	8 - sand (sand in hard and firm strata)	
15	0	0	0	0	8/5/2021	NA	O - no grass	8 - sand (sand in hard and firm strata)	
16	0	0	0	0	8/5/2021	NA	O - no grass	8 - sand (sand in hard and firm strata)	
17	0	0	1	0	8/5/2021	NA	O - no grass	8 - sand (sand in hard and firm strata)	
18	0	0	0	0	8/5/2021	NA	O - no grass	8 - sand (sand in hard and firm strata)	
19	0	0	0	0	8/5/2021	NA	O - no grass	8 - sand (sand in hard and firm strata)	
20	0	0	0	0	8/5/2021	NA	O - no grass	8 - sand (sand in hard and firm strata)	
21	0	0	0	0	8/5/2021	NA NA	O - no grass	8 - sand (sand in hard and firm strata)	
22	0	0	0	0	8/5/2021	NA NA	O - no grass	8 - sand (sand in hard and firm strata)	
23	0	0	0	0	8/5/2021	NA NA	O - no grass	8 - sand (sand in hard and firm strata)	
24	0	0	0	0	8/5/2021	NA	O - no grass	8 - sand (sand in hard and firm strata)	
25	0	0	0	0	8/5/2021	NA NA	O - no grass	8 - sand (sand in hard and firm strata)	
26	0	0	1	0	8/5/2021	NA NA	O - no grass	8 - sand (sand in hard and firm strata)	
27	0	0	0	0	8/5/2021	NA NA	O - no grass	8 - sand (sand in hard and firm strata)	
28	0	0	1	0	8/5/2021	NA NA	O - no grass	8 - sand (sand in hard and firm strata)	
29	0	0	0	0	8/5/2021	NA NA	O - no grass	8 - sand (sand in hard and firm strata)	
30	0	0	1	0	8/5/2021		O - no grass	8 - sand (sand in hard and firm strata)	
31	0	0	0	0	8/5/2021	NA NA	O - no grass	8 - sand (sand in hard and firm strata)	
32	0	0	0	0	8/5/2021		O - no grass	8 - sand (sand in hard and firm strata)	
33					8/5/2021			8 - sand (sand in hard and firm strata)	
34	0	0	0	0	8/5/2021		O - no grass O - no grass		
	0	0	0	0				8 - sand (sand in hard and firm strata)	
35	0	0	0	0	8/5/2021 9/5/2021		O - no grass	8 - sand (sand in hard and firm strata)	
36	0	0	0	0	8/5/2021 8/5/2021	NA NA	O - no grass	8 - sand (sand in hard and firm strata)	
37	0	0	0	0	8/5/2021 8/5/2021	NA NA	O - no grass	8 - sand (sand in hard and firm strata)	
38	0	0	0	0	8/5/2021	NA NA	O - no grass	8 - sand (sand in hard and firm strata)	
39	0	0	0	0	8/5/2021		O - no grass	8 - sand (sand in hard and firm strata)	
40	0	0	0	0	8/5/2021	NA NA	O - no grass	8 - sand (sand in hard and firm strata)	
41	0	0	0	0	8/5/2021		O - no grass	8 - sand (sand in hard and firm strata)	
42	0	0	0	0	8/5/2021	NA	O - no grass	8 - sand (sand in hard and firm strata)	
		Overtone :=	Oleman						
	SAV	Oysters (Eastern Oyster)	Clams (Quahogs)	Scallops					
	0	Oysiei)	(waanoys)		0% OF SAMPLES CONTAINED SAV				
TOTAL C	TOTAL OF EACH SPECIES 0 7 0								
	AL BUSHELS PER SPECIES 0 0.0175 0 1.68625 TOTAL BUSHELS OF SHELLFISH PER ACRE						LEICH DED ACDE		
PIAL BUSH	ILLO FEN OPEUIES	U	0.01/5	U	1.00025 IUTAL BUSINELS OF SHELLFISH PEK ACKE				

Date: 8/18/2021




Lease Investigation Map 4 of 11




Lease Investigation Map 5 of 11

Date: 8/18/2021



Lease Investigation Map 6 of 11

Date: 8/18/2021

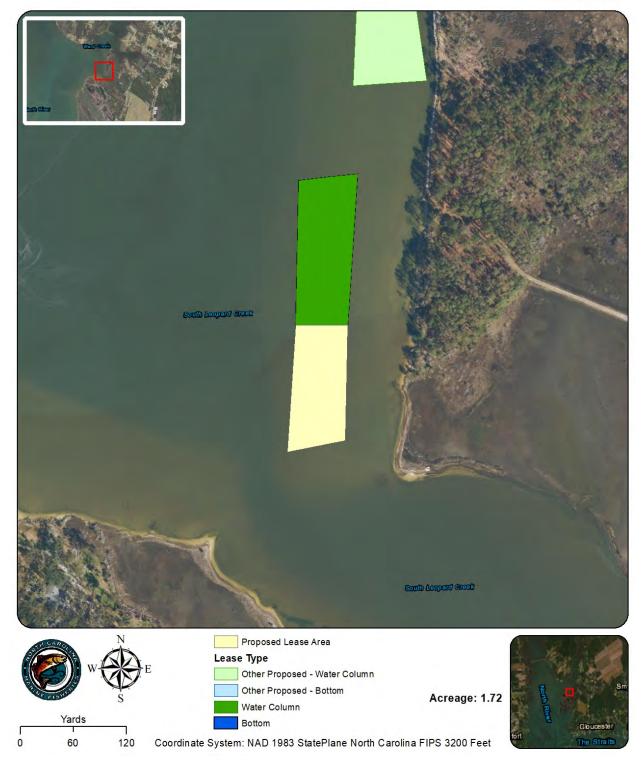


Lease Investigation Map 7 of 11

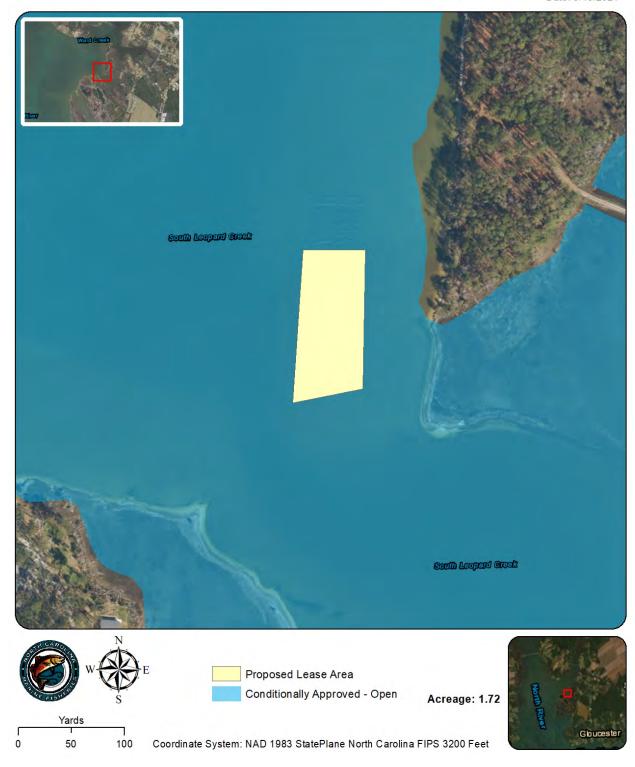
Date: 8/18/2021



Lease Investigation Map 8 of 11



Lease Investigation Map 9 of 11



Lease Investigation Map 10 of 11









Lease Investigation Photos 11 of 11