NORTH CAROLINA DIVISION OF MARINE FISHERIES Trip Ticket Program



Trip Ticket User Manual

i

A Guide to Completing Trip Tickets in Accordance with the North Carolina Trip Ticket Program

North Carolina Department of Environmental Quality
Division of Marine Fisheries
PO Box 769
Morehead City, NC 28557
Phone 800.682.2632 • 252.726.7021
Fax 252.726.3903

Revision Date: September 2017

Table of Contents

The Trip Ticket Program	•
Legal Requirements	2
Purchasing Fish	3
Recording Catch	3
Voided Tickets	3
Reporting to DMF	4
Completing the Submittal/Transaction Form	4
"0" Submittals	5
Seasonally Closed	5
Requesting Supplies	5
Example of a Submittal/Transaction Form	6
Types of Trip Tickets Available	7
Examples of Trip Tickets	8
Types of Fishing License Numbers Used On Trip Tickets	15
Steps for Completing Tickets	19
Maps of Waterbody Areas	31
Commonly Asked Trip Ticket Questions	37
Electronic Filing of Trip Tickets	40
Who to Contact for Trip Ticket Program Assistance	42

THE TRIP TICKET PROGRAM

The North Carolina Trip Ticket Program is one of the leading fisheries data collection programs in the country.

Seafood dealers began reporting commercial fisheries landings using trip tickets in January 1994. Prior to 1994, commercial fisheries statistics were collected on a voluntary basis. With the growing need for more accurate, detailed, and timely harvest statistics, a bill was drafted by the Joint Legislative Commission on Seafood and Aquaculture and passed by the state General Assembly which mandated trip level reporting of seafood landings by all licensed seafood dealers.

Since then, the Trip Ticket Program has enhanced the quality and quantity of commercial fisheries statistics collected by the Division of Marine Fisheries (DMF). Data collected through the Trip Ticket Program is used by various sectors of the public, including fishermen, dealers, citizens' groups, the media, educators and researchers.

Fisheries biologists and managers routinely use trip ticket data for stock assessments and fisheries management plans. Trip ticket data also plays a vital role during disaster relief efforts in assisting fishermen and dealers to qualify for federal aid.

Trip Ticket data are not considered public record (G.S. 113-170.3). The DMF may compile statistical information in summary form, which does not disclose the identity of any licensee or the source of the information. The DMF can use the data for program administration, enforcement, and determining conservation policies. Summarized trip ticket data can be viewed on the DMF website at http://portal.ncdenr.org/web/mf/statistics/comstat.

Trip Ticket Staff welcome you as a participant in the Trip Ticket Program. Please read through the manual to find out more about the program and to help answer any questions you may have.

OUR GOAL

The Division of Marine Fisheries' goal is to make reporting as simple as possible. The data gathered from trip tickets help fisheries managers and the commercial fishing industry ensure that North Carolina's marine resources remain well managed and abundant. Your support and assistance is critical to the success of the program. We welcome you to the program and for any suggestions for improvements you may have. Contact your Commercial Port Agent for your area if you have any questions. A list of port agent contact information is located at the end of this manual.

LEGAL REQUIREMENTS

The legal requirements of the Trip Ticket Program are as follows:

PURCHASING FISH: The term "fish" includes finfish, crabs, shrimp, and shellfish (including bait). Fish dealers can only purchase fish from fishermen who present a current and valid license to sell the type of fish being offered at the time of each transaction. The vessel that was used to take the fish being offered must have a current and valid Commercial Fishing Vessel Registration. All commercial fishing licenses expire June 30th of each year. [G.S. 113-169.3 (i), (1) and (2)]

RECORDING CATCH: The dealer is required to complete a trip ticket for each transaction at the time and place of landing (one trip ticket per trip). A transaction is the transfer of seafood at the time of landing between the fisherman and dealer. A Landing is defined when seafood reach a licensed seafood dealer. If the dealer and fisherman are the same individual, then landing is defined when the seafood reach the shore or structure connected to shore. Every dealer is required to accurately and legibly complete all mandatory items on the trip ticket for each transaction. The person who records the transaction shall provide a completed copy of the transaction form (trip ticket) to DMF and to the other party of the transaction. If the fisherman and the dealer are the same individual, the trip ticket must be completed at the point of landing. [G.S. 113-168.2 (i)]

REPORTING: Every dealer is required to submit their completed DMF copies of trip tickets and a submittal/transaction form to the DMF Morehead City Office by the 10th of the following month. If a partial shipment was mailed for part of the month, a final shipment to complete the month is still required by the 10th of the following month. A submittal/transaction form is required from every dealer each month, even if no landings occurred for that month. Dealers who are "seasonally closed" for specified months of the license year may submit one (1) submittal/transaction form in advance. The dealer must retain his/her copies of the trip tickets for a period of not less than three (3) years. [MFC Rule 3I.0114 (a), (1) (2) and (3)]

FISHERMAN REQUIREMENTS: The fisherman (seller) must provide the dealer at the time of the transaction a current and valid license to sell the type of fish being offered, and if a vessel is used, a valid Commercial Fishing Vessel Registration number. The fisherman must also provide complete and accurate information on harvest method, area of catch and other information required by DMF. A fisherman can only sell to licensed seafood dealers. [MFC Rule 3I.0114 (b)]

Laws and Rules governing the requirements of the Trip Ticket Program are printed in the *North Carolina Fisheries Rules for Coastal Waters* and include:

G.S. 113-169.3 Licenses for fish dealers.
G.S. 113-168.2 (i) Record-keeping Requirements.
G.S. 113-170.3 Record-keeping Requirements.
MFC Rule 3I. 0101 Definitions.
MFC Rule 3I. 0114 Recordkeeping Requirements.
G.S. 113-136 Enforcement Authority of Inspectors.

PURCHASING FISH

Fishermen must provide the dealer with a current and valid license to sell the type of fish being offered, and a valid Commercial Fishing Vessel Registration of the vessel (Pnumber) used to catch the fish being offered. If no vessel was used in harvesting, the "CHECK IF NO VESSEL USED" box must be checked ☑.

The dealer must also obtain information from the fishermen on the gear used, where the fish were caught (what waterbody), the number of crew on board, dates of the trip, pounds/units, and any other mandatory information on the trip ticket. Fishermen are required to supply this information.

Commercial licenses expire on June 30th of each year. Types of licenses that fishermen can use to sell seafood are listed on pages 16- 19 of this manual.

RECORDING CATCH

Dealers are supplied with paper trip tickets or electronic trip ticket software by DMF at no cost. **Complete one trip ticket per fishing trip**¹. Landings from multiple trips are NOT to be combined on one trip ticket. See "Steps for Completing Trip Tickets" on pages 20 - 31 for information on how to complete a trip ticket.

In the event a fisherman is also a licensed NC Fish Dealer, all transactions (trip tickets) shall be recorded at the point of landing. If the "fisherman/dealer" sells a catch to another fish dealer, a trip ticket should already have been completed and the "second" dealer is only required to show a receipt or bill of purchase to verify the purchase of said fish. The "second" dealer does not complete a trip ticket.

Please review your trip tickets before mailing them for any missing information such as a gear or waterbody not circled, missing or inaccurate license numbers, or missing dates. Please ensure that all information on each trip ticket is complete. Use a ball point pen (no pencils or felt tip pens) and press firmly when writing to ensure the information being recorded goes through all four copies of the trip ticket.

Voided Tickets:

Do not throw tickets away that are soiled or have errors. Please write "VOID" across them and submit them with other completed tickets. The DMF tracks and monitors ticket use.

¹ A **trip** is defined as the time period beginning when a vessel or fisherman leaves port to conduct fishing activities and ends when that vessel or fisherman returns to land the catch. The duration of a trip can vary from a few hours, as in hand clamming, to several days, as in ocean flounder trawling. An assessment of the number of trips gives an indication of the amount of effort conducted by commercial fishermen within that fishery.

REPORTING TO DMF

For Seafood Dealers using paper trip ticket forms, the DMF copies (pink and yellow sheets) of completed trip tickets, and a completed green submittal/transaction form for any given month must be received by DMF **on or before the 10**th **of the following month**. For example, tickets recorded from January 1st to January 31st are due at DMF by February 10th, and so on, monthly. Please make sure your trip tickets reach the Morehead City office by this due date. Trip ticket data submitted electronically must also be received by DMF on or before the 10th of the following month. Dealers failing to report by the 10th of the following month will be turned over to Marine Patrol for violation of reporting requirements (see Legal Requirements on page 2).

The DMF supplies postage-paid envelopes to mail in your trip tickets. There are three sizes of envelopes available – regular business-sized envelopes, for mailing submittal forms (have no trip tickets to send) or a few trip tickets, and small and large white Tyvek envelopes, for larger volumes of trip tickets.

THE SUBMITTAL / TRANSACTION FORM (the "Green Form")

From this point forward the Submittal/Transaction Form will be referred to as the "submittal form". An example of this form can be found on page 6.

A submittal form must be completed and sent with EACH SHIPMENT of trip tickets.

Steps for completing a submittal form are as follows:

- 1. **AFFIX A PRE-PRINTED LABEL** in the block at the top of the form where *Dealer #, Dealer name*, and *County* is specified. The Trip Ticket Program will send you address labels to use on submittal forms.
- 2. Complete the **MONTH AND YEAR** of trip tickets being sent.

If you are sending in tickets from more than one month, PLEASE COMPLETE A SEPARATE FORM FOR EACH MONTH BEING SUBMITTED. DO NOT COMBINE MULTIPLE MONTHS ON ONE SUBMITTAL FORM.

3. **IS THIS A COMPLETE MONTH?** (Are you sending only a partial month's worth of tickets or a complete month?) Check the appropriate box.

If you check "NO", a final shipment to complete the month is still required on or before the 10th of the following month.

4. Fill in the **NUMBER OF TRIP TICKETS ENCLOSED**, including the **NUMBER OF VOIDS** included, if applicable.

- 5. If **NO TICKETS ARE BEING SUBMITTED**, please indicate why (no transactions/did not purchase seafood from fishermen that month, vessel broken down, weather/environmental conditions, etc.).
 - a. "0" Submittals: If no trip tickets are completed in a given month (no transactions took place), a submittal form indicating "0" trip tickets must still be reported to the DMF on or before the 10th of the following month.
- 6. Indicate **SEASONALLY CLOSED MONTHS** by circling the months you will be closed, if applicable.
 - a. Dealers who know ahead of time they are not going to be purchasing seafood from fishermen during certain months of the year, can alert the DMF to that fact by circling the intended months in the "Seasonally Closed" portion of the submittal form. During the months a dealer indicates as closed, no reporting to DMF is necessary.
 - b. If a dealer purchases seafood during his/her seasonally closed month(s), trip tickets must be completed on whatever is bought and mailed in by the due date. Reporting automatically cancels the "seasonally closed" status and the dealer must return to monthly reporting until seasonally closed months are indicated on the submittal form again.
 - c. If you do not indicate you are seasonally closed on a prior submittal form, a submittal form is required every month by the due date regardless of whether any transactions took place.
- 7. Fill in the **NAME AND SIGNATURE** of the person filling out the submittal and the **DATE**.
- 8. Mail the submittal form in the same envelope with the pink and yellow copies of the trip tickets in time to be received by DMF on or before the 10th of the following month.

SUPPLIES

Additional supplies (trip tickets, submittal forms, envelopes, labels, etc.) may be ordered on the bottom of the submittal form. Please indicate the amount and type of tickets, or other supplies needed, for example: 2 books of Type 1 Finfish.

Trip tickets and supplies can also be ordered by phone by calling (800) 682-2632, or contacting the Commercial Port Agent for your area. A list of port agent contact information is located at the end of this manual.

Т	TF	-1°	1-1	6
0	9/0)5/	17	

Other Comments:

TRIP TICKET SUBMITTAL / TRANSACTION FORM

TRIP TICKETS AND SUBMITTAL FORM ARE DUE IN THE TRIP

MF-Environmental Quality **USE ONLY**

		TICKET (OFFICE	BY TH	∃E 10 [™]	OF TH	FOLL	OWING	MONTI	H. '	DATE RE	CEIVED:
		USE PRE-PR				ABEL:						
		DEALER	#-								BATCH D	ATE:
		DEALER N										
		COUNTY:	NAIVIE.									
		COUNTT.										
	PLEASE CC	MPLETE THE I	FOLLOWIN	NG:							PORT AG	BENT
	1. MON	TH/YEAR S	SUBMIT	TED: _						1	Initials: _	
		ease use <u>ON</u> o not record i								I	Date:	
	2. IS TH	IIS A COMF	PLETE I	MONT	H? CHI	ECK ON	IE: YES	S	-	NO _		
	IF	NO, IS TH	IS THE	MONT	H'S FIN	NAL SH	PMEN ⁻	T? YES	S	NO _		
	3. NUM	BER OF TR	RIP TICK	KETS E	ENCLO	SED, IN	CLUDII	NG VOI	DED* TI	CKETS	3	
	*NUM	BER OF VO	DIDS IN	CLUDE	D IN TO	OTAL A	BOVE F	Please d	o not st	aple tid	ckets to	aether.
												<u>-,</u> -
	4. IF NO	TICKETS	SUBMI [*]	TTED,	WHY?							
	SEASONAL	LY CLOSED	MONTHS	S Indic	cate mont	ths "seaso	nally clo	sed" by ci	rcling app	ropriate	month(s)	:
	JU	JL AUG	SEPT	OCT	NOV	DEC	JAN	FEB	MAR	APR	MAY	JUN
		ense remains a m in. Your clos										e complete tickets s closed again.
	FORM C	OMPLETE	DBY (P	RINT N	NAME):							
	SIGNATU	JRE:							DATE:			
		the above info										
REQUE	ST FOR SUPP	LIES Indica	ate the nu	ımber of	ticket bo	oks, enve	lopes, et	c. needed	d:			
TYPE 1	FINFISH		7	TYPE 7 S	SHELLFIS	SH		ا	BUSINESS	REPLY	ENVELC	PES
TYPE 3	CRAB (MULTI-	GEARS)		TYPE 10	CRAB PO	OT (MULT	I-TRIP) _		LG TRIP T	ICKET E	NVELOP	ES
TYPE 6	RIVER			175 11	CRAD P	JI (LDS. V	JINLT)	;	SUBMITT <i>A</i>	AL FORM	INVELOP I W/LABE	ELS
FISHIN	G EVENTS (OF								activity this per if more s			: weather

6

TYPES OF TRIP TICKETS AVAILABLE

The trip tickets are 4-part forms with copies for the fisherman (white copy), the dealer (blue copy), and 2 DMF copies (pink and yellow copies). There are (seven (7) trip ticket types. They have all been pre-coded with the primary species caught in key North Carolina fisheries (see below).

TRIP TICKET TYPE PRINCIPAL FISHERIES COVERED

Long haul, swipe net, beach seine, sound and **FINFISH** (Type 1)

ocean gill net, pound net, rod-n-reel, and shark longline

CRAB MULTI-GEAR (Type 3) Crab pot, peeler pot, crab trawl, crab dredge,

peeler and soft crab fisheries. This ticket can

record hard crabs in the bushels and soft

crabs by dozens.

RIVER (Type 5) River gill net, pound net, eel pot, and river fish

pot - most Albemarle Sound fisheries

SHRIMP (Type 6) Sound and ocean shrimp trawl

SHELLFISH (Type 7) Clam, oyster, and sound and ocean scallop

fisheries

CRAB POT

MULTI-TRIP (Type 10) **Crab pot fishery (multiple trips per ticket)**

CRAB POT (Type 11) Crab pot fishery (smaller, single trip forms)

Examples of each trip ticket type begin on page 8 and continue through page 14.

NOTE: Due to formatting differences, versions of trip tickets in this manual are not identical to the actual tickets used, but are for example purposes only.

FISHERN NAME:	FISHERMAN NAME: FISHERMAN LICENSE #				FISH DEAL	.ER#]	NORTH CAF		l - 'RIP TICK	ET (FI	NFISH)	
						CK BOX							TRAN	SACTIO	N #	
TRIP ST	ART .				+	R # P					IND	CODE	POUNDS	DSP	UNIT PRICE	TOTAL PRICE
UNLOAD	MO I	DAY		VR.	NO.					Gars/Skippers	U	6100				
DATE:	мо І	DAY]	YR	CRE					Gray Trout	Pan	5252				
CIRCI	LE ALL GEARS	USEL	0								Med.	5253				
020	Beach Seine	345	Fis	h Pot				610	Rod-n-Reel		Lg.					
030	Haul Seine	426	Sm	Msh Se	t Gill N	et (<5 in	1.)	660	Trolling	Hogfish/Pigfis	h	4500				
025	Swipe Net	427	Lg	Msh Set	Gill Ne	et (>=5 in	n.)	735	Cast Net	Jumping Mulle	et	4350				
275	Pound Net	470	_	ift Gill N		-	+	760	Gigs	Mullet	Red Roe	4357				
			_				+	700	Gigs	-	White Roe	4358				
340	Eel Pot	475	Ru	inaround	d Net		\perp			Little Tunny W	hole (False Alb.) 7300				
CIRCI	LE ONE WATER	BOD	Y WHE	ERE MC	ost o	F CAT	сн и	/AS M	IADE	Pompano	Small	4652				
01	Albemarle Sou	und	10	Currit	uck S	ound	33	Pa	amlico River		Lg.	4654				
02	Alligator River		11		wood I		34		mlico Sound	Puffers Whole	(Sea Chickens)	6850				
03	Bay River	\dashv	12		nboro		45	_	oanoke Sound	Puppy/ Red D	rum/ Redfish	2150				
05 06	Bogue Sound Cape Fear Riv	/er	29 30	New	e River	er	38	-	ump Sound	Sea Mullet / K	ingfish / Whiting	4000				
08	Core Sound	/61	31		ort Ri	ver	41	-	psail Sound	Roe Shad (An	n. Shad)	5356				
09	Croatan Soun	d	43	North	River	/	42		hite Oak River	Buck Shad (A	m. Shad)	5359				
53				_	Sound 54	A			5 3	Jacks (Hickory	y Shad)	3800				
	Inland Waterw Ocean 0-3 mil	-	Siulisw	/ICK	\rightarrow	Ocean		_	- Onslow	Sheepshead		6000				
20	(North of Cape				21				atteras)	Spadefish		6650				
22	Ocean greater (North of Cape			s	23				an 3 miles atteras)	Spanish Mack	erel Small	6702				
											Med.	6703				
	KIND		CODE	POL	JNDS	DSP	,	UNIT			Lg.	6704				
Black	Drum	\dashv	2100	+		1	+			Speckled Trou	it Pan	5302				
Bluefis		\dashv	1352	+-		1	+			1	Med.	5303				
	Med.		1353	+		1	+		_	1	Lg.	5304				
	Lg.	_	1354	+-		+	+		_	Spot		6750				
<u> </u>	Mixed	\dashv	1350	+-		+	+			Starbutters		3700				
Butter			1550	+		+	+			Striped Bass		6800				
	n Mixed	_	1700	+-		+	+			White Perch		7650				
Croak			1952	+-		+-	+		-	Menhaden Ba	it (lbs)	4200				
Olouk	Med.	\dashv	1953	+		+	+			Mixed Bait		7900				
	Lg.	-	1954	+-		+	+		-	Ladyfish		7000				
Dogfis	h-Smooth Carca		5940	+-		+	+			1						
_	h-Smooth Fins	55	5920	-		+	+									
_	h-Spiny Whole		5950	-		+	+			-						
_	American	-	2200	-		+	+									
Flound			2300	-		+	+			1						
riound	Med.	-	2303	-		+	+			1						
	Lg.	\dashv	2304	+		+	+		_	1						
	Ly.	\dashv	2304	-		+	+			1						

7250

TripleTail / Strawberry Bass

North Carolina Division of Marine Fisheries, PO Box 769, Morehead City, NC 28557-0769

Dealer/Fisherman Use

FISHER NAME:	MAN			П	FISH DEALE	0.4					IODTU O	ABO/	3 - INA TRIP 1	IOKE	T (CDAR)		
FISHER				\dashv	CHEC	K BOX	(IF NO	\top		,	WOKIN C	ARUL	TRANSACTI		(CRAB)		
LICENS				\dashv			$ED \rightarrow \rightarrow$			KINI	,	CODE	POUNDS	DSP	UNIT	TOTAL	
TRIP ST DATE		DAY I	YR	\Box	CFVR	# P							POUNDS	Dor	PRICE	PRICE	
UNLOA! DATE		DAY I	YR		NO. OF	F /:				Hard Crabs Str	200 000 000000	8000					
CIRC	LE ALL GEARS US		·m								Culls (LB)	8006					
330	Crab Pot →	No. Of	Pots F	Fished	→						No. 1 (LB)	8001					
334	Peeler Pot →	No. Of	Pots F	Fished	1 →						No. 2 (LB)	8002					
205	Crab Trawl		340	Eel F	⊃ot		805	Crab	Dredge		No. 3 (LB)	8003					
206	Peeler Trawl		426	Sma	II Mes	sh Se	t Gill Ne	t (< 5	in.)		No. 4 (LB)	8004					
215	Shrimp Trawl		427	Larg	e Mes	sh Se	t Gill Ne	t (>= :	5 in.)	J	umbos (LB)	8005					
275	Pound Net	3	475	Runa	aroun	d Gill	Net			Hard Crabs Str	aight (Doz)	8030					
										Hard Crabs Str	aight (BU)	8010					
CIRC	LE ONE WATERB	ODY W	HERE	MOS	T OF	CAT	CH WA	S MAL	DE		No. 1 (BU)	8011					
01	Albemarle Sound			$\overline{}$	30		River				No. 2 (BU)	8012					
02	Alligator River			3	31	New	port Riv	er			No. 3 (BU)	8013					
03	Bay River			4	13	Nort	h River/	Back S	Sound	Peeler Crabs	Number	8060					
05	Bogue Sound			3	33	Pam	nlico Rive	er			Dozens	8070					
06	Cape Fear River			-	34		nlico Sou			Soft Crabs	Number	8110					
07	Chowan River			-	35		quotank				Is Number	8112					
	08 Core Sound 09 Croatan Sound			-	36		quimans				es Number	8113					
	Currituck Sound			-	52 37	_	go River noke Riv					700.00000					
53	Inland Waterway	- Bruns	swick	_	15		noke So				os Number	8114					
54	Inland Waterway			-	38		lotte Riv			Slabs/Whal	es Number	8115					
11	Lockwood Folly			_	39		np Soun			Dead Soft Crat	s Number	8130					
12	Masonboro Sour	nd		4	11		sail Sour			Soft Crabs	Dozens	8120					
29	Neuse River			1	12	Whit	te Oak R	liver		Hot	els Dozens	8122					
\equiv		I			T		UNI	r I	TOTAL	Prim	es Dozens	8123					
	KIND	CODE	POL	UNDS	D	SP	PRIC		PRICE	Jumb	os Dozens	8124					
Black [Drum	2100			\perp					Slabs/Wha	es Dozens	8125					
Catfish	Mixed	1700			\perp					Crab, Horsesh	oe (No.)	8210					
Flound	er Med.	2303															
	Lg.	2304															
	Jumbo	2305								DEDUCTED B	AIT						
Jumpin	g Mullet	4350															
Puppy/	Red Drum Redfish	2150															
Sheep:	shead	6000															
Speckl	ed Trout	5300															
Spot		6750															
White F	Perch	7650															
Yellow	Perch	7800															
Conch: Weight	Mhelks Shell	9160															
Stone (Claws	Crabs Pounds	8150															
Americ	an Eels	2200															
Striped	Bass	6800															
Sheeps	Striped Bass 6800 Sheepshead 6000									Dealer/Fisherman Use							

North Carolina Division of Marine Fisheries, PO Box 769, Morehead City, NC 28557-0769

5 -NORTH CAROLINA TRIP TICKET (RIVER)

FISHERMAN NAME:						FISH DEALER #
ISHERMAN ICENSE#						CHECK BOX IF NO VESSEL USED → →
TRIP START DATE	мо	1	DAY	1	VR.	CFVR# P
UNLOADING DATE	мо	ï	DAY	T	YR	NO. OF CREW:

C	IRCLE ALL GEARS USED	CIRCL	E ONE WATERBODY WHERE MOST OF CATCH WAS MADE
275	Pound Net	01	Albemarle Sound
310	Fyke/Hoop Net	02	Alligator River
340	Eel Pot	03	Bay River
345	Fish Pot	07	Chowan River
426	Gill Net Set, < 5 in. mesh	10	Currituck Sound
427	Gill Net Set, >= 5 in. mesh	53	Inland Waterway - Brunswick
475	Gill Net Runaround	54	Inland Waterway - Onslow
470	Gill Net Drift	29	Neuse River
680	Trotline	33	Pamlico River
610	Rod-n-Reel	34	Pamlico Sound
		36	Perquimans River
		52	Pungo River
		37	Roanoke River

KIND	CODE	POUNDS	DSP	UNIT PRICE	TOTAL PRICE
Black Drum	2100				
Bluefish	1350				
Carp	1650				
Catfish Mixed	1700				
White, Channel	1800				
Red, Bullhead	1750				
Eels, American	2200				
Flounder Small	2302				
Med.	2303				
Lg.	2304				
Jumbo	2305				
Mixed, Cut	2300				
Croaker Mixed	1950				
Small	1952		П		
Med.	1953		П		
Gars (Freshwater)	2500		П		
Gizzard Shad	2550		П		

1			TRANSACTION #	, ,,,	AL 7 (7072)	
1	KIND	CODE	POUNDS	DSP	UNIT PRICE	TOTAL PRICE
1	Gray Trout Mixed	5250				
	River Herring Whole (LB)	1000				
Ā	Jacks (Hickory Shad)	3800				
	Roe Jack	3806				
1	Buck Jack	3809				
l	Mixed Fish	7850				
ļ	Jumping Mullet	4350				
$\frac{1}{1}$	Mullet Red Roe	4357				
ł	White Roe	4358				
1	Puppy/Red Drum	2150				
ł	Roe Shad (American Shad)	5356				
l	Buck Shad (American Shad)	5359				
]	Sheepshead	6000				
]	Snapping Turtle	9500				
ļ	Speckled Trout	5300				
	Spot	6750				
1	Striped Bass (Rock) Mixed	6800				
	Med.	6803				
	Lg.	6804				
1	White Perch Small	7652				
1	Med.	7653				
ł	Lg.	7654				
ł	Yellow Perch	7800				
$\frac{1}{2}$	Menhaden Bait (LB)	4200				
ł	Mixed Bait	7900				
ł						
ł						
ł						
1						
1						
1						
1						
1						
	Dealer/Fishermar	ı Use				

FISHERMAN COPY

North Carolina Division of Marine Fisheries, PO Box 769, Morehead City, NC 28557-0769

FISHER NAME:	MAN	FISH DEAL	ER #]			A 107 C 7 2 6	H CAROLINA TI	6- TRIP TICKET (SHRIMP)					
FISHER LICENS			X BOX IF NO EL USED → →	l		CLE SH			TRANSACT	пон#				
TRIP ST	and the second second	CD/I	R# P	SIZE	BROWN Summer	PINK Spotted	WHITE Greentails	CIRCLE HEADS ON OR OFF BELOW	POUNDS	DSP	UNIT	TOTAL		
UNLOA	MO DAY YE	NO.	OF.	0/15	836	851	866	Heads On Heads Off			PRICE	PRICE		
DATE	MO DAY YE			16/20	837	852	867	Heads On Heads Off						
				21/25	838	853	868	Heads On Heads Off						
CIRCL	E ALL GEARS USED			26/30	839	854	869	Heads On Heads Off						
215	Shrimp Trawl	289	Shrimp Pound	31/35	840	855	870	Heads On Heads Off						
180	Channel Net	735	Cast Net	36/40	841	856	871	Heads On Heads Off						
194	Skimmer Trawl			41/45	842	857	872	Heads On Heads Off						
CIRCI	E IF CATCH WAS MA	.ne		46/50	843	858	873	Heads On Heads Off						
	TATE OTHER THAN		CAROLINA	51/55	844	859	874	Heads On Heads Off						
43	South Carolina 13 G	eorgia	(Write-in)	56/60	845	860	875	Heads On Heads Off						
	Carolina 1		1 194110-111	60/70	846	861	876	Heads On Heads Off						
	E ONE WATERBODY RE MOST OF CATCH		MDE	70/80	847	862	877	Heads On Heads Off						
03	Bay River	31	Newport River	80 +	848	863	878	Heads On Heads Off						
05	Bogue Sound	43	North River/Back Sound	MIXED	835	850	865	Heads On Heads Off						
06	Cape Fear River	33	Pamlico River	Rock	Shrimp	Н	eads On	8950						
08	Core Sound	34	Pamlico Sound	Hard	Crabs	S	traight (L	.B) 8000						
09	Croatan Sound	45	Roanoke Sound	Hard	Crabs	Ji	mmies (l	LB) 8009						
53	Inland Waterway-Brunswick		Shallotte River	Soft (Crabs	N	umber	8110						
54	Inland Waterway-Onslow	39	Stump Sound	Peele	r Crabs	N	lumber	8060						
12	Masonboro Sound	41	Topsail Sound	Butte	rfish			1550		\sqcup				
29	Neuse River	42	White Oak River	Croal	ker			1950		\sqcup				
30	New River			Flour	der		mall	2302		\vdash				
		41 6 O-		† —			ledium	2303				-		
\vdash	Ocean 0 – 3 miles (Nor			1	Tarret		arge	2304		\vdash				
	Ocean greater than 3 n			Gray	Trout		an ledium	5252 5253						
-	Ocean 0 – 3 miles (Sou			Hoof	sh/Pigfis	_	leululli	4500						
23 (Ocean greater than 3 n	illes (St	outri of C. Hatteras)	┚┣┷	d Fish	911		7850		\vdash				
					Section Com-	(inafish .	/ Whiting	6 310 17						
					pshead	J		6000		\vdash				
				11-	ish Mac	cerel		6700						
				Spot				6750						
				Squid	(Loligo)		9450						
				Starb	utters			3700						
										Ш				
				1						\sqcup				
				1						\sqcup				
				11										
Dealer/F	isherman Use													

North Carolina Division of Marine Fisheries, PO Box 769, Morehead City, NC 28557

UNLOADING DATE NO I DAY I VR NO. OF CREW: 1	nber) 9010 Mixed 9010 Mixed 9010 Mixed 9011 Top Neck 9012	IF C LE. LI Lease ♯	ASED BO	/AS MADE F OTTOM REC IMBER BEL	ORD
DATE WO I DAY I WE CFVR # P UNLOADING DATE WO I DAY I WE NO. OF CREW: CIRCLE ALL GEARS USED 951 By Hand 815 Oyster Dredge 853 Hand Rake 823 Bay Scallop Dredge 850 Bull Rake 825 Sea Scallop Dredge 840 Hand Tongs 704 Scallop Scoop 802 Clam Dredge Hydraulic 214 Scallop Trawl 220 Clam Trawl Kicking 215 Shrimp Trawl CIRCLE ONE WATERBODY WHERE MOST OF CATCH WAS MADE 03 Bay River 31 Newport River 05 Bogue Sound 43 North River/Back Sound 06 Cape Fear River 33 Pamlico River 08 Core Sound 34 Pamlico Sound Clams 09 Croatan Sound 52 Pungo River 53 Inland Waterway - Brunswick 45 Roanoke Sound Blood Clams Shell We Sh	TED SHELLFISH vest area designation D CODE nber) Mixed 9010 Mixed 9010 dittle Neck 9011 Top Neck 9012	Lease #	CATCH WASED BO EASE NU # REA sh Sanita	VAS MADE F DITTOM REC JMBER BEL tion map.	ORD
DATE MO I DAY I VIR CREW: CIRCLE ALL GEARS USED 951 By Hand 853 Hand Rake 854 Bay Scallop Dredge 850 Bull Rake 855 Sea Scallop Dredge 860 Clam Dredge Hydraulic 214 Scallop Scoop 802 Clam Dredge Hydraulic 215 Shrimp Trawl CIRCLE ONE WATERBODY WHERE MOST OF CATCH WAS MADE 03 Bay River 05 Bogue Sound 06 Cape Fear River 07 OF CATCH WAS MADE 08 Core Sound 09 Croatan Sound 09 Croatan Sound 52 Pungo River 53 Inland Waterway - Brunswick 54 Inland Waterway - Onslow 15 Masonboro Sound 16 Conchs/Wh Shell Wer 17 Opsail Sound 18 PUBL 2 LEAS DESIGNA Record han Clams (Nur	TED SHELLFISH vest area designation D CODE (nber) 9010 (mixed) 9010 (mixed) 9010 (mixed) (mixed) 9011 (mixed) (mixed) 9011 (mixed) 9012	Lease #	#	tion map.	
State Stat	TED SHELLFISH vest area designation D CODE (nber) 9010 (mixed) 9010 (mixed) 9010 (mixed) (mixed) 9011 (mixed) (mixed) 9011 (mixed) 9012	HARVEST A	REA sh Sanita	tion map	
951 By Hand 815 Oyster Dredge 853 Hand Rake 823 Bay Scallop Dredge 850 Bull Rake 825 Sea Scallop Dredge 840 Hand Tongs 704 Scallop Scoop 802 Clam Dredge Hydraulic 214 Scallop Trawl 220 Clam Trawl Kicking 215 Shrimp Trawl CIRCLE ONE WATERBODY WHERE MOST OF CATCH WAS MADE 03 Bay River 31 Newport River 05 Bogue Sound 43 North River/Back Sound 06 Cape Fear River 33 Pamlico River 08 Core Sound 34 Pamlico Sound Clams 09 Croatan Sound 52 Pungo River 53 Inland Waterway - Brunswick 45 Roanoke Sound Blood Clam Shell Well Blood Cla	TED SHELLFISH vest area designation D CODE nber) Mixed 9010 nber) Mixed 9010 ittle Neck 9011 Top Neck 9012	HARVEST A	REA sh Sanita	tion map	
853 Hand Rake 823 Bay Scallop Dredge Record ham 850 Bull Rake 825 Sea Scallop Dredge 840 Hand Tongs 704 Scallop Scoop Clams (Nur 802 Clam Dredge Hydraulic 214 Scallop Trawl Clams (Nur 220 Clam Trawl Kicking 215 Shrimp Trawl CIRCLE ONE WATERBODY WHERE MOST OF CATCH WAS MADE 03 Bay River 31 Newport River 05 Bogue Sound 43 North River/Back Sound 06 Cape Fear River 33 Pamlico River 08 Core Sound 34 Pamlico Sound Clams 09 Croatan Sound 52 Pungo River 53 Inland Waterway - Brunswick 45 Roanoke Sound Shell Well 54 Inland Waterway - Onslow 38 Shallotte River 11 Lockwood Folly 39 Stump Sound 12 Masonboro Sound 41 Topsail Sound 29 Neuse River 42 White Oak River Pour	rest area designation D CODE Ther) Mixed 9010 Ther) Mixed 9010 Ther) Mixed 9011 Top Neck 9012	from a Shellfi	sh Sanita	UNIT	
850 Bull Rake 825 Sea Scallop Dredge 840 Hand Tongs 704 Scallop Scoop Clams (Nur 802 Clam Dredge Hydraulic 214 Scallop Trawl 220 Clam Trawl Kicking 215 Shrimp Trawl Clams (Nur 220 Clam Trawl Kicking 215 Shrimp Trawl 215 Shrimp Trawl 226 Say River 31 Newport River 227 Say River 31 Newport River 228 Say River 329 Pamlico River 330 Pamlico River 330 Pamlico Sound 34 Pamlico Sound 34 Pamlico Sound 34 Pamlico Sound 35 Pamlico Sound 36 Inland Waterway - Brunswick 45 Roanoke Sound 36 Inland Waterway - Onslow 38 Shallotte River 39 Stump Sound 29 Neuse River 42 White Oak River 30 New River 30 Pagus Scallop River 30 New River 30 Ne	D CODE nber) 9010 nber) 9010 mber) 9010 mixed 9011 Top Neck 9012			UNIT	
802 Clam Dredge Hydraulic 214 Scallop Trawl Clams (Nur 220 Clam Trawl Kicking 215 Shrimp Trawl	Mixed 9010 hber) 9010 Mixed 9011 ittle Neck 9011 iop Neck 9012			PRICE	TOTAL
802 Clam Dredge Hydraulic 214 Scallop Trawl Clams (Numerical Numerical Nume	ober) 9010 Mixed 9011 ittle Neck 9011				PRICE
215 Shrimp Trawl	ittle Neck 9011 op Neck 9012				
CIRCLE ONE WATERBODY WHERE MOST OF CATCH WAS MADE	op Neck 9012				
03 Bay River 31 Newport River 05 Bogue Sound 43 North River/Back Sound 06 Cape Fear River 33 Pamlico River 08 Core Sound 34 Pamlico Sound 09 Croatan Sound 52 Pungo River 53 Inland Waterway - Brunswick 45 Roanoke Sound 54 Inland Waterway - Onslow 38 Shallotte River 11 Lockwood Folly 39 Stump Sound 12 Masonboro Sound 41 Topsail Sound 29 Neuse River 42 White Oak River 30 New River Pour	,				
03 Bay River 31 Newport River 05 Bogue Sound 43 North River/Back Sound 06 Cape Fear River 33 Pamlico River 08 Core Sound 34 Pamlico Sound 09 Croatan Sound 52 Pungo River 53 Inland Waterway - Brunswick 45 Roanoke Sound 54 Inland Waterway - Onslow 38 Shallotte River 11 Lockwood Folly 39 Stump Sound 12 Masonboro Sound 41 Topsail Sound 29 Neuse River 42 White Oak River 30 New River Pour					
05 Bogue Sound 43 North River/Back Sound 06 Cape Fear River 33 Pamlico River 08 Core Sound 34 Pamlico Sound 09 Croatan Sound 52 Pungo River 53 Inland Waterway - Brunswick 45 Roanoke Sound 54 Inland Waterway - Onslow 38 Shallotte River 11 Lockwood Folly 39 Stump Sound 12 Masonboro Sound 41 Topsail Sound 29 Neuse River 42 White Oak River 30 New River Pour	therry 9013				
08 Core Sound 34 Pamlico Sound Clams 09 Croatan Sound 52 Pungo River Clams 53 Inland Waterway - Brunswick 45 Roanoke Sound Blood Clam Shell Wei 54 Inland Waterway - Onslow 38 Shallotte River Blood Clam Shell Wei 11 Lockwood Folly 39 Stump Sound Conchs/Wh Shell Wei 12 Masonboro Sound 41 Topsail Sound 29 Neuse River 42 White Oak River 30 New River Paul	op Cherry 9014				
09 Croatan Sound 52 Pungo River Clams 53 Inland Waterway - Brunswick 45 Roanoke Sound Blood Clam Shell Well 54 Inland Waterway - Onslow 38 Shallotte River Blood Clam Shell Well 11 Lockwood Folly 39 Stump Sound Conchs/Wh Shell Well 12 Masonboro Sound 41 Topsail Sound 29 Neuse River 42 White Oak River 30 New River Pour	howder 9015				
53 Inland Waterway - Brunswick 45 Roanoke Sound Blood Clam Shell Wei Blood Clam Conchs/Wh Shell Wei Blood Clam Shell Wei Shell We	Bushels 9020				
54 Inland Waterway - Onslow 38 Shallotte River 11 Lockwood Folly 39 Stump Sound 12 Masonboro Sound 41 Topsail Sound 29 Neuse River 42 White Oak River 30 New River Shell Wei Blood Clam Conchs/Wh Shell Wei Number Bay Scallop	Bags 9030				
54 Inland Waterway - Onslow 38 Shallotte River Blood Clam 11 Lockwood Folly 39 Stump Sound Conchs/Wh Shell Wel 12 Masonboro Sound 41 Topsail Sound Number 29 Neuse River 42 White Oak River Number Bay Scallog 30 New River Pour					
12 Masonboro Sound 41 Topsail Sound 29 Neuse River 42 White Oak River 30 New River					
12 Masonboro Sound 41 Topsail Sound 29 Neuse River 42 White Oak River 30 New River	elks 9160				
30 New River 42 White Oak River Bay Scallop	9180				
Paul	10101010				
20 Ocean 0-3 miles (North of Cape Hatteras)	Bushels				
	nds Meats 9300				
22 Ocean greater than 3 miles (North of Cape Hatteras)	Gallons 9320				
21 Ocean 0-3 miles (South of Cape Hatteras)	Bushels 9410				
23 Ocean greater than 3 miles (South of Cape Hatteras) Pour	nds Meats 9400				
Oysters Bu:	shels 9260				
Oysters Nu	mbers 9270				
Monktails	1160				
Stone Crab					
Shrimp	s nds Claws 8150				
Flounder Mixed	nds Claws 8150				
Wixed	nds Claws 8150		\Box		
Dealer/Fisherman Use	nds Claws 8150 Heads On 8800				

North Carolina Division of Marine Fisheries, PO Box 769, Morehead City, NC 28557-0769

NORTH C	AROLINA	TRIP 1	TICKET (CRAB	POT	MULTI-	TRIP)		CIRCL	E ONE	WATE	RBOD'	Y WHER	RE MOST	OF CATCH	WAS I	MADE		100	10 -	53		
FISH DEALER #					01	Albemar	le Sour	nd	08	Core So	und		12	Masonbor	o Sound	34	Pamlio	o Sound		38	Shal	lotte Rive	r
FISHERMAN NAME:					02	Alligator	River		09	Croatan	Sound		29	Neuse Riv	er	35	Pasqu	otank Rive	er	39	Stump Sound		
FISHERMAN LICENSE #					03	Bay Rive	ər		10	Currituc	k Sound	5	30	New River	89	36	Perqui	mans Rive	er	41	Tops	ail Sound	ı
←← (CHECK BOX IF	NO VE	SSEL USEC)	05	Bogue S	Sound		53		Vaterway Brunswi		31	Newport R	iver	52	Pungo	River		42 White Oak Rive		/er	
CFVR#	Р				06	Cape Fe	ar Rive	r	54		Vaterway		43	North Rive	r/Back Sound	37	Roano	ke River		20 Ocean 0-3 mile North of H		Hatteras	
NO. OF CREW:					07	Chowan	River		11	.ockwod	od Folly		33	Pamlico R	iver	45	Roano	ke Sound		21		an 0- 3 mi South of I	les
DATE	мо	I DA	у 1 уғ			мо	I DA	v I :			мо	I DAY	. 1	/R	мо	I DAY	l ve			мо	I DAY	. f	
→→ GEAR CODE	No. of Pots		Transaction		N	No. of Pots I		Transactio	n No.	No	o. of Pots		Transactio	581	No. of Pots Fi		ransaction		No. of F			Transaction	
330	POUNDS UNITS	DSP	UNIT PRICE	TOTAL		POUNDS UNITS	DSP	UNIT PRICE	TOTA PRIC	L PC	OUNDS JNITS	DSP	UNIT PRICE	TOTAL PRICE	POUNDS UNITS	DSP	UNIT PRICE	TOTAL PRICE	POUNE	S	DSP	UNIT PRICE	TOTAL PRICE
Hard Crabs No.1 (lb) 8001	ONTO		THIOL	THOSE		ONTO		THIOL	111101		SMITO		THOE	THOE	ONITO		THOE	THOE	ONT		337 8 32	THIOL	INTOC
Hard Crabs No. 2 (lb) 8002															5						93		
Hard Crabs No. 3 (lb) 8003																							
Hard Crabs Jumbos (lb)																							
Hard Crabs Culls (lb) 8006																					11		
Hard Crabs Straight (lb)																							
Peelers Number 8060																							
Soft Crabs Number 8110																							
Other.																							
Other.																							
TOTALS								l .															
Dealer/Fish	nerman Use																						

North Carolina Division of Marine Fisheries, PO Box 769, Morehead City, NC 28557-0769

NORTH CAROLINA TRIP TICKET (CRAB POT ONLY) 11-

FISH

FISHERMAN

NAME:			DEAL	LER#					
	IERMAN				CHECK BOX IF NO				
	NSE #					SEL USE			
DATE MO I DAY				YR	CFV	R# P	L.		
DAT	UNLOADING DATE MO I DATE I				No. C				
	NSACTION			AR CODE				NO. OF	
				(office L	use only)			POTS:	
01	Albemar	le Sound	11	Lockwoo	d Foll	y	52	Pungo R	iver
02	Alligator	River	12	Masonbo	oro So	und	36	Perquima	ans River
03	Bay Rive	er	29	Neuse R	iver		37	Roanoke	River
05	Bogue S	ound	30	New Riv	er		45	Roanoke	Sound
06	Cape Fe	ar River	31	Newport	River		38	Shallotte	River
07	Chowan	River	43	North Riv	er/Bac	k Sound	39	Stump S	ound
80	Core So	und	33	Pamlico	River		41	Topsail S	Sound
09	Croatan	Sound	34	Pamlico	Sound	ı	42	White Oa	ak River
10	Currituck	Sound	35	Pasquota		ver			
53	Inland W	/aterway -	Brunsv	vick Co.	54	Inland \	Vater	way - Onsl	ow Co.
	KIND		CODE	UN	ITS	DSP	8	UNIT	TOTAL PRICE
Straig	ght (lb)		8000	E .					
Jimm	ies/No. 1	(lb)	8001						
No. 2	(lb)		8002	02					
No. 3	(lb)		8003	E .					
Jumb	os (lb)		8005	i.					
Culls	(lb)		8006						
Peele	ers (numbe	r)	8060						
Soft (Crabs (nun	nber)	8110	l.					
Stone	Crabs (cl	aws)	8150						
				\perp					
Deducted Bait									
Deal	Dealer/Fisherman Use								

FISHERMAN COPY North Carolina Division of Marine Fisheries, PO Box 769, Morehead City, NC 28557

TYPES OF FISHING LICENSE NUMBERS USED ON TRIP TICKETS

Standard Commercial Fishing License (SCFL)

Retired Standard Commercial Fishing License (RSCFL)

Commercial Fishing Vessel Registration (CFVR)
CFVR (P-Number) Decal

Shellfish License

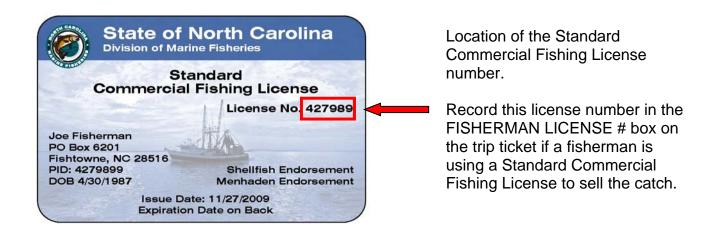
Land or Sell License

Recreational Fishing Tournament License to Sell Fish

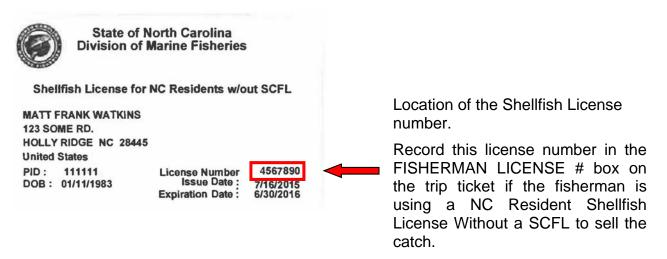
For a commercial fisherman to legally sell seafood to a licensed fish dealer, the fisherman must possess one or more of these commercial fishing licenses.

Commercial fishing licenses expire June 30th of every year. It is the fish dealer's responsibility to ensure that fishermen's license numbers are current and valid before recording the numbers on trip tickets.

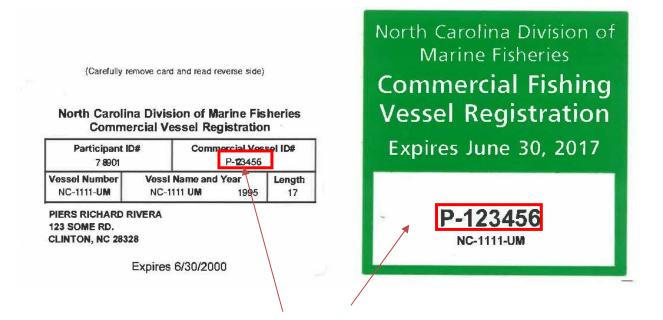
STANDARD AND RETIRED STANDARD COMMERCIAL FISHING LICENSE



SHELLFISH LICENSE



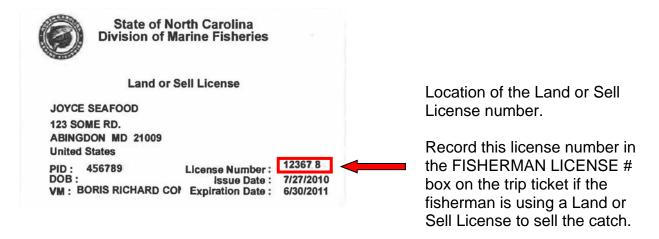
COMMERCIAL FISHING VESSEL REGISTRATION (CFVR)



Location of the Commercial Fishing Vessel Registration, or P-Number.

Record this number in the CFVR# box on the trip ticket if a vessel was used to land the catch.

LAND OR SELL LICENSE



RECREATIONAL FISHING TOURNAMENT LICENSE TO SELL FISH



State of North Carolina **Division of Marine Fisheries**

Recreational Fishing Tournament License to Sell Fish 21ST ANNUAL SNEADS FERRY ROTARY KMT

COBB SEAFOOD 123 SOME RD. APT. 3B **SNEADS FERRY NC 28460**

PID: 123456

DOB:

License Number: Issue Date:

965723 7/9/2012 Expiration Date: 8/24/2012

Location of the Tournament License to Sell Fish number.

Record this license number in the FISHERMAN LICENSE # box on the trip ticket if the fisherman is using Tournament License to sell the catch.

Fish Dealers are required to complete all the following items on trip tickets:

- Fisherman Name
- Seafood Dealer Number
- Fisherman License Number
- Commercial Fishing Vessel Registration Number (P-Number)
- Trip Start Date
- Unloading Date
- Number of Crew
- No Vessel Used Box
- Transaction Number
- Gear(s) Used
- Number of Crab Pots Fished (Crab tickets only)
- · Waterbody Fished where most the catch was made
- Species of fish landed
- Shrimp Species (Shrimp tickets only)
- Heads On or Off (shrimp) (Shrimp tickets only)
- Pounds or Units
- State (Shrimp tickets only)
- Bottom Type
- Lease Number
- Shellfish Harvest Area (Highly recommended)

Descriptions of each item, along with steps and examples for completing these items are as follows:

FISHERMAN NAME: The name of the licensee (the person offering/selling the catch to the fish dealer).

1. Write the fisherman's name in the FISHERMAN NAME box.

	FISHERMAN NAME:	Bill Fish	FISH DEALER #:	
	FISHERMAN LICENSE #:		CHECK BOX IF NO VESSEL USED →	

FISH DEALER #: The Fish Dealer License number is printed on your seafood Dealer License.

2. Write in your seafood Dealer License number in the space next to FISH DEALER #.

FISHERMAN NAME:	Bill Fish	FISH DEALER #:	123	456	•
FISHERMAN LICENSE #:		CHECK BOX IF NO VESSEL USED →			
TRIP START DATE:	MO I DAY I YR	CFVR #:	P		
UNLOADING DATE:	MO I DAY I YR	NO. OF CREW:			

FISHERMAN LICENSE #: Any one of the following licenses is recorded here, depending on the type of license the fisherman holds: Standard Commercial Fishing License (SCFL), Retired Standard Commercial Fishing License (RSCFL), Shellfish License, Land or Sell License, or Recreational Fishing Tournament License to Sell Fish.

3. Write in the fisherman's current and valid fishing license number in the FISHERMAN LICENSE # box. Any of the licenses listed above can be recorded in this box depending on the type of license the fisherman holds.

	FISHERMAN NAME:	Bill Fish	FISH DEALER #:	123456
	FISHERMAN LICENSE #:	654321	CHECK BOX IF NO VESSEL USED → -	
	TRIP START DATE:	MO I DAY I YR	CFVR #:	P
	UNLOADING DATE:	MO I DAY I YR	NO. OF CREW:	

NOTE: Fishing licenses expire June 30th of each year and must be renewed annually to remain valid. It is the dealer's responsibility to ensure the validity of the license numbers recorded on trip tickets.

COMMERCIAL FISHING VESSEL REGISTRATION (<u>CFVR</u>) #: The P-number assigned to the vessel that is used in the commercial fishing operation.

4. Write in the CFVR # of the vessel that was used to take the fish being offered/sold (this is the "P-number" on the decal that is placed on the boat).

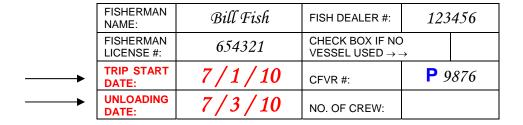
FISHERMAN NAME:	Bill Fish	FISH DEALER #:	123456	
FISHERMAN LICENSE #:	654321	CHECK BOX IF NO VESSEL USED →		
TRIP START				
DATE:	MO I DAY I YR	CFVR #:	P 9876	←

NOTE: Commercial Fishing Vessel Registrations expire June 30th of each year and must be renewed annually to remain valid. It is the dealer's responsibility to ensure the validity of the CFVR numbers recorded on trip tickets.

TRIP START DATE: The date the fishing trip started.

UNLOADING DATE: The date the catch is unloaded at the dealer. Tickets must be filled out at the time and location of each transaction.

5. Write in the date of the day the trip started and the date the catch was unloaded. If both dates are the same, it is acceptable to draw a line through the Unloading Date.



NO. OF CREW: The number of crew on the boat, including the captain.

6. Record the number of crew on the boat, including the captain, in the box provided.

FISHERMAN NAME:	Bill Fish	FISH DEALER #: 1234		3456	
FISHERMAN LICENSE #:	654321	CHECK BOX IF NO VESSEL USED → →			
TRIP START DATE:	7/1/10	CFVR #:	P 98	76	
UNLOADING DATE:	7/3/10	NO. OF CREW:	-	2	•

CHECK IF NO VESSEL USED: This box is checked only if no vessel was used to obtain the catch.

7. Check the box next to CHECK IF NO VESSEL USED if a vessel was NOT used to obtain the catch. A CFVR# is not required.

FISHERMAN NAME:	Bill Fish	FISH DEALER #:	123	3456	
FISHERMAN LICENSE #:	654321	CHECK BOX IF NO VESSEL USED → →		1	—
TRIP START DATE:	7/1/10	CFVR #:	P		
UNLOADING DATE:	7/3/10	NO. OF CREW:		2	

TRANSACTION #: A number representing the number of times a fisherman sold seafood from one trip's catch. This number helps in identifying the number of fishing trips made per year and indicates that the landings from a single trip were sold to multiple dealers.

- 8. A transaction # of 1 is recorded when a fisherman sells his/her entire catch to one dealer. A transaction # of 2 is recorded when a fisherman has already sold part of his/her catch to one dealer and sells the remaining catch from the same trip to a second dealer. If the fisherman splits one trip's catch between three dealers, the last dealer sold to records a transaction # of 3. Since each trip ticket represents one trip, if a fisherman goes to two or more different dealers to sell one trip's catch, and multiple trip tickets are filled out for that one trip, the transaction # needs to be filled in correctly in order to identify the landings as one trip (and not two or more).
 - Instances of when more than one transaction may result from a single trip often occur in the bait fishery (for example, fishermen selling mullet to several bait dealers in a day) and the hard crab/peeler fisheries - hard crabs sold to one dealer (transaction # 1) and peelers sold to another dealer (transaction # 2).
 - Leaseholders that harvest from multiple leases in one trip are to fill out one trip ticket per lease number and record the appropriate transaction number per trip ticket (see also #17 in these steps). For example, if two leases are fished in one trip, then two trip tickets are filled out: transaction #1 is recorded on one trip ticket for the first lease, transaction #2 is recorded on the other ticket with the other lease number used. Also, if harvest occurs from a lease and public bottom during the same trip then two trip tickets should also be filled out, with one ticket recording a transaction #1 and the second trip ticket recording a transaction #2.

			TRANSAC	1		
KINI	D	CODE	POUNDS	UNIT PRICE	TOTAL PRICE	
Sea Bass	Small	5152				
	Med.	5153				
	Lg.	5154				

GEARS USED: Primary gears used during the trip.

9. Record the gear(s) used to make the catch by circling the appropriate *Gear Code*. CIRCLE THE PRIMARY GEAR(S) USED DURING THE TRIP. If a gear is not listed on the ticket, please write in the correct gear in the empty space provided.

CIRCLE ALL GEARS USED										
020 Beach Seine 34		340	Eel Pot	610	Rod-n-Reel					
030	Haul Seine	345	Fish Pot	660	Trolling					
025	Swipe Net	426	Gill Net Set, < 5 in. mesh	677	Longline Shark					
125	Purse Seine	427	Gill Net Set, >= 5 in. mesh	735	Cast Net					
275	Pound Net	470	Gill Net Drift	760	Gigs					
310	Hoop/Fyke Net	475	Runaround Net							

Gill Net Set codes (426 and 427):

- Please record the size of gill nets fished as accurately as possible according to what the fishermen are using by circling the proper code:
 426 for small mesh (less than 5 inch mesh), or 427 for large mesh (mesh greater than or equal to 5 inches).
- If a fisherman uses both small mesh gill nets (less than 5 inches) AND large mesh gill nets (greater than or equal to 5 inches) in one trip, circle both 426 and 427 gear codes.

NUMBER OF POTS FISHED: (On Crab ticket types only)

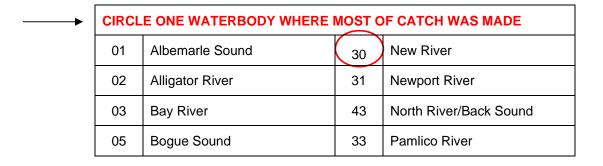
The number of crab and/or peeler pots fished by the fisherman, not the number of pots in the water.

10. Record the number of crab and/or peeler pots fished. Do not record the number of pots in the water (soaking), but the number pulled for that particular harvest of crabs. Remember to circle the GEAR CODE(s) along with recording the number of pots.

330	Crab Pot \rightarrow No.	of Pots Fi	shed \rightarrow	300	←
334	Peeler Pot \rightarrow No. (of Pots Fis	shed \rightarrow	<i>50</i>	—
205	Crab Trawl	340	Eel Pot		
805	Crab Dredge	426	Gill Net Set, < 5 in	. mesh	
215	Shrimp Trawl	427	Gill Net Set, >= 5	in. mesh	
275	Pound Net	475	Gill Net Runaroun	d	

WATERBODY: The primary area fished.

11. Record the waterbody where MOST of the catch was made by circling the waterbody code next to the appropriate waterbody name. CIRCLE ONLY ONE WATERBODY per trip ticket. If the catch was made from an area not listed on the ticket, circle the NEAREST MAJOR WATERBODY where the catch was made.



SPECIES (KIND): The species or kinds of fish or shellfish caught. Trip tickets are precoded with the most common species caught.

12. Record the kind of seafood caught by recording the pounds/units on the line next to the species and circle the species code. If a species, market category (i.e. small, jimmies, extra-large, etc.), or condition (i.e. gutted or carcass) is not listed on the trip ticket, please write in the appropriate name, size, and condition of the species on a blank line.

*	KIND	CODE	POUNDS UNITS	UNIT PRICE	TOTAL PRICE
	Black Drum	2100			
	Bluefish Small	1352			
	Med.	1353	43		
	Lg.	(1354)	54		
	Lg. Gutted	1364			

■ PROTECTED SPECIES INTERACTION

If a fisherman has an interaction with sea turtles or marine mammals (i.e., whales, dolphins, porpoises, seals, otters, and manatees), or any other protected marine organism, the dealer is to record on a blank line of the trip ticket the kind of animal involved in the interaction.

■ FINGER MULLET – How to Report Landings

The Trip Ticket Program requests that fish dealers use the proper trip ticket fish codes when reporting landings of Finger Mullet. Use code **4351** to record landings of finger mullet by **POUNDS**. Use code **4361** to record landings of finger mullet by **NUMBERS**.

Write in the proper code(s) on the bottom of the trip ticket where blank spaces are provided for write-in species and specify the kind of fish as "Finger Mullet".

Do **not** record landings of Finger Mullet on the "Jumping Mullet" (code 4350) line of the trip ticket.

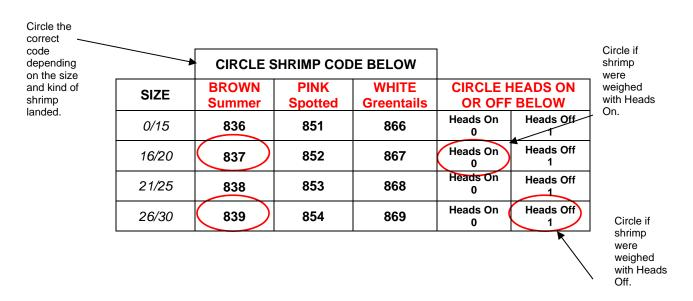
■ UNCLASSIFIED FISH – Using Mixed Fish Categories on Trip Tickets

Currently, there are codes on trip tickets that enable fish dealers to lump species together and record them under a general "mixed" category such as Catfishes (code 1720). To obtain the best possible data on the different species of fish being landed, please attempt to break down the catch by identifying the species whenever possible and record them as such, rather than lumping several species under a "mixed" category.

SHRIMP SPECIES IDENTIFICATION: (On Shrimp ticket types only) Shrimp are to be broken down by species - Brown, Pink, or White.

HEADS ON/OFF SHRIMP: (On Shrimp ticket types only) Disposition of shrimp at the time in which they are weighed.

13. CIRCLE the correct shrimp species code under the kind of shrimp caught (Brown/Summer, Pink/Spotted, or White/Greentails) that corresponds with the appropriate size category. If multiple species are caught per size category, record the MAJOR shrimp species caught. A Heads On/Off designation is also required. CIRCLE the correct category (0/Heads On or 1/Heads Off) and enter the number of pounds for each size and kind of shrimp landed.



POUNDS/UNITS: Quantity of catch by species (pounds, numbers, bushels, etc.

14. Record the pounds/units of seafood landed in the block next to the species (kind). The trip tickets are pre-coded with many market categories and conditions. The units asked for are normally pounds unless otherwise specified on the ticket, for example: Peeler Crabs - *Number*, Soft Crabs - *Dozens*, Clams - *Number*. If the species is commonly sold in more than one condition, the conditions are listed, for example: Yellowfin tuna *whole*, *gutted*, and *carcass*. For species not on a ticket, blank spaces have been provided to write in the species name and condition.

KI	ND	CODE	POUNDS UNITS	UNIT PRICE	TOTAL PRICE
Black Drum		2100			
Bluefish	Small	1352			
	Med.	1353	43	.10	4.30
	Lg.	1354	54	.20	10.80
	Lg. Gutted	1364			

Note: The DMF does not see Unit Price and Total Price. These columns of the trip tickets are blackened out on the DMF copies.

STATE CAUGHT: (On Shrimp ticket types only) The state where seafood is harvested, if other than North Carolina.

15. If the catch was made off a state other than North Carolina, designate so by CIRCLING THE CORRECT STATE CODE (for SHRIMP tickets only). A space has been provided to write in any state not listed.

 CIRCLE IF CATCH MADE OFF STATE OTHER THAN NORTH CAROLINA			
35	New York	49	Virginia
33	New Jersey		Other

BOTTOM TYPE: (On Shellfish ticket types only) This information is recorded to distinguish whether shellfish are harvested from PUBLIC BOTTOM or LEASED BOTTOM.

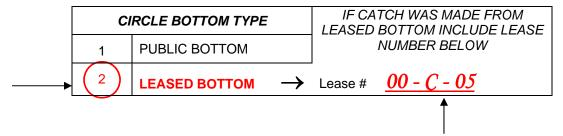
16. Circle "1" if shellfish are harvested from PUBLIC BOTTOM. Circle "2" if shellfish are harvested from LEASED BOTTOM (also see step #17).

CIRCLE BOTTOM TYPE			IF CATCH WAS MADE FROM LEASED BOTTOM INCLUDE LEASE
	PUBLIC BOTTOM		NUMBER BELOW
2	LEASED BOTTOM	\rightarrow	Lease #

LEASE NUMBER: (On Shellfish tickets only) A number identifying an area of water that is leased for shellfish harvesting.

The DMF requires verification of shellfish lease harvest amounts based on reported trip ticket landings. Copies of trip tickets can be used to verify lease/franchise production. Shellfish leaseholders and shellfish dealers are to ensure that lease numbers are recorded accurately on the #7 Shellfish type trip tickets. If a shellfish transaction originates from more than one lease, dealers are to record the harvest from each lease on a separate trip ticket (one trip ticket per lease) and record the appropriate transaction number.

17. Write in the LEASE NUMBER if the catch was from a leased bottom. Fishermen landing shellfish (clams or oysters) from leased bottoms must provide the lease number from where the catch was made. CIRCLE THE 2-LEASED BOTTOM. Record only ONE LEASE NUMBER PER TRIP TICKET. See also #8 above.



NOTE: Please record lease numbers exactly the way they are issued, with the proper dashes, numbers, and letters. See example above.

SHELLFISH HARVEST AREA: (On Shellfish tickets only)

18. Indicate Shellfish Sanitation's Designated Shellfish Harvest Area.

DESIGNATED SHELLFISH HARVEST AREA

Record harvest area designation from a Shellfish Sanitation map.

 $\mathcal{E}2$

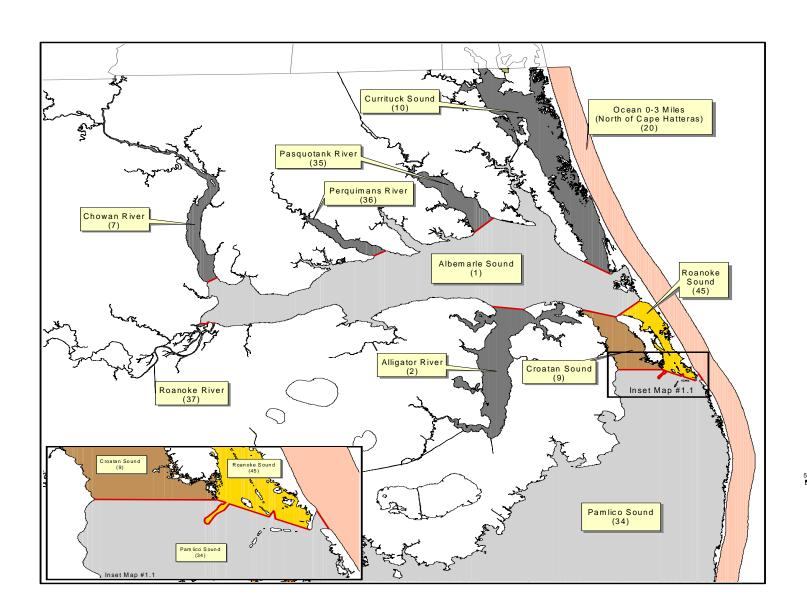
DESIGNATED SHELLFISH HARVEST AREAS:

Some dealers may want to use Shellfish tickets as records for NC Shellfish Sanitation requirements. To determine eligibility and requirements, please contact your regional NC Shellfish Sanitation office.

Nags Head (252) 726-6827 Morehead City (252) 726-6827 Wilmington (910) 796-7287

At The End of the Month ...

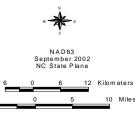
After you have completed trip tickets according to the steps above, at the end of every month, gather them together, count them, separate the pink and yellow DMF copies from the dealer copies, and complete a green submittal/transaction form. Place the tickets and submittal form in one of the DMF-issued postage-paid envelopes and mail them. Again, reports of your trip ticket data must be received on or before the 10th of the following month. Thank you for taking the time to ensure that your information arrives to the DMF on time.



North Carolina Division of Marine Fisheries

Trip Ticket Water Bodies

Northern Area





Primary and Secondary Water Bodies of the Northern Area (Map #1)

Albemarle Sound	Roanoke River	Chowan River	Perquimans River
. Yeopim River . Bull Bay . Batchelor Bay . Little River . Big Flatty Creek . North River . Edenton Bay . Swan Bay . Scuppernong River	. Cashie River . Middle River . Eastmost River . Broad Creek . Canaby Creek . Grennel Creek . Cow Creek . Cashoke Creek	. Meherrin River . Bennetts Creek	No tributaries
Currituck Sound	Pasquotank River	Alligator River	Croatan Sound

Currituck Sound	Pasquotank River	Alligator River	Croatan Sound
. Bellows Bay . Coinjock Bay . Cedar Bay . Knotts Island Bay . Dowdy Bay . Above the Narrows . Below the Narrows	. Little Flatty Creek . Newbegun Creek	. East Lake . South Lake . Frying Pan . Gum Neck . Little Alligator	. Manns Harbor . Peter Mashoes Creek . Cedar Bush Bay

Pamlico Sound	Roanoke Sound	Ocean 0-3 miles North of Cape Hatteras
. Stumpy Point Bay	. Kitty Hawk Bay	

. Stumpy Point Bay
. Long Shoal River
. Pains Bay
. Parched Corn Bay
. Kitty Hawk Bay
. Shallowbag Bay
. Broad Creek

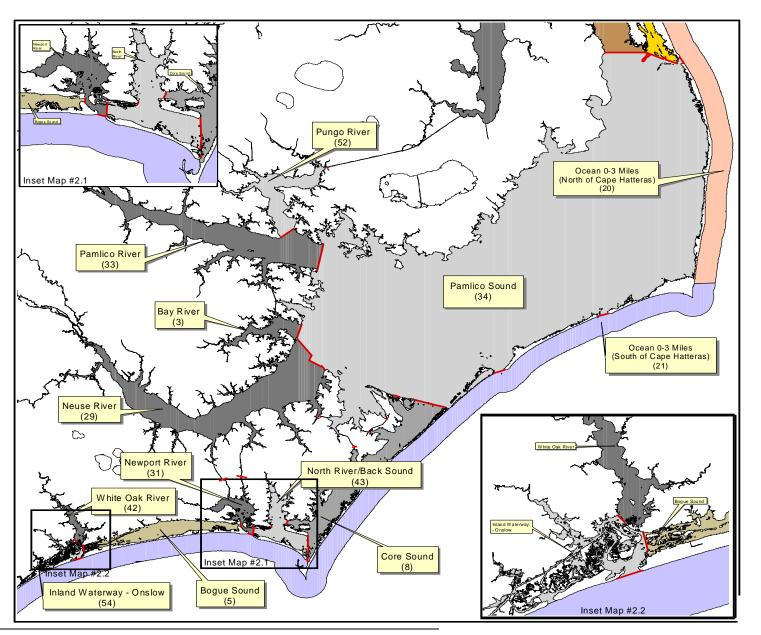
. North River

. Crab Slough
. Old House Channel
. Davis Channel

. North of Cape Point

Primary water bodies are those underlined above and on the following pages (i.e., <u>Albemarle Sound</u>, <u>Croatan Sound</u>, etc.).


Secondary water bodies are listed below the primary ones. If a fisherman lands his/her catch from a secondary waterbody, please record the **Secondary** corresponding *primary* waterbody on the trip ticket.



North Carolina Division of Marine Fisheries

Trip Ticket Water Bodies

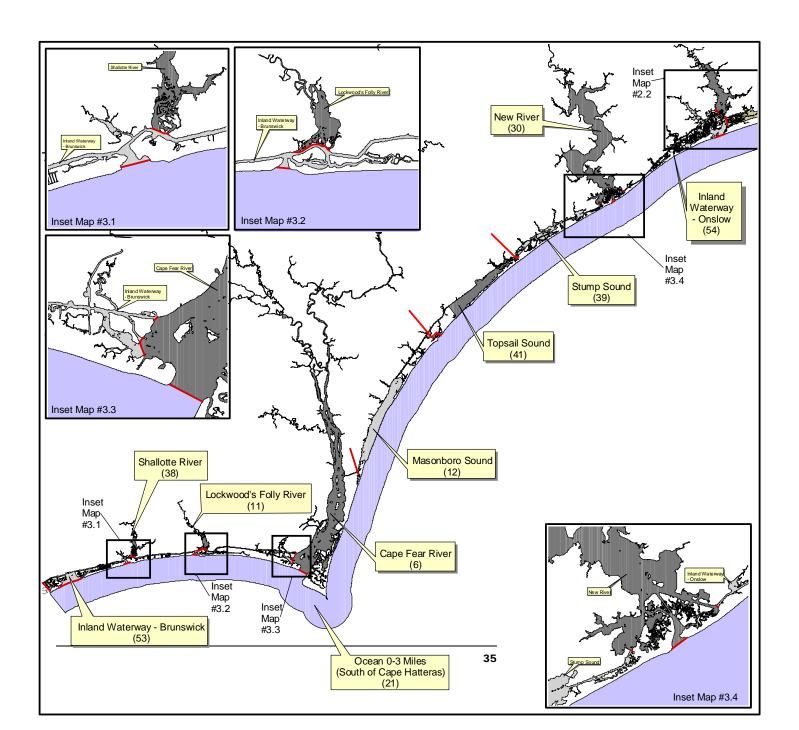
Central Area





Primary and Secondary Water Bodies of the Central Area (Map #2)


Pamlico River	Pungo River	Bay River	Neuse River
. Chocowinity Bay . Bath Creek . Blounts Creek . Duck Creek . Durham Creek . Goose Creek . Mixon Creek . North Creek . South Creek . St. Clair Creek	. Wright Creek . Satterthwaite Creek . Jordan Creek . Pungo Creek . Pantego Creek . Slade Creek . Fortescue Creek	. Trent Creek . Vandemere Creek . Rockhole Bay . Bonner Bay . Fisherman Bay	. Upper Broad Creek . Goose Creek . Beard Creek . Dawson Creek . Trent Creek . Broad Creek . Swan Creek . Slocum Creek . Hancock Creek . Clubfoot Creek . Adams Creek (N. of Core Creek Bridge) . South River . Turnagain Bay
Pamlico	o Sound	Newport River	North River/Back Sound
. Abel Bay . Spencer Bay . Germantown Bay . Striking Bay . Deep Bay . Rose Bay . Deep Cove . Swan Quarter Bay . Oyster Creek . Mouse Harbor . Big Porpoise Bay . Middle Bay . Jones Bay . Caffee Bay . Juniper Bay . West Bluff Bay	. East Bluff Bay . Wyesocking Bay . Far Creek . Long Shoal River . Mt. Pleasant Bay . Douglas Bay . Lone Tree Creek . Back Creek . Middletown Creek . Waupopin Creek . Otter Creek . Sandy Bay . West Bay . North Bay . Long Bay . West Thorofare Bay	. Carrot Island . Town Creek . Calico Creek . Taylor Creek . Haystacks . Core Creek (S. of	. Back Sound . Davis Bay . Goose Bay . Middle Marshes . Muddy Creek . North River Thorofare . Ward Creek Ocean 0-3 Miles South of Cape Hatteras . South of Cape Point
Core Sound Back Bay Cedar Island Bay Thorofare Bay Barry Bay Styron Bay Nelson Bay Oyster Creek Jarrett Bay Middle Marshes The Straits	Bogue Sound Gales Creek Broad Creek Goose Creek Deer Creek Hoop Hole Pellitier Creek Spooners Creek Tar Landing Bay Money Isle	White Oak River . Pettiford Creek Bay	Inland Waterway - Onslow . Queens Creek . Bear Creek . Bear Inlet . Bogue Inlet . Holover Creek



North Carolina Division of Marine Fisheries

Trip Ticket Water Bodies

Southern Area





Primary and Secondary Water Bodies of the Southern Area (Map #3)

White Oak River	<u>Inland Waterway -</u> Onslow	New River	Stump Sound
. Pettiford Creek Bay	. Queens Creek . Bear Creek . Bear Inlet . Bogue Inlet . Holover Creek	. Morgan Bay . Farnell Bay . Stones Bay . Courthouse Bay . Chadwick Bay	. Alligator Bay . Thomas Landing . Mill Creek
Topsail Sound	Masonboro Sound	Cape Fear River	Lockwood Folly River
. Virginia Creek . Topsail Creek . Elmore Inlet	. Rich Inlet . Mason Inlet . Johns Creek . Masonboro Inlet . Carolina Beach Inlet . Banks Channel . Masonboro Channel . Carolina Beach Boat Basin	. First Bay . Second Bay . Buzzards Bay . Cedar Creek . Baldhead Creek . Northeast Cape Fear . Snows Cut	. Spring Branch

Shallotte River

- . Gibbs Creek
- . Little Shallotte River

Inland Waterway -Brunswick

- . South Dutchman Creek
- . Elizabeth River
- . Davis Creek
- . Lockwood Folly Inlet
- . Montgomery Slough
- . Shallotte Inlet
- . Sheep Inlet
- . Sheep Island
- . Eastern Channel
- . Bonaparte Creek
- . Old Channel
- . Calabash River
- . Ocean Isle

Ocean 0-3 Miles South of Cape Hatteras

. South of Cape Point

Commonly Asked Questions regarding the Trip Ticket Program:

- 1. When do I fill out a trip ticket? Seafood dealers are required to complete a trip ticket for each transaction at the time and place of landing (one trip ticket per trip). Trip tickets should be filled out accurately and legibly.
- 2. Can I combine landings from trips and record them on one trip ticket? No. Complete one trip ticket per fishing trip. A separate trip ticket is required for each fishing trip. Landings from multiple trips are NOT to be combined and should be recorded on separate trip tickets.
- 3. Are the data confidential? Yes! Trip Ticket data are not considered public record (G.S. 113-170.3). The DMF may compile statistical information in summary form, which does not disclose the identity of any licensee or the source of the information. The DMF can use the data for program administration, enforcement, and determining conservation policies.
- 4. If a fisherman is also a dealer and sells to other dealers, as well as non-dealers, how should his/her catch be recorded? If a fisherman also holds a Seafood Dealer license, trip tickets must be completed at the point of landing (one trip ticket per trip). If the "fisherman/dealer" then sells his catch to another seafood dealer, a trip ticket should already have been completed by him, and the "second" seafood dealer is only required to show a receipt or bill of purchase to verify the purchase of said fish. The "second" dealer does not complete the trip ticket.

There is one exception to this. If a "fisherman/dealer" is catching a species that he doesn't have a category for under his dealer license, then he is required to sell that portion of his catch to a secondary dealer and that secondary dealer will need to fill out a trip ticket for him.

- 5. As a dealer, could I be cited if I do not put the fisherman license numbers on the form even though I filled out the rest of the ticket? Yes! The dealer is responsible for the accuracy of all trip ticket reporting requirements, which includes fisherman license information.
- 6. What information is required on the trip ticket? Fisherman name, a current and valid fisherman license number, a current and valid Commercial Fishing Vessel Registration # (P-number), number of crew, fish dealer #, trip start date, unloading date, number of crab/peeler pots fished, gear(s) used, waterbody fished, amount of catch by species, shrimp species type, heads on/off (shrimp), lease number and other information the DMF deems necessary.

Commonly Asked Questions regarding the Trip Ticket Program:

- 7. What is the deadline for reporting my data? The DMF copies (the pink and yellow copies) of completed trip tickets and a completed green submittal/transaction form for any given month must be received by DMF on or before the 10th of the following month. For example, tickets recorded from January 1st to January 31st are due at DMF by February 10th. If a partial shipment is mailed for any given month, a final shipment to complete the month is still required on or before the 10th of the following month. If no landings occur and no trip tickets are completed for a given month, a submittal/transaction form indicating "0" transactions is still required on or before the 10th of the following month.
- 8. Do I have to report every month even if I am closed certain months out of the year? If you know ahead of time that you will not be buying seafood during certain months of the year, you can let the Trip Ticket Program know by circling those months on a green submittal form. You will not have to report for the months you circled as "seasonally closed". If you should happen to have transactions during a seasonally closed month, complete trip tickets and send them in as usual by the due date. You will have to indicate again on that month's submittal form if you are going to continue to be seasonally closed. Once a dealer submits a trip ticket while seasonally closed, it automatically cancels the "seasonally closed" status and the dealer must return to reporting monthly until seasonally closed months are indicated again.
- 9. If I don't do anything during the month, do I still have to report? Dealers must report to the Trip Ticket Program monthly as long as a current and valid fish dealer license is held, and you have not alerted the Trip Ticket Program that you are seasonally closed by circling closed months on the submittal/transaction form. If no purchases are made in any given month, a green submittal form, indicating "0" trip tickets for the month must be submitted by the due date.
- 10. What happens if I do not report by the due date? Dealers who do not report by the 10th of the following month are in violation of Trip Ticket Program reporting requirements. Commercial Port Agents will call or visit dealers to remind them of their non-compliant status. If unable to contact the dealer, a certified letter will be sent notifying the dealer that trip tickets are overdue. Dealers failing to report after seven days of receiving and signing for the letter are turned over to the Marine Patrol for further action.

Commonly Asked Questions regarding the Trip Ticket Program:

- **11.How long must I keep my copies of the trip tickets?** A dealer must retain his/her copies of trip tickets for a period of no less than three (3) years. [MFC Rule 3I.0114 (a), (1) (2) and (3)].
- **12. How do I record shellfish lease information?** The DMF requires verification of shellfish lease harvest amounts based on reported trip ticket landings. Shellfish leaseholders and shellfish dealers are to ensure that lease numbers are recorded accurately on the #7 Shellfish type trip tickets. If a shellfish transaction originates from more than one lease, dealers are to record the harvest from each lease on a separate trip ticket (one trip ticket per lease) and record the appropriate transaction number.
- 13. Once I have filled out a trip ticket may I cross state lines with the seafood? Yes, once you have completed the trip ticket the seafood may be transported across state lines if the appropriate documentation accompanies the seafood. Appropriate documentation includes but is not limited to dealer receipts, and must account for all seafood being transported.
- **14. Do I, as the dealer, have to fill out the trip ticket at the point of landing, or can my employee or someone else also fill it out?** No, anyone who is designated by the dealer may fill out the trip ticket.
- **15.** Do I still have to fill out a trip ticket if I am given the catch and no money changes hands? Yes, if the catch is landed by a licensed fisherman and then given to or purchased by a licensed dealer it must be recorded by said dealer on a trip ticket.
- **16. Can a dealer purchase from a recreational fisherman?** No, recreational fishermen are not allowed to sell their catch.
- 17. If I am only recreationally fishing, do I have to fill out a trip ticket? No, however, all recreational regulations must be followed while recreational fishing. If you are a "fisherman/dealer" and have a license for both, then YES, you must complete a trip ticket for your catch, even if you don't sell it.

Electronic Filing of Trip Ticket Data

Seafood dealers have the option of submitting data electronically instead of using paper trip tickets.

The DMF Trip Ticket Program has a free trip ticket software package that allows seafood dealers to use their computers to submit landings data monthly via the Internet.

The Trip Ticket Software Program automates the process of collecting and reporting information on seafood species as required by DMF. All seafood dealers who average 50,000 pounds of finfish over three consecutive years are required to submit their trip tickets to DMF electronically via the Trip Ticket Software Program. The program also fulfills the requirements for electronic reporting of federally-managed species to the National Marine Fisheries Service (NMFS) – Highly Migratory Species, Northeast, and Southeast Regions. The software is a Microsoft Windows database program using Microsoft Access as the database. It can be run on a single Windows machine or the database can be networked on multiple computers, if desired.

Using the software program to enter and submit trip ticket reports to the DMF has advantages to both the dealer and DMF. Using software instead of paper trip tickets benefits the dealer by:

- reducing the paperwork burden
- reducing paper storage costs and space
- offers the ability to print summary reports for bookkeeping records.

Providing DMF with electronic files reduces our data entry costs and allows for access to the data much sooner. Using certain versions of the software will also allow dealers to submit the same records to the NMFS if the dealer is also federally permitted. Using the software does not, however, reduce the obligation of all licensed dealers to meet the reporting requirements of the Trip Ticket Program.

The Trip Ticket software program accomplishes the following:

- Completely replaces the paper ticket system
- Collects all information required by the state
- Collects all information required by the NMFS NE & SE Region
- Sends information to the state and NMFS electronically
- Tracks all monies owed and paid to fisherman (this information is not submitted to DMF)
- Tracks deductions (this information is not submitted to DMF)
- Generates various reports/receipts

Electronic Filing of Trip Ticket Data

 Allows default data to be entered automatically (i.e., remembering license numbers)

Dealers using the software to report their landings must follow the same reporting requirements as those reporting with paper trip tickets.

- It is the seafood dealer's responsibility to provide DMF with the required information described in the current Trip Ticket User Manual.
- Data must be entered at the time and place of landing (not at the end of the day or week).
- Dealers must adhere to G.S. 113-169.3, G.S. 113-168.2, G.S. 113-170.3, G.S. 113-136, and MFC Rule 15A NCAC 3I .0101 in the North Carolina Fisheries Rules for Coastal Waters.
- Unreadable electronic data or data not in the required format will be given the same response by DMF as missing, damaged, or unreadable paper trip tickets. It is the dealer's responsibility to ensure that all data are transmitted to DMF accurately.
- Trip Ticket data in electronic format are due in the Morehead City Office by the 10th
 of the following month or shorter intervals if required.
- Print-outs of trip ticket data must be readily available for inspection by Marine Patrol. The software can print paper trip tickets as well as summary reports.
- Dealers must have a method for backing up files in case of equipment failure.

For more information on how you can obtain the software program for reporting electronically, please call the Trip Ticket Office at (800) 682-2632 or (252) 726-7021.

Commercial Port Agents

Your contact for help regarding the Trip Ticket Program

Commercial Port Agents serve as liaisons between the Division of Marine Fisheries and NC Fish Dealers. For instructions or answers to questions regarding the Trip Ticket Program, or if you need trip ticket supplies, please contact the port agent that covers your county (see below).

MARTY BRILL – Manteo DMF Office

Martin.Brill@ncdenr.gov

Counties covered: Dare County and Ocracoke, NC

Phone: 252-473-2158 Fax: 252-473-1606

CHRIS KELLY – Elizabeth City DMF Office

Chris.Kelly@ncdenr.gov

Counties covered: Bertie, Camden, Chowan, Currituck, Gates, Granville, Halifax, Hertford, Martin, Pasquotank, Perquimans, Rockingham, Stokes, Tyrrell, Washington, and Vance counties.

Phone: 800-338-7805 or 252-264-3911

Fax: 252-264-3723

JON ANGLEMYER – Washington Regional Office

Jon.Anglemyer@ncdenr.gov

Counties covered: Alamance, Alexander, Beaufort, Caldwell, Catawba, Craven, Davidson, Davie, Duplin, Durham, Edgecombe, Forsythe, Franklin, Greene, Guilford, Harnett, Hyde, Iredell, Johnston, Jones, Lee, Lenoir, Moore, Nash, Onslow, Orange, Person, Pitt, Randolph, Wayne, Wilkes, Wilson, and Wake Counties

Phone: 800-338-7804 or 252-948-3881 Ext. 3881

Fax: 252-946-3967

CHUCK DAVIS – Morehead City Division Headquarters

Chuck.Davis@ncdenr.gov

Counties covered: Carteret and Pamlico Counties

Phone: 252-808-8029, 800-682-2632, or 252-726-7021

Fax: 252-726-3903

TYLER MCGUIRE – Wilmington Regional Office

Tyler.McGuire@ncdenr.gov

Counties covered: Bladen, Brunswick, Columbus, Cumberland, Gaston, Mecklenburg, New Hanover, Pender, Robeson, Rowan, Sampson, Scotland, Union, and Watauga Counties

Phone: 800-248-4536 Ext. 7216 or 910-796-7216

Fax: 910-350-2018