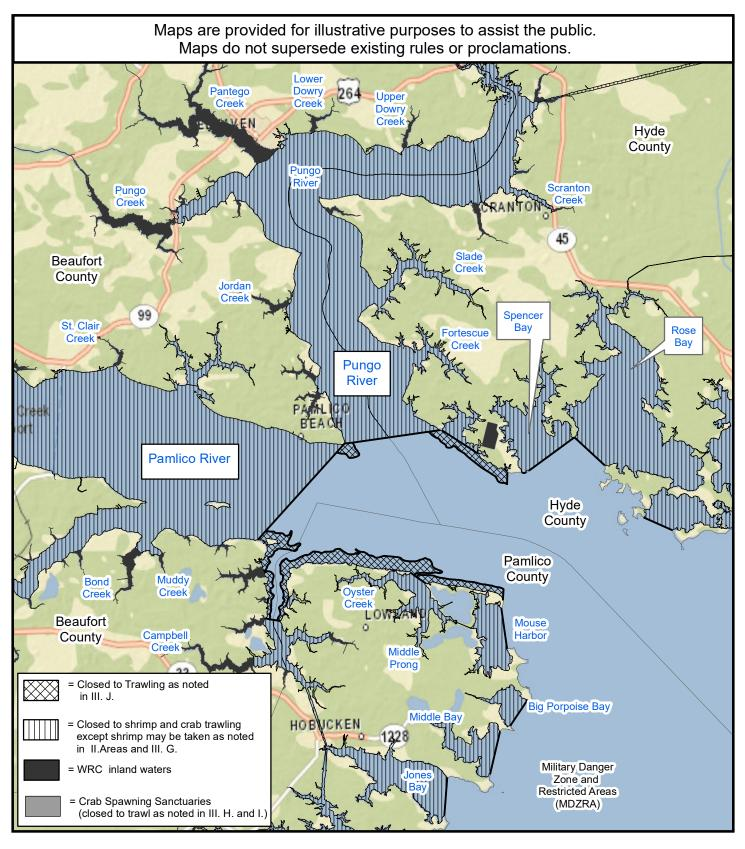




Map 1



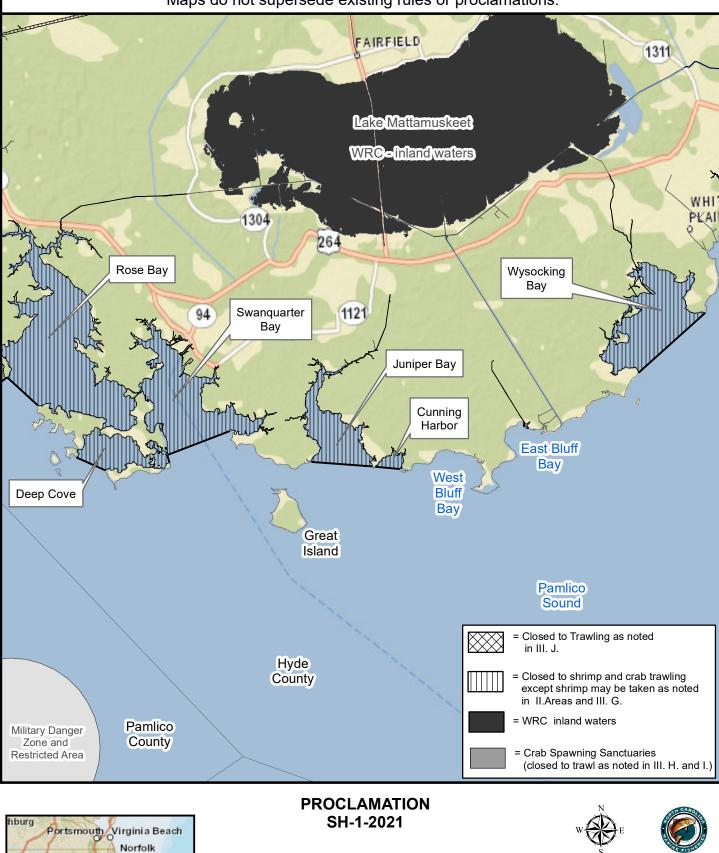




Map 2



Maps are provided for illustrative purposes to assist the public. Maps do not supersede existing rules or proclamations.



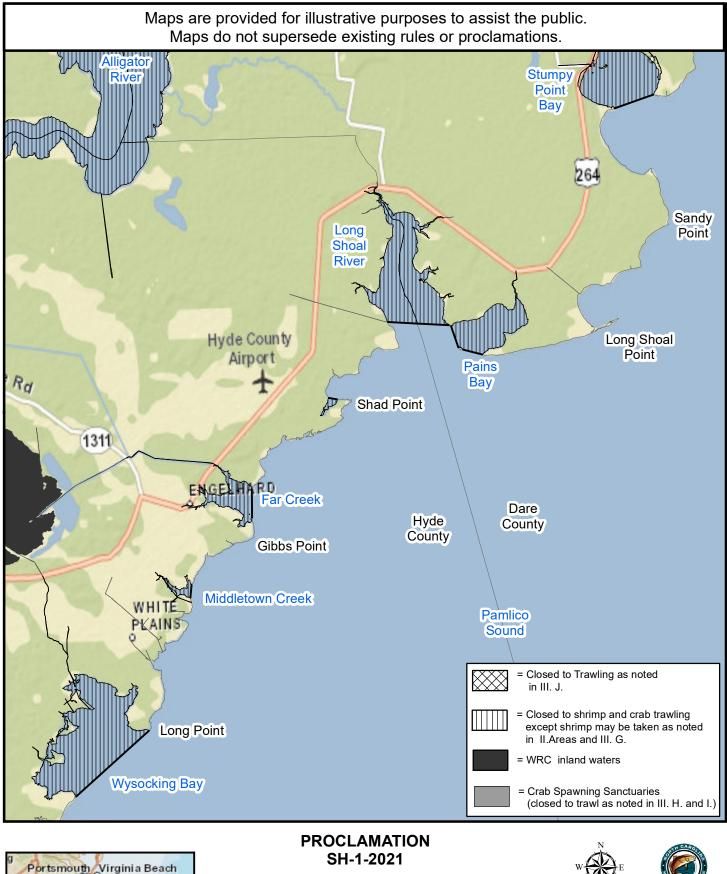
Map 3

urham

ORTH

ROLINA Jacksonville



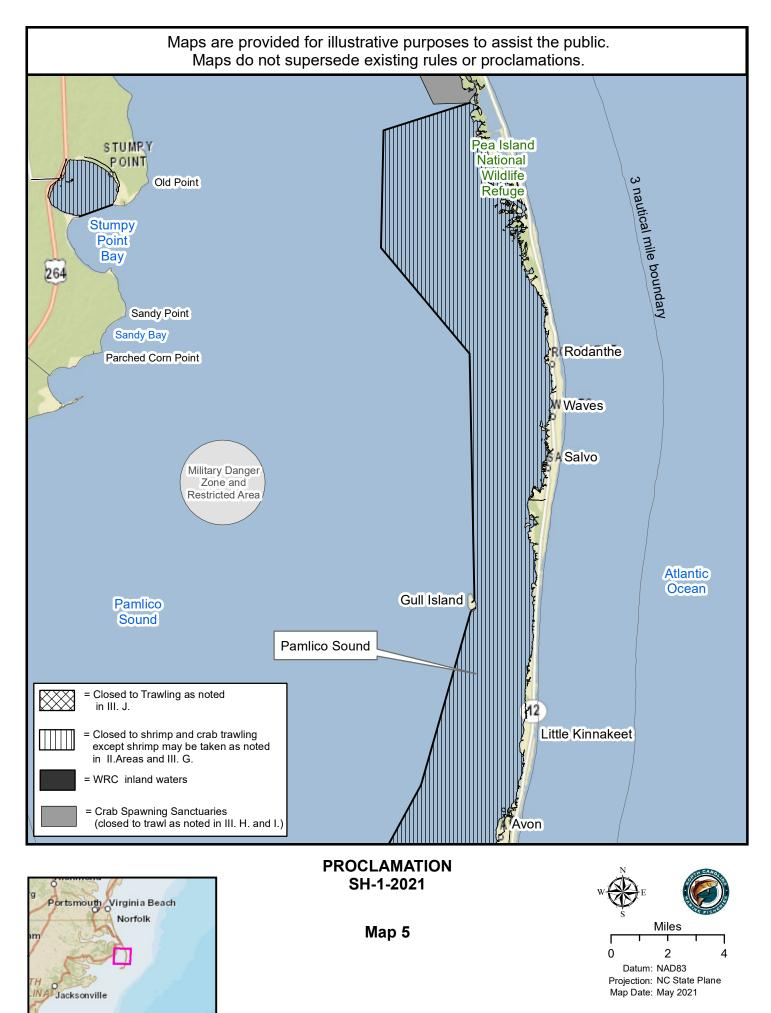


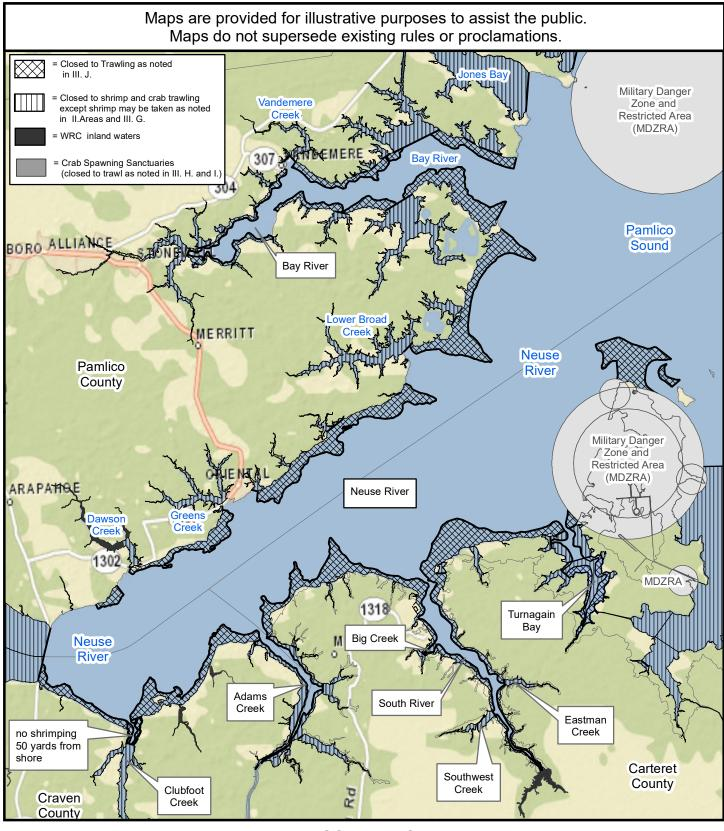
Map 4

Norfolk

NA Jacksonville



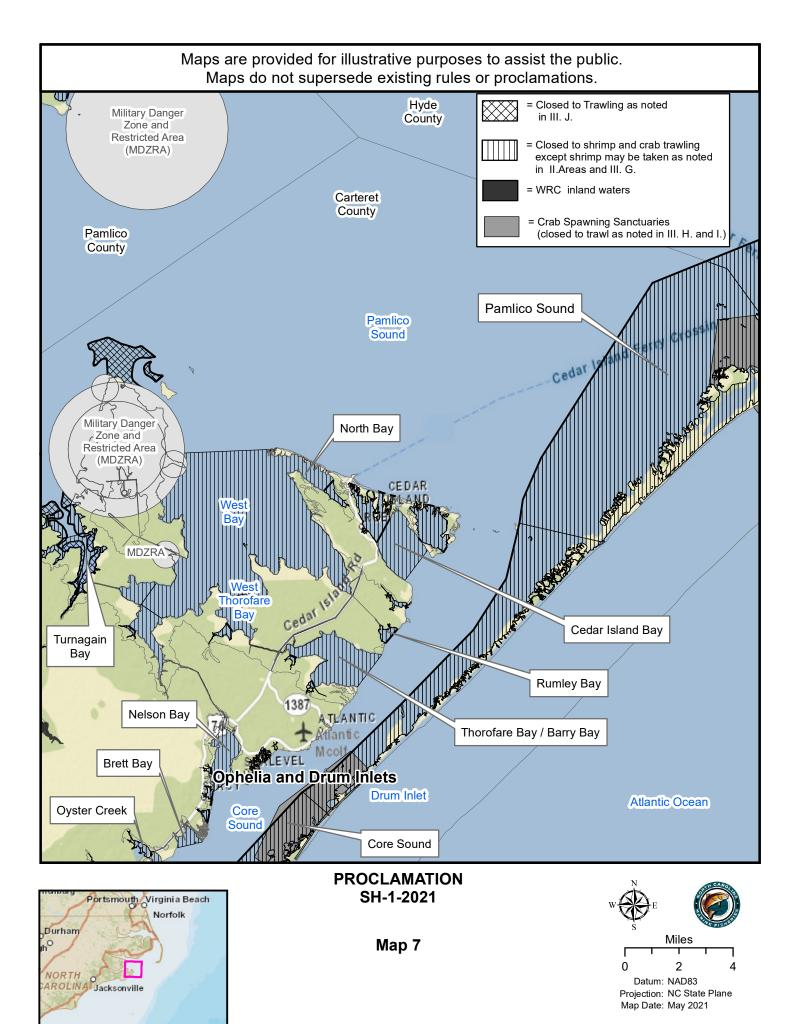


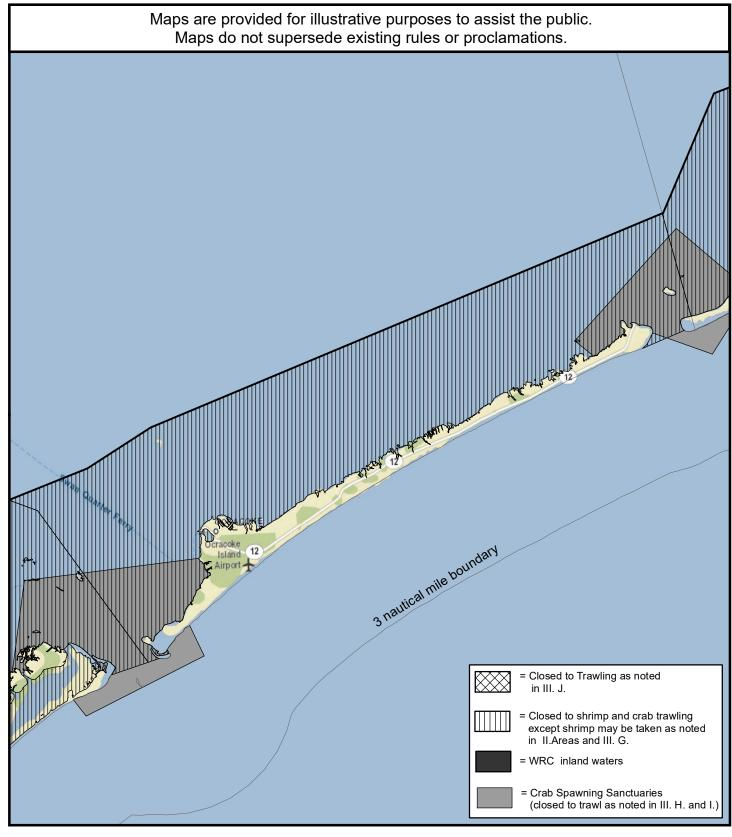




Map 6



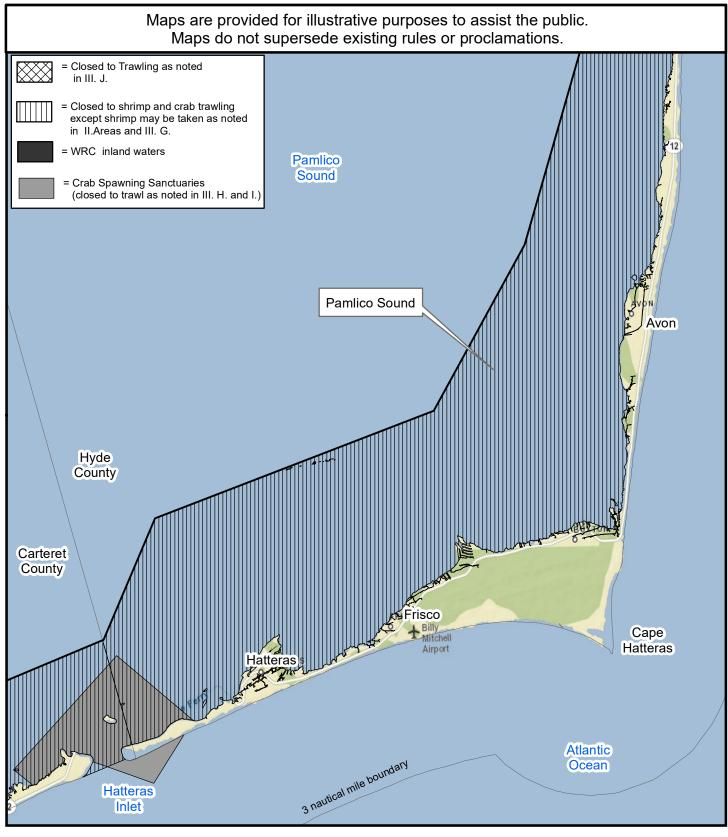






Map 8



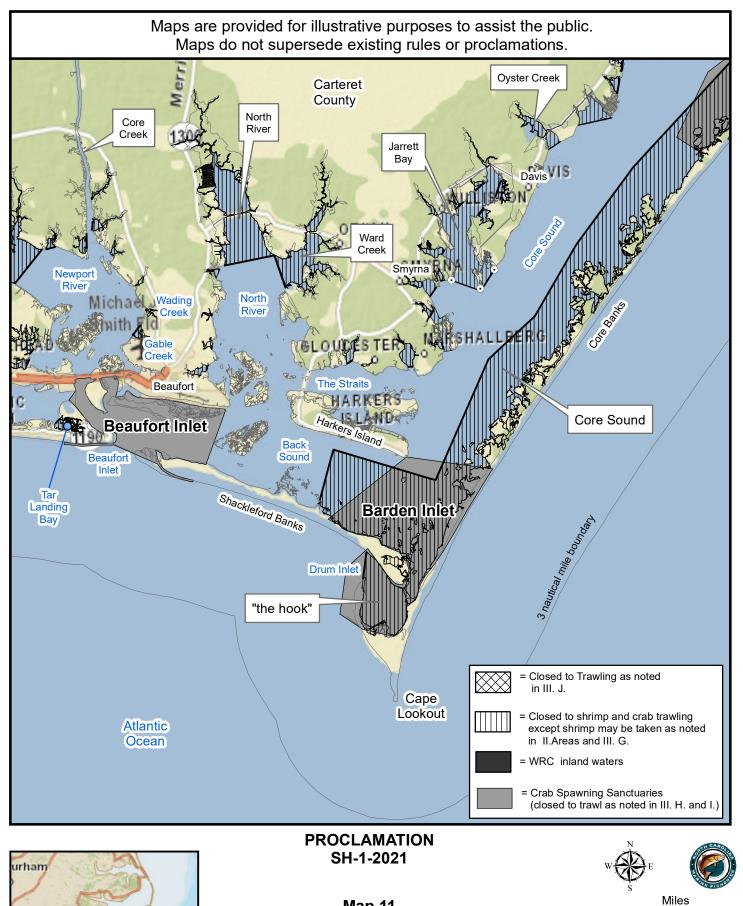




Map 9

N S S Miles Miles 0 1.5 3 Datum: NAD83 Projection: NC State Plane Map Date: May 2021





Map 11

ORTH

ROLINA Jacksonville

0 2 Datum: NAD83 Projection: NC State Plane Map Date: May 2021

Δ