

## Increasing the Use of Living Shorelines to Protect and Restore Coastal Wetland Habitat in North Carolina

Coastal Habitat Protection Plan Wetland Workshops: Coastal Wetland Restoration and Living Shorelines

August 26, 2020

Lexia M. Weaver, Ph.D., Coastal Scientist and Central Regional Manager



North Carolina Coastal Federation Working Together for a Healthy Coast

# North Carolina Coastal Federation Working Together for a Healthy Coast

- Collaborate and engage people from all walks of life to protect and restore coastal water quality and habitat throughout the North Carolina coast
- Member supported organization founded in 1982
- 30 staff and 30 board members
- Cover North Carolina's 20 coastal counties
- Offices in Wanchese, Ocean and Wrightsville Beach, NC





# North Carolina Coastal Federation What We Work For – Our Goals

- Clean coastal waters that support fishing and swimming
- Living shorelines that reduce soundside erosion and provide habitat
- Thriving oysters that support the coastal environment and economy
- Effective coastal management
  that protects our coast
- A coast that is free of marine debris





## **Living Shorelines**













**Before Planting** 

After 1 Year





### **Before Planting**



After 3 years



**Before Planting** 







North Carolina Coastal Federation Working Together for a Healthy Coast

### Bogue Sound, Pine Knoll Shores, NC



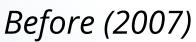
Before (2007)

After 9 Years (2016)



### Bogue Sound, Pine Knoll Shores







After 9 Years (2016)



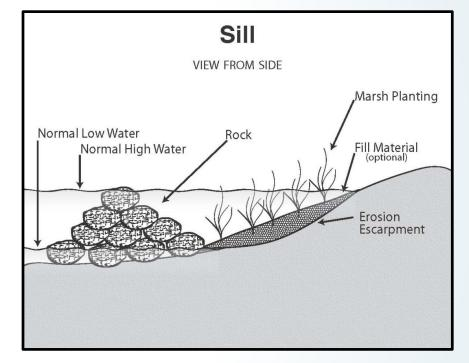
# **Benefits of Living Shorelines**

- Natural alternative to the traditionally used hard shoreline stabilization methods
- Attenuate waves and reduce shoreline erosion
- Restore and protect valuable fishery habitat (coastal wetland marsh and oyster reefs)
- Improve water quality
- Resilient and outperform bulkheads through storms
- Increase property value
- Less expensive than bulkheads



# Living Shoreline Design Considerations

- Wave energy
- Fetch
- Predominant wind direction
- Water depths
- Proximity to navigation channels
- Shoreline orientation
- Extent of erosion
- Slope
- Natural abundance of oysters
- Cost
- Property owner preference





# **Living Shoreline Materials**

#### **Oyster Shell Bags**



#### Oyster Catcher<sup>™</sup>



#### Granite/Concrete/Marl



#### Atlantic ReefMaker EcoSystems



#### **Oyster Domes/Reef Balls**



#### **Oyster Castles**





North Carolina Coastal Federation Working Together for a Healthy Coast

### Living Shoreline Materials Testing Alternatives to Traditional Mesh Bags

















# **Storm Resiliency of Living Shorelines**





North Carolina Coastal Federation Working Together for a Healthy Coast

Provided by Dr. Rachel Gittman

# **Living Shoreline Maintenance**

- Bulkheads often require costly repairs and replacement
- Living shorelines require minimal to no maintenance
  - Salt marsh is restored in 1-3 years
- Fared extremely well after Hurricane Florence
  - Salt marsh plants and rock sills were not affected by the storm
  - Oyster shell bags also remained in place



### **Post-Hurricane Florence**



### Promoting and Increasing Living Shoreline Use through Implementation


#### **Private Property**



#### Community



#### County



Local Government



State



### Promoting and Increasing Living Shoreline Use through Implementation

### National and International Case Study: US-Netherlands Infrastructure Resilience Collaboration



### Promoting and Increasing Living Shoreline Use through Community Engagement



Hands on Education and Restoration







Living Shoreline Open Houses

### Promoting and Increasing Living Shoreline Use through Engineers and Contractor Training



### Promoting and Increasing Living Shoreline Use through Education and Outreach



# Promoting and Increasing Living Shoreline Use through Partnerships

- Students
- Community
- Waterfront Property Owners
- Businesses
- Marine Contractors
- Engineers
- Developers
- Universities and Colleges
- Local, State and Federal Agencies
- Other Non-profit Organizations





### Promoting and Increasing Living Shoreline Use through Funding

- N.C. Division of Soil and Water Conservation's Community Conservation Assistance Program
- N.C. Clean Water Management Trust Fund
- N.C. Division of Water Resources
- National Oceanic and Atmospheric Administration
- National Fish and Wildlife Foundation
- USDA Natural Resources Conservation Service
- Southeast Aquatic Resources Partnership
- Atlantic Coastal Fish Habitat Partnership
- Grady White Boats
- TogetherGreen

















# **Living Shoreline Permitting**

- Salt marsh planting alone: no permit required
- Marsh sill and marsh-toe revetment: Coastal Area Management Act (CAMA) General Permit
  - \$200 fee
  - Project location map and designs
  - Adjacent property owner signatures
  - Valid for 120 days
- CAMA Major Development Permit
  - \$400 fee
  - Additional application materials
  - Reviewed by 13 state and federal agencies
  - Valid for 3 years



Needs for Increasing the Use of Living Shorelines in the Future

- Strong promotion of living shorelines by regulatory and resource agencies
- Projects should be expected to conduct an alternative's analysis to identify most effective shoreline stabilization method
- Financial incentive programs
- Grant opportunities for communities
- Short-term construction insurance
- Awareness and adoption of living shorelines by the public and marine contractors
- Business programs for marine contractors





# Living Shoreline Strategy

Draft Actions and Benchmarks for the 2021-2025 Oyster Blueprint Update



1 Year After Construction



2 Years After Construction

### Living Shoreline Strategy Workgroup Members

- Jacob Boyd, N.C. DMF
- Bill Cary, Brooke Pierce
- Carolyn Currin, NOAA
- Jenny Davis, NOAA
- Anne Deaton, N.C. DMF
- Rebecca Ellin, N.C. NERR
- Devon Eulie, UNCW
- Erin Fleckenstein, NC Coastal Federation
- Rachel Gittman, ECU
- Niels Lindquist, UNC-IMS, Sandbar Oyster Company
- Todd Miller, NC Coastal Federation

- Trish Murphey, APNEP
- Martin Posey, UNCW
- Brandon Puckett, N.C. NERR
- Tony Rodriguez, UNC-IMS
- Brian Silliman, DUML
- Carter Smith, DUML
- Seth Theuerkauf, TNC
- Leslie Vegas, NC Coastal Federation
- Lexia Weaver, NC Coastal Federation
- Curt Weychert, N.C. DMF
- Ted Wilgis, NC Coastal Federation



# Living Shoreline Strategy Overarching Goal

 Expand the use of living shorelines to become the most commonly used stabilization method in estuaries to support wetland and oyster habitats.





# Action 1: Collaborate through the Living Shoreline Steering Committee

- Identify and bring together the multiple efforts focused on promoting the use of living shorelines.
- Provide the leadership necessary to reach the goal for living shorelines within this blueprint (and elsewhere).



The Living Shorelines Action Team (Living Shorelines Steering Committee) is facilitated by both APNEP and the N.C. Coastal Federation. This action team consists of scientists, federal and state agency personnel, and NGOs working together to coordinate education, implementation, research, and monitoring of living shorelines in North Carolina. The <u>Living Shoreline Working</u> <u>Strategy</u>(2) provides guidance to the Action Team.



# Action 2: Implement living shorelines to continue to demonstrate their benefits to wetlands, oysters and soundfront property owners.

- Build at least three miles of living shorelines on public and private lands where wetlands and oysters grow by 2025.
- Continue to site and design living shorelines based on research to date and lessons learned from decades of intertidal wetland and oyster restoration in North Carolina and elsewhere to promote wetland and oyster growth and development, as well as support other ecosystem functions and services.
- Devise and implement a communication and education strategy around each project to publicize benefits to gain more public and agency demand for these projects.
- Engage volunteers and contractors in building living shorelines to help increase public awareness of their benefits.
- Document the success of living shoreline projects each year (new and old) including their wetland enhancement and oyster recruitment potential, cost-benefits and resilience compared to other types of shoreline stabilization.

# Action 3: Increase the use of living shorelines instead of bulkheads.

- Quantify the extent of living shorelines implemented to date that also serve as wetland and oyster habitat.
- Increase the percentage of living shorelines permitted for shoreline stabilization along shorelines that support wetland and oyster growth by 15 percent a year. The more living shorelines, the more wetlands and oysters in the water.
- Track the number and type of shoreline stabilization projects authorized each year.
- Educate marine contractors, engineers, consultants and regulators through technical trainings to encourage the use of living shorelines. Conduct three regional 2-day trainings for marine contractors, consultants, engineers, agency staff, beginning in Wilmington in February 2021.
- Conduct living shoreline consultations with five marine contractors per year.





North Carolina Coastal Federation Working Together for a Healthy Coast Action 4: Create and promote consumer demand for living shorelines by property owners with a special focus on shorelines that support wetland and oyster growth.

- Educate waterfront property owners, realtors, homeowners associations (Community Association Management Services), local governments and the general public on the value and benefits of living shorelines.
- Develop educational outreach materials (electronic and printed) to be distributed to these audiences.
- Conduct one on one living shoreline consultations with 50 waterfront property owners per year.
- Market the use of living shorelines by property managers and owners at three outreach events in three regions of the coast.



### Action 5: Protect regulated and permitted living shorelines that grow harvestable oysters.

- Explore the protection of oyster shell bag and Oyster Catcher<sup>™</sup> living shorelines in the next update to the N.C. Coastal Habitat
   Protection Plan (CHPP).
- Experiment with the use of stronger bags or other sill materials that would not be damaged if oysters are harvested from them.









North Carolina Coastal Federation Working Together for a Healthy Coast Action 6: Test alternative living shoreline construction materials and methods that increase wetland habitat and oyster recruitment.

- Test non-plastic, alternative materials for living shoreline construction at five demonstration project sites.
- Monitor and report the performance of alternative materials.













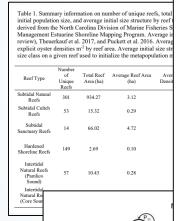


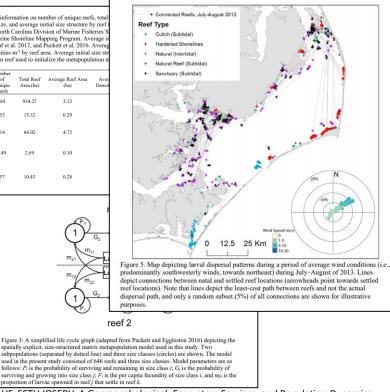


North Carolina Coastal Federation Working Together for a Healthy Coast


### Action 7: Summarize living shoreline research accomplishments and major findings to date related to wetlands and oysters.

Provide information on how to site and ٠ design living shorelines to promote wetlands and oysters based on research to date.





THEUERKAUF, SETH JOSEPH. A Geomorphological, Ecosystem Services, and Population Dynamics Approach to Oyster Restoration and Management. (Under the direction of Dr. David Eggleston).



Action 8: Identify and answer living shoreline research questions and gaps as they pertain to wetlands and oysters.

- Continue quantifying the role of living shorelines in supporting wetlands and oyster populations.
- Document the degree to which living shorelines using wetlands and oysters can adjust to sea level rise.
- Research the nutrient (nitrogen, phosphorus) reduction benefits provided by living shorelines and use that information to provide incentives for living shoreline projects if warranted.
- Determine why is oyster recruitment on living shoreline materials more abundant on the seaward edge of the sill. How can they be designed differently to increase oyster recruitment?
- On average, how many oysters per ft. can be generated from a living shoreline? On average, how much water can be filtered by oysters on a living shoreline per ft. or other unit?



### Action 9: Qualify living shorelines for mitigation credits.

- Determine if living shoreline projects can be built to qualify for salt marsh (\$560,000 an acre value) or nutrient mitigation credits.
- Issue formal policy recommendations.
- Inform mitigation bankers about this opportunity.

statewide Stream & Wetland ILF Program Rates for Standard Service Areas		
Service Area	Mitigation Type	DMS Rate Per Credit (Effective through 6/30/2020)
Statewide Standard	Stream	\$525.65
Statewide Standard	Freshwater Wetlands (Riparian and Non Riparian)	\$52,273.99
Statewide Standard	Coastal Wetlands	\$560,000.00





North Carolina Coastal Federation Working Together for a Healthy Coast

(https://deq.nc.gov/about/divisions/mitigation-services/dms-customers/fee-schedules





### North Carolina Coastal Federation Working Together for a Healthy Coast

#### Northeast Regional Office

637 Harbor Road, P.O. Box 276 Wanchese, NC 27981 252-473-1607

#### Headquarters & Central Regional Office

3609 N.C. 24 Newport, NC 28570 252-393-8185

#### Southeast Regional Office

309 W. Salisbury Street Wrightsville Beach, NC 28480 910-509-2838

### www.nccoast.org