

North Carolina Department of Environment and Natural Resources

Pat McCrory Governor John E. Skvarla, III Secretary

October 1, 2013

MEMORANDUM

TO: ENVIRONMENTAL REVIEW COMMISSION

The Honorable Brent Jackson, Chair The Honorable Ruth Samuelson, Co-Chair The Honorable Mike Hager, Co-Chair

FROM: Neal Robbins, Director of Legislative Affairs

SUBJECT: 2013 Evaluation of effectiveness of Brownfields Property Reuse Act.

DATE: October 1, 2013

Pursuant to G.S. 130A-310.40, The Department shall prepare and submit to the Environmental Review Commission an evaluation of the effectiveness of the Brownfields Property Reuse Act in facilitating the remediation and reuse of existing industrial and commercial properties. Please consider the attached as the formal submission of this report. If you have any questions or need additional information, please contact me by phone at (919) 707-8618 or via e-mail at neal.robbins@ncdenr.gov.

cc: Mitch Gillespie, Assistant Secretary for Environment, NCDENR Dexter Matthews, Director, DWM, NCDENR Linda Culpepper Deputy Director, DWM, NCDENR



Annual Report to the North Carolina General Assembly

The Brownfields Program

Division of Waste Management

October 2013



North Carolina Brownfields Program www.ncbrownfields.org

Department of Environment and Natural Resources

Pat McCrory Governor

John E. Skvarla, III
Secretary
N. C. Department of Environment and Natural Resources

Dexter R. Matthews
Director
Division of Waste Management

DENR Division of Waste Management 1646 Mail Service Center Raleigh, NC 27699-1646 (919) 508-8420



Executive Summary

This report to the General Assembly is required by the Brownfields Property Reuse Act (BPRA) of 1997 (G.S. 130-310.30 *et seq.*) and describes the activities and status of the Division of Waste Management's Brownfields Program (Program) for the period from Oct. 1, 2012 through Sept. 30, 2013 [Federal Fiscal Year 2013]. The N.C. Department of Environment and Natural Resources (DENR) is pleased to report continued success in the state's efforts to revitalize and safely reuse brownfields properties through the Division of Waste Management's Brownfields Program and its partnership with the Environmental Protection Agency (EPA).

Program Output

For the annual reporting period, the Program produced 41 brownfields agreements, exceeding its highest annual output of brownfields agreements since inception. This gain in productivity is attributable to the Program's efforts to streamline the processing of agreements, relying more heavily on an increasingly experienced project management staff in the agreement drafting and negotiation process, thereby allowing reduced involvement of NC DOJ attorneys during agreement negotiation. At the conclusion of this year's reporting period, the total number of completed agreements since program inception is 271.

For the reporting period from Oct. 1, 2012- Sept. 30, 2013 the tracked measures include:

- Program applications received: 66
- Brownfields agreements finalized: 41
- Acres of Brownfields Finalized: 1121
- Estimated committed capital investment for projects entering program: \$1.06 billion

Since the program began, all of the public dollars spent are either federal funds from a cooperative agreement with the EPA or from program fee receipts (The Division of Waste Management receives no state-appropriated funds for the program). With these funds, the program has facilitated \$8.3 billion in estimated private investment in brownfields redevelopments for projects.

Outreach to Local Governments

Working in partnership with local governments and Councils of Government (COG) towards redevelopment projects has led to continued success for those local governments applying for and winning competitive brownfields grants offered by the EPA for the assessment and cleanup of brownfields properties. The successes below show a general recognition that North Carolina not only has significant brownfields redevelopment needs, but that there is a system in place in which an active community of local governments is working in partnership with the state to effectively address brownfields redevelopment. Five North Carolina local governments were awarded a total of \$2.0 million in U.S. EPA brownfields grants in 2013, including Anson

County, the City of Greenville, Piedmont Triad Regional Council, the Town of Robbins, and the City of Wilson.

Program Background

Redevelopment of brownfields properties has become increasingly popular as developers and local governments realize that these properties offer viable opportunities to bring economic growth, public health protection, jobs and quality-of-life benefits to cities and rural areas. Brownfields are abandoned, idled or underused properties where environmental contamination hinders redevelopment due to concerns about environmental liability. The BPRA gives the Division of Waste Management the authority to enter into brownfields agreements with prospective developers who did not cause or contribute to site contamination. The BPRA modifies the environmental liability barrier for prospective developers and motivates them to bring these properties and their hindrances to the Division of Waste Management's attention. The Division of Waste Management partners with the prospective developer to evaluate the possible risks associated with site contamination, and then negotiates a brownfields agreement stipulating the steps necessary to make the site safe for a specific intended reuse. The result is a redevelopment project that fuels economic growth while protecting public health and the environment.

Since brownfields agreements afford prospective developers liability protection for as long as they make and maintain the site safely for its intended reuse, the specter of open-ended financial uncertainty is lifted. This economic shield allows prospective developers to obtain financing previously unavailable for these properties.

Thus, the BPRA allows the Division of Waste Management to distinguish between prospective developers of brownfields properties and the properties' polluters. Instead of mandating that the site be cleaned to current standards, the BPRA requires developers who did not cause or contribute to the contamination to make the site safe for a specifically identified reuse. The program must examine the risks to public health and the environment posed by the site. Then, DENR determines what the prospective developer must do to ensure safe redevelopment. These actions can range from land-use restrictions to cleanup, or a mixture of both. In addition to holding prospective developers accountable to their agreements, DENR reserves the right to enforce against those parties responsible for the original contamination.

The ancillary brownfields property tax incentive for prospective developers allows them to recoup funds spent on assessment and cleanup. The program motivates the market to recycle these sites to productive reuse, while preserving or reducing the use of pristine or undeveloped "greenfields" property. While the environmental benefits are obvious, most redevelopments also create a significant number of jobs and put properties back on the tax rolls. This dual economic-environmental gain benefits the state, local government, and the brownfields developer. In the years since the BPRA was enacted, and as these benefits have become better known, the program's popularity and demand for its services have increased dramatically.

The overall result is a winning scenario for the environment and for economic development. Risk reductions and cleanups are achieved at sites that could have harmed the public or the environment, and prospective developers redevelop abandoned properties that once had little hope for productive reuse. The public benefits of job creation, improved quality of life in the

surrounding neighborhoods, local tax base expansion and contribution to the general fund are other positive impacts. By the end of federal fiscal year 2013 (FFY 2013), an estimated \$8.3 billion in capital investment will have been committed to redevelop abandoned properties that afflict urban and rural landscapes.

The program also supports smart growth and sustainability. Every project that reuses property, whether it is in an urban center or a rural area, preserves green space. Often it also reduces suburban sprawl and supports sustainable urban development. The 270 properties that have received completed agreements are estimated to represent 3,844 acres. This is, in effect, acreage that is being recycled into reuse, sparing more pristine lands from development and risk for future contamination.

Figure 1 (below) summarizes the steps involved in obtaining a brownfields agreement.

Figure 1. Summary of the Brownfield Process

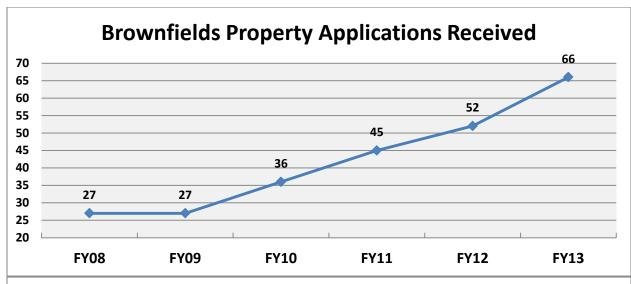
- Step 1 A prospective developer (PD) submits a Brownfields Property Application to the Division of Waste Management outlining a brownfields site it desires to buy or sell for the purposes of redevelopment, and for which it needs liability protection. The Division of Waste Management determines if the PD, the subject property and the proposed redevelopment project are eligible under the BPRA statute. PD pays initial \$2,000 fee at the time its project is deemed eligible by the Division of Waste Management.
- Step 2 The Division of Waste Management reviews existing site data to determine the risk posed by contamination at the site. If the data are insufficient to evaluate such risk, the Division of Waste Management advises the PD on further site assessment to gather the necessary data.
- Step 3 The Division of Waste Management determines what actions are necessary to make the site suitable for the PD's intended reuse and includes these actions in a draft brownfields agreement. The PD and the Division of Waste Management negotiate the provisions of the draft brownfields agreement and other required statutory documents.
- Step 4 A public notice of the brownfields agreement is published, with a 30-day public comment period.
- Step 5 The brownfields agreement is finalized after any public comments are considered and incorporated. Prior to the execution of the finalized brownfields agreement, the PD pays the secondary fee negotiated in the agreement, and the agreement is executed and recorded at the County Register of Deeds.
- Step 6 -The PD completes any site safemaking actions required under the agreement, thereby triggering the agreement's liability protections in the form of a covenant not-to-sue. The liability protection allows the flow of lender financing that facilitates redevelopment.
- Step 7 Upon completion of the brownfields property improvements, the property owner is eligible for the brownfields property tax incentive, which reduces its property taxes for a five-year period.

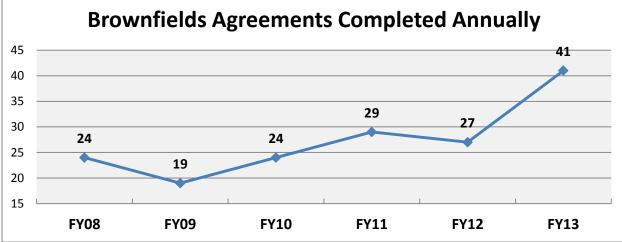
Program Status

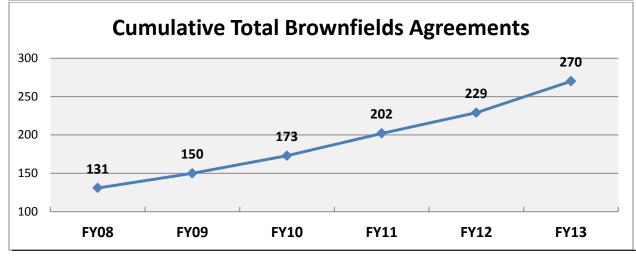
During FFY 2013, the program received 64 applications for projects seeking entry into the program. This compares favorably to the 52 applications received in FFY 2013 and continues a general increasing trend from the recessionary depths of 2008 and 2009. During FFY 2013, the program completed 41 brownfields agreements. Table 2 below shows the trends in some program measurables over the last several years.

The program is preparing to receive its ninth year of funding from the EPA under its State Response Program Cooperative Agreement, authorized under the federal brownfields act. This federal funding provides a total of 9.17 full-time equivalents (FTEs) to the Division of Waste Management, with 8.67 positions currently filled, seven FTEs to the Brownfields Program and 1.67 FTEs to the Inactive Hazardous Sites Program. For the Brownfields Program, this federal grant funds a core of three project managers in Raleigh and three regionally located project managers: one each in Asheville, Charlotte, and Wilmington. In recent years, the U. S. EPA has decreased this type of funding for all states, including North Carolina. The Program has been able to respond to these federal funding cuts by increasing fee funding in order to maintain capacity. In fact, this year the Program was able to hire a temporary technical staff position in addition to maintaining its 11 permanent FTEs. Fee funding now supports five positions and U. S. EPA federal grant funds support the remaining positions.

Figure 2. Brownfields Program Trends







Outreach and Education

Prospective Developers and Lenders

Participation in the program by prospective developers is voluntary and is largely market-driven in that prospective developers bring their redevelopment projects to the program in order to break liability barriers for financing. One of the goals of the program is to educate the development community, lenders and local governments regarding the program's existence and usefulness as a tool for private and public redevelopment stakeholders. Efforts to increase awareness of the program continue to bring new redevelopment opportunities and their attendant public benefits into the program. By every measure, the program has been successful in its mission of becoming an effective liability protection tool that can be relied upon by lenders in making project financing decisions, thereby facilitating financing of redevelopment projects on environmentally impacted property. These measures include the increasing number of applicants into the program and the frequency with which lenders are requiring brownfields agreements as part of lending decisions. Lender trust in the program can be seen in cases such as a brownfields agreement completed this year with a major bank as the prospective developer, facilitating the development of a bank branch on abandoned property.

Local Governments

One of the other measures for this effort is the Program's outreach efforts that support local governments as they apply for competitive U.S. EPA brownfields grants. These grants can provide local government with funds for further facilitating redevelopment of brownfields properties.

Local governments in this state continue to have great success in competing for EPA brownfields grant funds to local governments. The U.S. EPA awarded approximately \$62 million in competitive brownfields grants to local governments in FFY 2013 (down from \$70 million in FFY 2012). Of the \$62 million in grants awarded nationally, North Carolina local governments were awarded \$2 million (up from \$1.6 million in FFY 2012).

The 2013 grantees were Anson County (\$400,000), City of Greenville (\$400,000), Piedmont Triad Regional Council (\$600,000), Town of Robbins (\$400,000), and the City of Wilson (\$200,000). Brownfields Program staff met with these local governments at the Regional Grantee Meeting at EPA Region 4 headquarters in Atlanta Sept. 4-5, 2013 in order to continue to support their efforts as they use these grant funds towards brownfields redevelopments in their local areas. After these grants are awarded by the U.S. EPA, the Program works with the local government grantees to educate their local brownfields stakeholders such has lenders, real estate professionals, businesses and developers about the ways in which a brownfields agreement can define their environmental liability and facilitate their redevelopment. While such a grant is not necessary to gain a brownfields agreement under the program, it does provide a source of funding for assessment and/or cleanup for the local stakeholders. This can help kick start projects that are within the jurisdiction of the awardee. The Division of Waste Management's Brownfields Program will also work with the grantees as they develop plans for utilizing the grants, review sampling and analysis plans, and work directly with any local prospective developers who need brownfields agreements to facilitate their redevelopment projects.

Table 1 shows the brownfields grants awarded to local governments in North Carolina since program inception. These grants have been used to assess and remediate numerous brownfields projects across the state. The U.S. EPA brownfields grant program has truly had statewide reach as 41 local government entities have been awarded 70 separate grants. These grants range in value from \$200,000 for assessment, cleanup, and job training grants to \$1,000,000 for revolving loan fund grants. Funds awarded can be used for various aspects of brownfields redevelopment depending on the type of grant awarded.

The outcomes of local brownfields activities are impressive. They serve to strengthen overall interest in brownfields redevelopment statewide and spark interest from developers seeking brownfields agreements from the Division of Waste Management. These grant funds dovetail with the DENR's efforts to support brownfields redevelopment, because the EPA continues to strongly recommend to these grantees that they seek entry into the Division of Waste Management's Brownfields Program to best use their grant funds. In this way, DENR's efforts are truly in coordination with those of EPA at the federal level and with government redevelopment teams at the local level.

Table 1. Local Governments Awarded U.S. EPA Brownfield Grants (2013 Awardees bolded below)

Grant Recipient Name	Grant Type	Award Year (FFY)		
Alamance County	Assessment	2008		
Asheville	Assessment	2008		
Burlington Charlotte	Assessment Assessment	1998 1996		
Charlotte	Revolving Loan Fund	1999		
Charlotte	Assessment	2010		
Concord	Assessment	2000		
Concord	Assessment	2003		
Concord	Assessment	2009		
Cooleemee Durham	Assessment Assessment	2012 2006		
Durham	Job Training	2008		
Durham	Assessment	2009		
Durham	Job Training	2010		
Durham	Job Training	2012		
Farmville	Assessment	2003		
Fayetteville Fayetteville	Assessment Assessment, Revolving Loan Fund	2000 2000		
Fletcher, Town of	Cleanup	2005		
Forest City	Cleanup	2006		
Greensboro	Assessment	2003		
Greensboro	Cleanup	2007		
Greensboro	Revolving Loan Fund	2008		
Greensboro Greenville	Assessment	2009		
Greenville	Assessment Assessment	2007 2009		
Greenville	Assessment	2009		
Havelock	Assessment	2012		
Hickory	Assessment	2007		
Hickory	Assessment	2012		
High Point	Assessment	1997		
Hoke County Isothermal Planning and Development Comm.	Assessment Assessment	2008 2008		
Land-of-Sky Regional Council	Assessment	2002		
Land-of-Sky Regional Council	Assessment, Revolving Loan Fund	2004		
Land-of-Sky Regional Council	Assessment	2006		
Land-of-Sky Regional Council	Assessment	2008		
Laurinburg	Assessment	2000		
Laurinburg, City of Navassa	Cleanup Assessment	2004 2006		
New Bern	Assessment	2000		
Pembroke	Assessment	2006		
Piedmont Triad Council of Governments	Assessment	2006		
Raleigh	Assessment	1999		
Raleigh, City of	Revolving Loan Fund	2001		
Raleigh, City of Robeson County	Assessment Assessment	2004 2007		
Rocky Mount	Assessment, Cleanup	2007		
Rocky Mount	Cleanup	2008		
Sanford	Assessment	2007		
Sparta, Town of	Assessment	2006		
Upper Coastal Plain Council	Assessment	2011		
Wayne County Western Piedmont Council of Governments	Assessment Assessment	2010 2005		
Whiteville	Assessment	2010		
Williamston	Assessment	2011		
Wilmington	Assessment	1999		
Wilmington	Assessment	2011		
Wilson	Assessment	2010		
Wilson Winston-Salem	Assessment Assessment	2012 1998		
Winston-Salem Winston-Salem	Revolving Loan Fund	2000		
Winston-Salem	Job Training	2001		
Winston-Salem	Job Training	2005		
Woodfin	Cleanup	2005		
	2013 U.S. EPA Brownfields Grant Awardees			
Anson County	Assessment	2013		
Greenville	Cleanup	2013		
Piedmont Triad Regional Council	Assessment	2013		
Robbins	Assessment	2013		
Wilson	Assessment	2013		

Site Summaries and Inventory

For brief descriptions and status of all brownfields projects in the program as of Sept. 30, 2013, please see the Appendix, beginning on page A-1. It contains information on those projects completed this year, those projects completed since program inception, and those projects that are actively undergoing work towards a brownfields agreement. Some definitions when referring to the tables include:

Finalized brownfields agreements are those projects that have a signed and recorded brownfields agreement (or have completed the public notice phase of the brownfields process and are waiting for the completed agreement to be signed). As of Sept. 30, 2013, the program has finalized a cumulative total of 270 brownfields agreements across the state, 27 of which were completed in the one-year period from Oct. 1, 2012 to Sept. 30, 2013.

Active eligible projects have been deemed eligible for a brownfields agreement under BPRA statutory criteria. These developers represent projects in-progress, working with the Division of Waste Management in some stage of data gathering, analysis or agreement negotiation. As of Sept. 30, 2013, there were 136 active projects. Projects at this stage receive guidance from the Division of Waste Management as the developers gather the additional data needed to ensure protection of public health and the environment. Once research is complete, the Division of Waste Management analyzes the data, drafts and negotiates the terms of the brownfields agreement with the prospective developer, and approves initiation of the statutory 30-day public comment period.

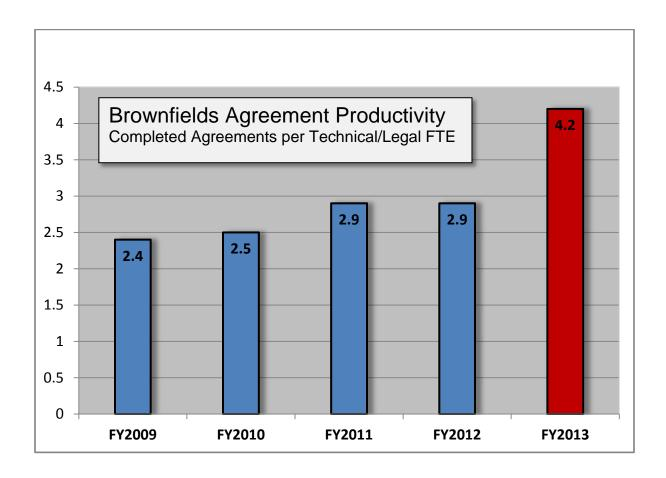
Projects pending eligibility are in the initial stage of the brownfields process as they apply for entry into the program. Sites in this category have yet to meet the requirements under the statute for eligibility for a brownfields agreement. For sites in this category, the program has requested clarification or additional information from prospective developers regarding a site. Normally, developers respond to these requests for clarification, the sites are deemed eligible, and sites then quickly move into the active eligible category. As of Sept. 30, 2013, 20 sites were in this category.

Improving Effectiveness

Program Productivity Increases

The chart below shows a measure of the program's productivity normalized to the number of technical/legal staff that are producing agreements. The result shows a sharp increase in the program's productivity for this year. This is attributed to fully implementing measures to increase productivity, including heavier reliance on ever-more experienced project managers with increasing capabilities to negotiate agreements using/modifying language from previously established templates, without DOJ attorney involvement previously utilized. In fact, of the 41 agreements completed by the program this year, only seven needed significant DOJ attorney involvement in negotiation. The ability of the staff to fully negotiate these agreements to completion independent of DOJ attorney involvement streamlines the process as the DOJ

attorney is no longer in the critical path for all agreements. It also reduces the program's attorney costs (consequently the program now funds just 0.35 attorney FTE, instead of 1.0 FTE).



Leveraging Resources into Private Sector Investment

Another measure the program tracks is committed private investment facilitated by brownfields agreements. The cumulative total private investment facilitated by the program from its inception now stands at over \$8.3 billion, with \$1.06 billion of that being added by projects entering the program this year. Generally, these investments would not have been made in brownfields redevelopment areas and often not made at all without the liability relief afforded by a brownfields agreement. Throughout its existence, the Brownfields Program has provided a high economic development value for the federal funds it uses, and it uses no state funds. Furthermore, the high ratio to which the federal funds have been successfully leveraged into private development dollars for brownfields redevelopment is just one measure of the effectiveness of the BPRA. The economic activity and increased tax base generated by construction of these brownfields projects exceed the public funds expended by many orders of magnitude.

Responding to Continuing Federal Funding Cuts

The U.S. EPA grant funding to states across the nation for brownfields redevelopment programs has been consistently cut over each of the last several years. For our state, federal funding for

the 128(a) State Response Program Grant has been declining over the last several years. Table 2 below shows the history of the U.S. EPA grant funding to the Brownfields Program. Portions of the total grant goes to both the Brownfields Program and the Inactive Hazardous Sites Program.

Table 2. Funding from U.S .EPA State Response Program Grant

Award Year	Award Amount (to Brownfields and Inactive Hazardous Sites Program)	Award Amount Available to the NC Brownfields Program	% Cut
2008	\$1,248,630	~\$1,110,000	
2009	\$1,143,494	~\$1,005,000	9.5
2010	\$916,169	~\$780,000	22.3
2011	\$820,790	~\$705,000	9.6
2012	\$783,066	~\$660,000	5.7
2013	\$762,099	~\$648,000	2.7

In total, over this five-year period, there has been a decline in federal funding to the North Carolina Brownfields Program of more than 40 percent. In order to maintain program capacity despite these funding cuts, and also to meet the statutory requirements of recovering all state costs from the prospective developers, the program increased its fees. In 2007, the program instituted an across-the-board fee increase from \$2,000 to \$5,500 reflecting the true cost of project managers that were federally subsidized through the program's EPA grant.

The program continues to develop the popular Redevelopment Now program option whereby a developer can pay a higher fee and have access to a nearly dedicated project manager and immediate attorney services. This enables a developer to bypass any site queue and reduces the time to completion of a brownfields agreement. Since these particular project managers are without federal subsidy, the fee was a significantly higher \$30,000 as opposed to the normal \$8,000 fee. This program option has been a success, and the Redevelopment Now pilot has become a program option available to all. It has been a popular choice by developers of high-value projects where the cost of carrying financing for the normal queue process far exceeds the fee for a separate project manager. Twelve agreements were finalized under this program this year. In this way, the program has quickened the pace on many such Redevelopment Now projects, reducing the time in the process from the typical 18 months to as little as five-to-six months. In May 2012, the program instituted its second across-the-board fee increase from \$5,500 to \$8,000 per site. As the program's funding has shifted from federal grants to fee receipts, so have the staff FTEs. Today the program stands at seven federally-funded FTEs and five fee-funded FTEs.

Continuing to Develop Innovative Products

The Program has observed that in certain situations there may be an entity owning a brownfields property that, for various reasons, is unable to establish eligibility for a brownfields agreement under the BPRA. Sometimes, the safe redevelopment of these properties would provide a significant public benefit to the local community. To assist in the redevelopment process and to advance the realization of potential public benefits at these types of properties, the Program has developed and implemented a concept it calls "Ready-for-Reuse Brownfields Agreements." These agreements are essentially brownfields agreements developed in advance of

having an identified future prospective developer. The agreement includes all of the safety elements the Division of Waste Management deems necessary (based on data obtained and actions taken voluntarily by the ineligible property owner) but has no entry indicated on the application for the name and signature of a future prospective developer. Such a "Ready-for-Reuse" agreement is expected to prove very useful in marketing the property to potential prospective developers who might be interested in purchasing the property for redevelopment when they know their liability will be limited to the items in the agreement. Two such Ready-for-Reuse Brownfields Agreements have been completed thus far, and one has already facilitated a pending property transfer for a redevelopment project. Two other agreements of this type are in progress. [Note: These agreements are not included in the 41 completed agreements for this year, and won't be included on the completed list until they are signed by a prospective developer.]

Fund Status

The program receives no state appropriation and exists through two funding sources: federal cooperative agreement funds and fee receipts. All of the brownfields fees charged by the program go into the Brownfields Property Reuse Act Implementation Account as authorized under the statute. While the majority of program funding still comes from the federal cooperative agreement, the fee funds are used by the program to supplement the federal cooperative agreement funds and do play a key role in the program's capacity to produce brownfields agreements.

For the state fiscal reporting year from July 1, 2012 through June 30, 2013 the Brownfields Property Reuse Act Implementation Account had a beginning balance of \$363,472, receipts from fees and interest of \$659,317, and disbursements of \$386,124. This yields an ending fund balance of \$636,665. Table 3 below shows the fund status for the last 5 years.

Table 3. Brownfields Property Reuse Act Implementation Account Balances

State Fiscal	Year-End
Year	Fund Balance
2009	\$361,300
2010	\$216,913
2011	\$308,237
2012	\$363,472
2013	\$636,665

The increase in the balance this year is due to a number of factors, including reduced attorney expenditures through the Program's agreement processing reforms, higher revenue from increased program productivity, and the continued success of the Redevelopment Now program option. The Program implemented these changes in order to stabilize its funding in the face of cuts in federal funds and then increase its funding in order to hire the appropriate capacity to meet increased program demand. Achieving program goals in this regard will now allow the hiring of two additional technical positions in 2014 to meet the increasing demand for the program's services. However, if there are deeper than anticipated federal cuts in brownfields

cooperative agreement funds, the program's federally funded positions may also be reduced. Therefore, the goal of increased program capacity, though now achievable, is not yet assured.

Continued fund stability in the future requires a consistent level of interest by developers in the program and relatively flat federal funding. Through the successful implementation of various fee increases and options, the Program stabilized its resources last year, increased them this year, and now plans an increase in program capacity to meet demand.

Further Information

For additional information on the Brownfields Program and how it works, please visit our Website at www.ncbrownfields.org.

APPENDIX

Brownfields Program Site Summaries and Inventory of Projects as of September 30, 2013

The Project Inventory below is divided into three segments as follows:

Projects with finalized brownfields agreements have completed the public notice phase of the brownfields process and either have a signed brownfields agreement in-place or are waiting for the agreement to be executed.

Active eligible projects have been deemed eligible for a brownfields agreement under BPRA statutory criteria. These developers are working with the Division of Waste Management in some stage of data gathering, analysis or agreement negotiation.

Projects pending eligibility are in the initial stage that sites are in as they enter the program. Sites in this category have yet to meet the requirements under the statute for eligibility for a brownfields agreement.

APPENDIX A

BROWNFIELDS PROJECTS COMPLETED (41) October 1, 2012 through September 30, 2013

SITE NAME & ADDRESS	DESCRIPTION	DATE COMPLETE
EDISON PROJECT 305 & 327 South Wilmington Street Raleigh, Wake County PD: Hamilton Merritt, Inc.	The Brownfields Property consists of approximately 2.827 acres and is located at 109 East Davie Street, and at 301, 305, 307, 313 and 343 South Wilmington Street, Raleigh, Wake County, North Carolina. Numerous buildings have occupied the Brownfields Property since at least 1884, the date of the earliest known use map of the site area. The Brownfields Property originally contained a livery, a boarding house and other dwellings. The Property was fully developed by 1958; uses of it and adjacent lots on the same block have included financial institutions, cabinet shop, dry cleaner, chemical company, print shop, laboratory, auto sales and repair, welding shop, gasoline station, tire retreading, furniture repair and sales, agricultural implements sales and clothing manufacturing. Minor contamination exists at the Brownfields Property in soil and groundwater from historic uses. Prospective Developer intends to redevelop the Brownfields Property for mixed residential, hotel, restaurant, retail and/or office use.	10/9/12
CLARK EQUIPMENT, FORMER 2169 Hendersonville Road Asheville, Buncombe County PD: Buncombe County	The Brownfields Property is located at 2169 Hendersonville Road, Asheville, Buncombe County, North Carolina. It comprises 65.37 acres and has been used for residential, power facilities, with most recent use since the 1970's for manufacture and assembly of construction equipment. Existing manufacturing, office and warehouse buildings have been maintained in good condition on the Property. Prospective Developer intends to redevelop the Property for no uses other than manufacturing (defined as the assembly, fabrication or processing of goods or materials), and associated warehousing and distribution activities, with associated offices, a cafeteria, parking, driveways, and facilities for employee sports, exercise and recreation, including locker rooms.	11/13/12

TEXFI INDUSTRIES – FAYETTEVILLE 601 Hoffer Dr. Fayetteville, Cumberland Co. PD: City of Fayetteville	The Brownfields Property is located at 601 Hoffer Drive in Fayetteville, Cumberland County. The property consists of two (2) recombined parcels (0438-96-4009 and 0438-95-1325) comprising approximately 79 acres. The property includes a 218,000-square foot manufacturing building that is in significant disrepair and was most recently used by Texfi Industries for textile production including finishing. The City of Fayetteville plans to redevelop the property for storage of municipal equipment and materials, utility uses, and the extension of the city's greenway trail system, and the potential site for a future combined county and municipal public safety answering point.	11/5/12
FLETCHER OUTPATIENT MEDICAL FACILITY 2765 Hendersonville Road Fletcher, Henderson Co. PD: Mission Health, Inc.	The Brownfields Property is located at 2765 Hendersonville Road, Fletcher, Henderson County, North Carolina. It comprises 9.59 acres, it was the site of a former tractor trailer training facility and more recently auto repair, service and detailing operations. Prospective Developer had the Property's four (4) existing buildings demolished and removed in 2011. Prospective Developer intends to redevelop the Property for no uses other than provision of medical and related supporting services including, but not limited to, surgery, urgent care, physical therapy, physician offices, radiology, pharmacy, administration ,education, food service, open/common space, parking, and associated drives. In the event the Property is no longer used as described in the preceding sentence, the Property may be used for retail, office or light industrial and related supporting services.	11/19/12

WAREHOUSE DISTRICT 110,114,120 S. West Street & 501 W. Morgan Street Raleigh, Wake County PD: Warehouse District Partners, LLC	The Brownfields Property consists of four parcels comprising 2.347 acres and is located in the Warehouse District area in downtown Raleigh, NC. The properties are bounded by West Morgan Street to the North, S. West Street to the East, West Hargett Street to the South and the CSX railroad to the West. Previous uses of the property included a dry cleaning operation, a Coca-Cola bottling plant, a foundry and steel work operation and a gas service station. One property (501 W. Morgan) recently operated a car wash. The remaining properties are vacant, empty warehouses some of which were owned by the Dillon Supply Company prior to the 1980's. The Property's groundwater is primarily contaminated with chlorinated solvents and Polycyclic Aromatic Hydrocarbons at concentrations above the applicable limits. In addition, Polycyclic Aromatic Hydrocarbons and metals have been documented in soil above the residential use screening levels of DENR's Inactive Hazardous Sites Branch. The Prospective Developer intends to reuse the Property for mixed use development and associated automobile parking.	11/27/12
SUN CHEMICAL – CHARLOTTE 1701 Westinghouse Blvd. Charlotte, Mecklenburg County PD: Selwyn Property Group Investments, LLC	The Brownfields Property is located at is 1701 Westinghouse Boulevard, Charlotte, North Carolina and the Mecklenburg County Tax Parcel Identification Number is 20310205. SPG 1701, LLC plans to redevelop said parcel for no uses other than industrial, office, retail and, if DENR issues prior written approval, other commercial uses. The most recent property owner was Sun Chemical Corporation. Groundwater is contaminated on the Brownfields Property due to historical site operations which include ink manufacturing.	12/14/12

EDMUNDS MANUFACTURING 1016 Battleground Avenue Greensboro, Guilford County PD: Carroll Investment Properties, LLC	The Brownfields Property consists of 4.483 acres located at 1016 Battleground Avenue in Greensboro, Guilford County, North Carolina. It was first used in 1919 by A.G. Lassiter & Co. as the site of a steam-powered asphalt plant utilizing coal-fired boilers. Beginning in the early 1940s, the Brownfields Property was owned by Truitt Manufacturing, which conducted metal fabrication activities there including metal cutting, plating, packaging and shipping. Edmunds Manufacturing Co. acquired the Brownfields Property in approximately 1960 and continued metal fabrication operations there until March 2004. On June 29, 2007, Hill Street Holdings, LLC purchased the Brownfields Property and still owns it. The Prospective Developers have committed themselves to redevelop the Brownfields Property for no uses other than office, retail, self-storage, hotel, parking, and landscaping purposes, or other use approved in advance and in writing by DENR.	12/20/12
UNIVERSITY NISSAN US Hwy 421 S Boone, Watauga County PD: University Nissan of Boone, NC, Inc.	The Brownfields Property is located at 135 Innovation Drive, Boone, Watauga County, North Carolina. It comprises 3.18 acres, it was formerly used for agricultural purposes and recreational vehicles, it has been primarily vacant since the 1990's. Prospective Developer intends to redevelop the Property for no uses other than an automobile dealership, service center, offices and, if DENR issues prior written approval, other commercial purposes.	12/19/12

ECUSTA TRACT D 1 Ecusta Road Pisgah Forest, Transylvania County PD: Davidson River Village, LLC	The Brownfields Property is located at 1 Ecusta Road, Brevard, Transylvania County, North Carolina. It comprises 52.31 acres, was a part of an assemblage comprising approximately 527 acres (the "Ecusta Mill"), and has been designated the "Tract D Property." Decades of industrial activity at the Ecusta Mill began with the manufacture of cigarette papers in the late 1930s. The Tract D Property has been carved out as the river portion of the Ecusta Mill, and the acreage borders the Davidson River as well as the northern portion of the Tract E Property, known as the Process Island Landfill. Prospective Developer intends to redevelop the Tract D_Property for greenways, open space, river recreation, river use, agricultural, residential, hotel, retail and office use, the activities set forth in Land Use Restriction 1.k. below, and any other activities approved in writing by DENR in advance. For informational purposes, it is noted that Darin Bright is an Authorized Person of Brownfield Development I LLC, the sole member of Prospective Developer, and has signed this Notice in such capacity. Separate and apart from his position as Authorized Person of Brownfield Development I LLC, Mr. Bright is a Vice President of The Prudential Insurance Company of America, a Member of Brownfield Development I LLC, on behalf of its PRISA II insurance company separate account.	1/22/13
CAROLINA MEDICAL ELECTRONICS 157 Industrial Drive King, Stokes County PD: Dynamic Real Estate Development LL	The Brownfields Property is located at 157 Industrial Drive in King, NC, having tax parcel number 5991-07-2808. The site is comprised of approximately 6.24 acres and was previously used in the manufacture of electronic circuitry for medical devises. Dynamic Real Estate Development, LLC proposes to use the property for industrial purposes.	2/5/13

WEST MORGAN APARTMENTS 919 & 925 W. Morgan Street Raleigh, Wake County PD: West Morgan, LLC	The Brownfields Property is located at located at 927 W. Morgan Street and 910 Tryon Hill Drive (formerly 919 & 925 West Morgan Street & 906 Tryon Hills Drive), Raleigh, Wake County. The property consists of two (2) recombined parcels (1703-29-0807 and 1703-19-8695) comprising approximately 3.5 acres. The property consisted of several vacant or underused commercial or industrial buildings formerly used for mixed residential, commercial, and industrial purposes, including single family dwellings, a bakery (Staudt Bakery & Bell Bakeries), a coal and ice plant (City Ice & Fuel Company), a heating & air conditioning sales and service facility, a metal fabrication facility, and a construction company (Bolton Construction). A former dry cleaning operation was located at the corner of W. Morgan Street and Tryon Hill Drive just east of the property. All former structures at the property were demolished. Two multi-unit residential apartment buildings with associated parking and amenities are under construction at the Property.	2/6/13
REVENTURE WEST Mount Holly Road; Belmead Charlotte, Mecklenburg County PD: ReVenture Park Investments I, LLC	The Brownfields Property is located in Charlotte, Mecklenburg County. The Brownfields Property comprises approximately 329 acres. The Prospective Developer has committed itself to redevelopment of it for no uses other than those described in Land Use Restriction 1, below. The Brownfields Property is bordered to the north by North Carolina Highway 27, beyond which lies the Catawba River; to the south by undeveloped land and Long Creek, beyond which lies undeveloped wooded land; to the east by Long Creek, Belmeade Road and utility rights of way, beyond which lies a mix of agricultural, residential, and light commercial properties; and to the west by industrial properties and the Catawba River, beyond which lies the City of Mount Holly.	3/20/13
2000 HAWKINS STREET 2000 Hawkins Street Charlotte, Mecklenburg Co. PD: Selwyn Property Group Investments, LLC	The Brownfields Property is located at 2000 Hawkins Street in Charlotte, NC, having tax parcel number 12103313. The site is comprised of approximately 1.13 acres and was previously used in the storage and distribution of packaging products as well as for the printing and book binding. 2000 Hawkins, LLC proposes to use the property for industrial, retail, office, and high-density residential purposes.	3/25/13

NORTH TRYON COMMERCIAL 2205-2221 & 2229 N. Tryon St. Charlotte, Mecklenburg Co. PD: MV Tryon II, LLC	The Brownfields Property includes six parcels, comprising approximately 6 acres in Charlotte, Mecklenburg County. MV Tryon II, LLC plans to redevelop for residential, office, industrial, retail and, if DENR issues prior written approval, other commercial uses. The property is currently in use for warehousing. The property is surrounded by land in commercial, retail and residential use. The property is part of a larger redevelopment project in the area, which includes office, retail, residential and industrial use. Soil, groundwater and soil vapor gas on the property are contaminated.	4/9/13
DOLLAR GENERAL KINSTON Corner King & East Streets Kinston, Lenoir Co. PD: Glandon Forest Equity, LLC	The Brownfields Property is located at the southeast corner of King and East Streets in Kinston, Lenoir County, North Carolina and is 1.58 acres in size. The property was the location of Lenoir Oil and Ice Company's Ice Plant until the 1980s. The site has been vacant since at least 1994. Groundwater at the site is contaminated with volatile organic compounds/chlorinated solvents from an unknown source. Prospective Developer intends to redevelop the site for commercial/retail purposes.	4/2/13
800 CHATHAM ROAD 800 Chatham Road Winston-Salem, Forsyth County PD: Chatham Mill Ventures, LLC	The Brownfields Property comprises approximately 6.01 acres located at 800 Chatham Road in Winston-Salem, Forsyth County, North Carolina. Previous industrial activities at the Brownfields Property, including textile manufacturing, have resulted in residual soil and groundwater contamination. Prospective Developer intends to redevelop the Brownfields Property for high-density residential, office and commercial uses.	5/30/13
WEST KINGSTON West Kingston Avenue & Camden Road Charlotte, Mecklenburg County Park Kingston Investors, LLC	The parcels comprise approximately 1.72 acres in Charlotte, Mecklenburg County, North Carolina located on the southern side of South Tryon Street between West Park Avenue and West Kingston Avenue. The parcels are currently vacant. Groundwater contamination exists at the site, from activities occurring on or nearby the property. Park Kingston Investors, LLC intends to construct multi-family apartments on the parcels.	7/2/13

ADAMS-MILLIS FACILITY 400 West English Road High Point, Guilford County PD: Bank of North Carolina	The Brownfields Property is located at 400 West English Road in High Point, Guilford County. The property consists of two (2) parcels 0186837 and 0186838 comprising approximately 2.6 acres. The property includes a former textile plant building and a boiler house that were renovated in 2011. The former textile building at the site currently houses a permanent furniture showroom and restaurant facilities. The former boiler house is used for storage. The former water tower and brick stack remain as part of the historic structures. The remainder of the property is paved and used for parking and driveways.	6/25/13
WSFX – NEW 1926 Oleander Drive Wilmington, New Hanover Co. PD: Gallan Vacation Properties, LLC	The Brownfields Property is located at 1926 Oleander Drive, Wilmington, North Carolina, 28403, New Hanover County, North Carolina (Parcel ID No. R05411-022-003-000). The Property consists of 2.08 acres, and is the former location of the WSFX Television Studio. The Property is currently used as office space. The Prospective Developer plans to redevelop the site for use as commercial/light industrial space.	7/23/13
BEAMAN CORP. 6303 Old 421 Road Liberty, Randolph Co. PD: Pallett Express, Inc	The Brownfields Property comprises 27.04 acres and is located at 6306 Old 421 Road, Liberty, North Carolina. The former Beaman Corporation used the property to manufacture primarily modular buildings and steel canopies from 1966 until 1989. The property usage in the 1970's and 1980's resulted in documented contamination of the groundwater by Tetrachloroethylene (PCE). In late September 2012, American Modular Technologies, ceased with business operations at the property and is currently liquidated. In early 2013, the facility was operating as Kirkman Construction Services, Inc. dba American Modular Technologies. At this time, BCU, LLC is the property owner. The Property's groundwater is primarily contaminated with chlorinated solvents at concentrations above the applicable limits. The Prospective Developer intends to reuse the Property for office and light industrial use.	8/2/13

SOUTH JOHN STREET 714 South John Street Goldsboro, Wayne Co. PD: City of Goldsboro	The Brownfields Property is located at 714 South John Street in Goldsboro, Wayne County, North Carolina and is 5.22 acres in size. The property was the former location of Wayne Agricultural Works which operated a foundry and electroplating facility and General Industries which manufactured tanks and oil/water separators on the site. The property has been unused except for storage since 1996. Groundwater at the site is contaminated with volatile organic compounds, semi-volatile organic compounds and metals from historical operation at the site. Soils at the site are contaminated with semi-volatile organic compounds and metals	8/6/2013
	from historical operations at the site. Prospective Developer intends to redevelop the site for commercial use, open space, parking, and/or expansion of the adjacent cemetery.	
REVENTURE EAST Mount Holly Road Charlotte, Mecklenburg County PD: ReVenture Park Investments I, LLC	The Brownfields Property is located on Belmeade Drive in Charlotte, Mecklenburg County and comprises approximately 305 acres consisting of parcels with tax identification numbers 05306101, 05305103, 05328105, 05306117, 05306118 and 05306119. The Property is primarily undeveloped woodlands or former agricultural lands. A portion of the Property has been used by Charlotte Mecklenburg Utilities to construct, operate and dismantle a pump station and later construct a lift station which remains in operation. A former wastewater effluent canal from the adjacent Clariant Mount Holly East plant transects the southwest portion of the Property. ReVenture Park Investments I, LLC proposes to make no use of the Property other than the following purposes: manufacturing, power production (including thermal energy generation), alternative fuels production, recycling, research and development, environmental education, retail, agriculture, data center use, greenhouses, vocational and training facilities, showroom facilities, wildlife habitat enhancement, composting, utilities, recreation, hotels, land conservation, wastewater treatment and/or management, waste stabilization and management, materials management, warehousing and distribution and, if DENR issues prior written approval, additional commercial uses, as well as all support and maintenance activities associated with each use.	8/12/13

DEAN HARDWOODS – NEW 1 Cowan Street Wilmington, New Hanover County PD: Sawmill Point, LLC	The Brownfields Property is located at 15 Cowan Street in Wilmington, New Hanover County, North Carolina and is 11.07 acres in size. The Property is the former site of Dean Hardwoods, Inc. which operated a sawmill on the property since approximately 1971. The site was developed along the southern property boundary until 1951 with a fertilizer warehouse. A lumber yard was also located on the property until 1910. The property was cleared and graded in 2007 in preparation for mixed-use redevelopment which was not completed. The property has been vacant since 2007. Sawmill Point Investors, LLC intends to redevelop or sell for redevelopment for mixed-use purposes which will likely included residential and commercial uses, with the	8/20/13
EDWARDS PROPERTY 10211-10311 Rozzelle's Ferry Rd. Charlotte, Mecklenburg Co. PD: Anne Edwards	The Brownfields Property is located at10211-10311 Rozzelle's Ferry Road in Charlotte, Mecklenburg County, North Carolina. The property is approximately 2 acres and was the site of former minnow bait ponds. The parcels are surrounded by land in commercial, retail, and residential use. Ms. Edwards intends to sell the property for redevelopment by a third party for retail, office, industrial, gas station, other commercial (if DENR issues prior written approval), parking (in lots and structures), or institutional purposes. Soil and groundwater are contaminated at the property due to past activities which include backfilling the ponds with foundry sand.	8/29/13
VARCO-PRUDEN 1140 West Mountain Street Kernersville, Forsyth County PD: Deere-Hitachi Construction Machinery Corporation	The Brownfields Property is located at 1140 West Mountain Street in Kernersville, Forsyth County, North Carolina and comprises approximately 30 acres on which is present a 167,000 square foot building and a small storage building. The Property was previously used primarily for the manufacture of pre-engineered metal buildings with some later use for the manufacture of precast concrete forms. The Deere-Hitachi Construction Machinery Corporation proposes to use the property for heavy industrial, light industrial and office use.	7/24/2013

LIGGETT APARTMENTS 601 West Morgan Street Durham, Durham Co. PD: FCP West Village Phase I Owner, LLC	The Brownfields Property is located at 601 West Morgan Street in Durham, North Carolina. The Property comprises approximately 1.68 acres and previously contained rail spurs and remained mostly undeveloped. The Property was believed to be used for the storage and delivery of materials, supplies and equipment used to manufacture cigarettes, but was converted to surface parking in the 1990's and is currently used as such. The Prospective Developer has committed itself to redevelopment of the Property for no uses other than mixed use to include commercial, high density residential, parking and recreational purposes.	9/19/2013
CLASSIC COFFEE CONCEPTS 1016 and 1024 Montana Drive Charlotte, Mecklenburg Co. PD: Pearl Pacific Properties, LLC	The Brownfields Property is approximately 4.47 acres and is the site of the former Chem-Tex Facility and Pliana Facility. The property address is 1016 and 1024 Montana Drive in Charlotte, North Carolina (Mecklenburg County Tax Parcel Identification Numbers 06915540 and 06915541). Pearl Pacific Properties, LLC's redevelopment plans for the property includes office, industrial, and hotel uses. The property is surrounded by land in commercial, industrial, and residential use. Groundwater and soil vapor are contaminated at the property due to past activities.	9/12/2013
BB&T - MOREHEAD CITY MAIN 2806 Arendell Street Morehead City, Carteret Co. PD: Branch Banking & Trust Company	The Brownfields Property is located at 2806 Arendell Street, Morehead City, in Carteret County, and includes one parcel encompassing an approximate area of 1.602 acres. The Property was formerly used as a hotel with an office and pool, and its intended re-development use is as Commercial/Office and Branch Bank for BB&T. The Carteret County tax identification number for the parcel is 637620823118000. Groundwater contamination by a low concentration of Trichloroethene has been documented. The contamination is believed to have originated from an off-site source.	9/5/2013

HANESBRANDS INDUSTRIAL 700 Stratford Road Winston-Salem, Forsyth Co. PD: 700 South Stratford, LLC	The Brownfields Property comprises 26.515 acres and is located at 700 Stratford Road in Winston-Salem, Forsyth County, North Carolina. The Brownfields Property was initially developed as a knitting facility in the early 1900s and was most recently used as a textile dyeing and finishing facility by Hanesbrands. Soil and groundwater contamination exists at the Brownfields Property from past industrial uses. Prospective Developer intends to redevelop the	9/16/2013
	Brownfields Property for commercial uses which may include restaurant, retail, medical/professional office, computer data center and/or other commercial uses approved in advance and in writing by DENR.	
GOLDTEX 401 Patetown Road Goldsboro, Wayne Co. PD: Scouts, LLC	The Brownfields Property comprises 15.22 acres and is located at 401 Patetown Road in Goldsboro, Wayne County, North Carolina 27530. The site was initially developed in 1973 by Texfi Industries, Inc. as a textile finishing facility. In 1983 the Brownfields Property was acquired by Goldtex who conducted textile dyeing and finishing operations until July 1998. Groundwater contamination exists at the site due, on information and belief, to the past textile operations. Since applying to enter DENR's Brownfields Program and then purchasing the site, Prospective Developer has redeveloped the Brownfields Property as a fence materials fabrication and distribution facility.	9/ /2013
SYNGENTA 9 Davis Drive Research Triangle Park Durham, Durham Co. PD: Syngenta Biotechnology, Inc.	The Brownfields Property comprises 50.68 acres and is located at 9 Davis Drive, Research Triangle Park in Durham, Durham County, North Carolina. The Brownfields Property was undeveloped woodland until 1967 when Hercules Inc. constructed a fiber research and development facility on the site. Hercules operated at the site until 1978 when it leased the facility to IBM for training and office use. IBM occupied the building until 2006 after which the building was vacant and unused. Groundwater and soil gas contamination exists at the Brownfields Property from past industrial uses. Prospective Developer has committed itself to the redevelopment of the Brownfields Property as an agricultural and biotechnology research facility with associated administrative and office functions.	9/ /2013

FAIRVIEW ROAD 6 Fairview Road Asheville, Buncombe Co. DP: M Realty, LLC	The Brownfields Property is located at 6 Fairview Road, Asheville, Buncombe County, North Carolina. It comprises 3.44 acres, it was previously a Carolina Tractor and Biltmore Cast Stone facility and most recently a furniture warehouse and staging, an indoor baseball practice facility, and a commercial countertop business. Prospective Developer desires to sell the property for the purpose of retail, office, residential and other commercial uses with prior written DENR approval.	9/3/2013
ECUSTA TRACT A 1 Ecusta Road Brevard, Transylvania Co. PD: Davidson River Village, LLC	The Brownfields Property is located at 1 Ecusta Road, Brevard, Transylvania County, North Carolina. It comprises 48.43 acres, was a part of an assemblage comprising approximately 527 acres (the "Ecusta Mill"), and has been designated the "Tract A Property." Decades of industrial activity at the Ecusta Mill began with the manufacture of cigarette papers in the late 1930s. The Tract A Property encompasses property west of the Davidson River that was formerly the northern portion of the Ecusta Mill's original plant. Prospective Developer intends to redevelop the Tract A Property for residential, hotel, retail and office activities, the activities set forth in Land Use Restriction 1.f. below, and any other activities approved in writing by DENR in advance. For informational purposes, it is noted that Darin Bright is an Authorized Person of Brownfield Development I LLC, the sole member of Prospective Developer, and has signed this Notice in such capacity. Separate and apart from his position as Authorized Person of Brownfield Development I LLC, Mr. Bright is a Vice President of The Prudential Insurance Company of America, a Member of Brownfield Development I LLC, on behalf of its PRISA II insurance company separate account.	9/9/2013

ECUSTA TRACT B

1 Ecusta Road Brevard, Transylvania Co. PD: Davidson River Village, LLC

The Brownfields Property is located at 1 Ecusta Road, Brevard, Transylvania County, North Carolina. It comprises 102.53 acres, was a part of an assemblage comprising approximately 527 acres (the "Ecusta Mill"), and has been designated the "Tract B Property." Decades of industrial activity at the Ecusta Mill began with the manufacture of cigarette papers in the late The Tract B Property encompasses property west of the Davidson River and east of Ecusta Road that was formerly the southern portion of the Ecusta Mill's original plant. Portions of the acreage are non-contiguous with the southern portion of the original plant site, and they are separated from the original plant site by Prospective Developer multiple properties. intends to redevelop the Tract B Property for residential, hotel, retail, river recreation, river use, and office activities, the activities set forth in Land Use Restriction 1. h. below, and any other activities approved in writing by DENR in advance. For informational purposes, it is noted that Darin Bright is an Authorized Person of Brownfield Development I LLC, the sole member of Prospective Developer, and has signed this Notice in such capacity. Separate and apart from his position as Authorized Person of Brownfield Development I LLC, Mr. Bright is a Vice President of The Prudential Insurance Company Member of America, Brownfield Development I LLC, on behalf of its PRISA II insurance company separate account.

9/9/2013

ECUSTA TRACT C 1 Ecusta Road Brevard, Transylvania Co. PD: Davidson River Village, LL	The Brownfields Property is located at 1 Ecusta Road, Brevard, Transylvania County, North Carolina. It comprises 1.97 acres, was a part of an assemblage comprising approximately 527 acres (the "Ecusta Mill"), and has been designated the "Tract C Property." Decades of industrial activity at the Ecusta Mill began with the manufacture of cigarette papers in the late 1930s. The Tract C Property lies in the center of the former plant portion where the former Electrochemical Building was located of the Ecusta Mill, placing it on the east side of Ecusta Road and west of the Davidson River. Prospective Developer is restricted to passive uses such as roads, utilities, sidewalks, parks and walking or wildlife viewing along with open space for biking, hiking, and running activities, as they are recorded in the Declaration of Perpetual Land Use Restrictions recorded in Book 594, Page 531 at the Transylvania County Register of Deeds' office, which imposes Land Use Restrictions on the Tract C Property. For informational purposes, it is noted that Darin Bright is an Authorized Person of Brownfield Development I LLC, the sole member of Prospective Developer, and has signed this Notice in such capacity. Separate and apart from his position as Authorized Person of Brownfield Development I LLC, Mr. Bright is a Vice President of The Prudential Insurance Company of America, a Member of Brownfield Development I LLC, on behalf of its PRISA II insurance company separate account.	9/9/2013
MILL BUILDING AT ERWIN SQUARE 2024 West Main Street Durham, Durham Co. DP: CPGPI Erwin Mill, LLC	The Brownfields Property comprises 4.3863 acres located at 2024 West Main St. in Durham, North Carolina having Durham County Parcel number 104050 and PIN number 0822-18-21-7804. The Property includes the original building of the former Erwin Mill textile mill which has subsequently been used for office and residential purposes. The Prospective Developer has committed itself to redevelopment of the Property for no uses other than mixed-use to include high-density residential, hotel, post-secondary education, retail and office purposes.	9/12/2013

PATTERSON MILL 900 Jefferson Street Roanoke Rapids, Halifax Co. PD: Roanoke Rapids Graded School District	The Brownfields Property is a 23-acre parcel located adjacent to Roanoke Rapids High School at 900 Jefferson Street in Roanoke Rapids. It was formerly operated as a textile mill under a series of owners, but is commonly referred to as the Patterson Mill site and is on the DENR Inactive Hazardous Sites Branch (IHSB) list of inactive sites (NONCD0002855). The Roanoke Rapids Graded School District has demonstrated a desire to sell the Property for redevelopment as outdoor recreational fields, open space, picnic areas, greenway trails, restroom and concession facilities, restaurant and retail space, and associated parking areas for public use.	9/ /2013
BURLINGTON DISTRIBUTION 6012 High Point Rd. Greensboro, Guilford Co. PD: AZAS, LLC	The Brownfields Property comprises approximately 37.29 acres and is located at 6012 High Point Road, Greensboro, Guilford County, North Carolina. Burlington Industries initially developed the Brownfields Property at the same time it developed a manufacturing plant on property adjoining to the east. Burlington manufactured chemicals used in the textile industry in that plant, and the Brownfields Property was developed for use as a center for the temporary storage and distribution of those chemicals. The Brownfields Property was subsequently purchased by Thomas Built Buses and transferred to Daimler-Chrysler Commercial Buses North Carolina, LLC and used to customize, service, repair and maintain busses. Prospective Developer purchased the Brownfields Property in August 2006 and redeveloped the site as a kayak and canoe manufacturing facility. Contamination is present at the Brownfields Property in groundwater, most of which is known to have migrated to the Brownfields Property from the former Burlington manufacturing site. Prospective Developer intends to sell the Brownfields Property for redevelopment as a community college facility, for uses including but not limited to an automotive maintenance and repair technical training center, and/or other commercial purposes. Residential, child care and elementary through secondary school uses are prohibited at the Brownfields Property.	9/ /2013

TOWN OF CARY PUBLIC WORKS 7503 Green Hope School Road Cary, Wake Co. PD: Town of Cary	The Brownfields Property is located at 7503 Green Hope School Road, Cary, NC. The Property is comprised of 12.995 acres on a portion of which pesticide contamination is known to exist. The Town of Cary plans to use the property as a Public Works facility.	9/ /2013
CONAGRA 4851 & 4857 Jones Sausage Road Garner, Wake Co. PD: Garner Economic Development Corporation	The Property comprises 106.22 acres. The Property was first developed industrially, as a "Jesse Jones Sausage" factory, in the 1960s. General Mills, Inc. later bought the factory and began making Slim Jims and other beef jerky products. Goodmark Foods, Inc. eventually bought the Slim Jim brand and the company merged with ConAgra Foods, Inc. in 1998. An explosion occurred at the plant in June 2009, and ConAgra Foods, Inc. closed it in May 2011. Prospective Developer purchased the Property from Congra Agra Foods, Inc. on December 1, 2011. Soil and groundwater impacts exist at the property from past site activities. Prospective Developer has committed itself to redevelopment for no uses other than a commercial/industrial park.	9/16/2013
KENT CORNER 709 etc. Kent & 1201 etc. W. Chapel Hill St. Durham, Durham County PD: Chapel Hill Street Development, LLC	To be added	9/30/2013
PENNSTON SITE 3600 Reed Fork Pkwy Greensboro, Guilford County PD: Reedy Fork Investments	To be added	9/30/2013

APPENDIX B BROWNFIELDS AGREEMENTS FINALIZED IN PRIOR YEARS (229)

(PD = Prospective Developer; RP = Responsible Party)

301 FAYETTEVILLE STREET 301 Fayetteville Street Raleigh, Wake Co. PD: Highwoods Properties A GREAT ESCAPE 1806 Funtime Blvd. Winston-Salem, Forsyth County PD: A Great Escape LLC	The property consists of 0.833-acres with former retail uses, including two "cleaning" establishments. The PD intends to redevelop the property into a 33-story structure for retail, office, banking/financial services, parking, and multi-family residential use. Prospective developer wants to purchase this approximately 5-acre abandoned amusement park (miniature golf and gocart track), which is located on edge of a former municipal landfill. PD wants to refurbish it and re-open it with same
ABBOTT LABORATORIES 16900 Aberdeen Road Laurinburg, Scotland Co. PD: Marketta, LLC and QualPak, LLC	The Brownfields Property is 50.75 acres in size. Abbott Laboratories, Inc. formerly manufactured medical devices (e.g., anesthesia kits and specialty intravenous injection sets) at the Brownfields Property. Prospective Developer plans to use the Brownfields Property for industrial purposes, including light and heavy manufacturing. Currently an affiliate of Prospective Developer manufactures topical antimicrobial products there. Soil and groundwater at the site are contaminated with constituents of petroleum products and chlorinated solvents previously used at the site.
ABC ENGRAVERS 724 Montana Drive Charlotte, Mecklenburg Co. PD: Holden Business Park, LLC	Former engraving and plating facility with known chromium and chlorinated solvent contamination in soil and groundwater. PD intends to redevelop the site as an office complex.
AIRPORT EXXON 3305 North Liberty St. Winston-Salem, Forsyth Co. PD: Mrs. Becky Flowers	The Property consists of 0.56 acres and was first developed in 1989. The site has previously been used as an auto repair facility, a retail tire store and most recently as a small engine repair facility. Soil and groundwater contamination exists at the Brownfields Property as a result of past operations conducted there. Prospective Developer has redeveloped the Brownfields Property as a convenience store/gas station.
ALAMAC AMERICAN 1885 Alamac Road Lumberton, Robeson Co. PD: Alamac American Knits, LLC	The former knit textile manufacturing facility has perchloroethylene contamination associated with former drycleaning operations. The PD is using the facility to also manufacture knit textiles, but does not use perchloroethylene on the premises.

ALAMAC KNIT FABRIC	106-acre former textile manufacturing facility with known
NC Hwy 125 Hamilton, Martin Co. PD: Penco Products, Inc.	soil and groundwater contamination involving chlorinated solvents. Site is undergoing active remediation under NC DWQ. Intended reuse is as a non-polluting school locker manufacturing facility that will employ some 350 workers.
ALCAN PACKAGING FOOD 1600 Westinghouse Blvd. Charlotte, Mecklenburg County PD: Alcan Packaging Food & Tobacco	Approximately 9-acre parcel in an industrial portion of Charlotte. The soil and groundwater are impacted from historic operations with n-propyl acetate and n-propyl alcohol. The PD intends to sell the property for redevelopment of industrial and commercial uses.
ALLISON MANUFACTURING 930 Old Charlotte Road Albemarle, Stanly County PD: NCSC Properties, LLC	The Brownfields Property is located at 930 Old Charlotte Road, Albemarle, Stanly County, North Carolina. It comprises approximately 18.93 acres and contains a manufacturing structure of approximately 128,600 square feet. Prospective Developer intends to effect redevelopment of the property for office, light manufacturing and, if DENR issues prior written approval, other commercial purposes. The Brownfields Property's groundwater and soil are contaminated.
ALMONT SHIPPING – NEW Hanover & Cowan Streets Wilmington, New Hanover Co. PD: Riverfront Holdings, LLC	The Property is comprised of 23.37 acres on the east bank of the Northeast Cape Fear River. The Property is a part of the former Almont Shipping terminal property, which was used from 1870 until 2005 primarily as a shipping terminal. Contamination at the property resulted from the storage of numerous commodities on the site. Part of the southern part of the former shipping terminal site was also used for bulk petroleum storage between 1893 and 1898. The property will be redeveloped for mixed-use, which may include high-density residential, marina, hotel, office, retail, performance/concert hall, meeting/convention facility, open space/outdoor recreation and related automobile parking.
ALPHA MILLS 312 E. 12 th Street Charlotte, Mecklenburg Co. PD: Crosland, Inc.	A 5.77-acre parcel that was historically a textile mill. Most recently the site was the former Consolidated Group Incorporated engraving facility. The site has known soil, groundwater, surface water, and sediment impacts from historical site operations. PD intends to redevelop the property for residential apartments with compatible commercial and retail development.
AMERICAN CYANAMID 2200 Donald Ross Road Charlotte, Mecklenburg Co. PD: DRR of the Carolinas, LLC	The property has been vacant since approximately 1975, prior to which it operated as a resin and textile manufacturing company. The PD intends to redevelop the 4.1-acre parcel into parking for trailers, cars, and commercial vehicles and, in the future, to commercial and light industrial facilities.

ANCHOR MILL 404 Church Street Huntersville, Mecklenburg Co. PD: Town of Huntersville	Abandoned textile manufacturing facility with known metals contamination in soil; and lead, chlorinated solvent, and petroleum hydrocarbon contamination in groundwater. PD intends to redevelop the 32-acre site as a mixed-use transit village that reuses the old mill building and adds new office, retail, and residential components.
ANDALE 1181, 1185, 1271, & 1291 Old Caroleen Road Forest City, Rutherford County PD: Andale	The Brownfields Property comprises approximately 153 acres at the southeast corner of the intersection of Old Caroleen Road and U.S. Highway 74 in Forest City, North Carolina. Its addresses are 1181/1185 and 1271/1291 Old Caroleen Road. Volatile organic compound contamination exists at the Brownfields Property, which is the former site of Burlington Industries, Inc.'s J.C. Cowan facility. Prospective Developer plans to redevelop the Brownfields Property for use as a data center. Other uses may include light manufacturing and warehousing, other commercial purposes and mixed use if DENR issues prior written approval, open space, a Forest City sewer pump station, a Duke Energy electrical substation, and other utilities.
ANDREX INDUSTRIES 180 Deaverview Road Asheville, Buncombe Co. PD: Milkco, Inc.	A 9-acre light manufacturing site formerly used as a textile production facility that operated a knitting, weaving and cutting business along with dry cleaning, shrinking and packaging of fabrics. Tetrachloroethylene groundwater contamination from drycleaning operations being remediated by RP with pump-and-treat system. PD is adjacent property owner, a milk processing and distributing plant. Initial plan is to use part of property for truck and trailer parking. Within 3 years they plan to demolish Andrex buildings and expand the Milkco Plant to double capacity within eight years.
ARCHDALE MARKETPLACE 5801 South Boulevard Charlotte, Mecklenburg Co. PD: Eastbourne Investments, Ltd.	Approximately 13-acre parcel known as Archdale Marketplace Shopping Center. Groundwater is contaminated at the property due to historical site operations by an A&P grocery store, Sno-White Cleaners, and K-mart auto service center. PD intends to redevelop the property for commercial and retail use.
ARROW LAUNDRY & CLEANERS 4735 Monroe Road Charlotte, Mecklenburg County PD: Lake City Tractor Supply	The Brownfields Property consists of approximately 16.5 acres and comprises eight parcels at four addresses. The Brownfields Property is surrounded by land in commercial and residential use. Groundwater under portions of the Brownfields Property is contaminated. The businesses that formerly operated on the Brownfields Property included a textile manufacturing plant, a service station and a drycleaner. Prospective Developer plans to redevelop the Brownfields Property for commercial, retail, residential, office and open space use.

ARROW LAUNDRY II 1933 E. 7 th St. & 1928 E. 8 th St. Charlotte, Mecklenburg Co. PD: The Conformity Corporation	The Brownfields Property is located at 1933 East 7 th Street in Charlotte, Mecklenburg County, North Carolina. It is surrounded by land in commercial, retail, and residential uses. The former Arrow Laundry and Cleaners, Inc. operated on the Brownfields Property for approximately 42 years, beginning in 1964. Soil on the property is contaminated. Prospective Developer's redevelopment plans for the Brownfields Property include residential and certain commercial uses.
ASHEVILLE ICE PLANT 90 and 9999 Riverside Drive Asheville, Buncombe Co. PD: Ice Plant of Asheville, LLP	The Brownfields Property is located at 90 and 9999 Riverside Drive, Asheville, Buncombe County, North Carolina. An ice production plant, with trucking operations and a fuel station, previously operated there. Prospective Developer may reuse the Property as set forth in Land Use Restriction 1 below.
ASHEVILLE MICA 75 Thompson Street Asheville, Buncombe County PD: T. R. Enterprises	The former mica plant consists of four existing structures and approximately 3.0-acres. It has both soil and groundwater contamination from an on-site aboveground storage tank and possible off-site sources. The PD has committed itself to redevelopment for no uses other than residential, retail, office, common space, parking, pet park, and greenway purposes.
ATHOL MANUFACTURING 100 22nd St; 403 E. C St; 106 20th St. Butner, Granville Co. PD: SAI Admin Claim & Creditor Trust	The Brownfields Property comprises 21.10 acres in Butner, Granville County, North Carolina and is comprised of the "Main Property" (the block that includes 100 22 nd Street), the "Trim Products Property" (the block that includes 106 20 th Street), and residential property at 403 East C Street. Previous uses of the Main Property include a machine shop, vehicle maintenance facility and automotive fabric production facility. Previous uses on the Trim Products Property include an automotive fabric production facility and a portion of the property once served as a bakery. The property at 403 East C Street has seen only residential use. Prospective Developer desires to sell the Property for redevelopment for the uses allowed by the Land Use Restrictions below. Environmental contamination exists on the Brownfields Property in groundwater, soil, soil gas and indoor air at concentrations precluding unrestricted use.
ATS MANUFACTURING FACILITY Hwy 321 & Rankin Lake Rd Gastonia, Gaston Co. PD: WDL Holdings, LLC	Past uses at the 6.65-acre property have included knitting operations, a furniture store, and remanufacturing of rear wheel drive transmissions. Groundwater is contaminated at the site with chlorinated solvents. The PD intends to remove the existing structures, an unoccupied single-story manufacturing building and residence, and redevelop the Brownfields Property for a mix of retail and other commercial uses.

AVERY DENNISON CORP 2305 Soabar Street Greensboro, Guilford Co. PD: Soabar Street, LLC	The subject property consists of an 86,000 square-foot industrial facility located near the center of an 11.83-acre land parcel in a commercial/industrial area of Greensboro between Soabar Street to the west and West Meadowview Road to the south. The abandoned facility formerly housed tag and label manufacturing operations and also contained warehouse and office space. Prospective Developer Soabar Street, LLC, intends to lease the subject property for warehousing, order fulfillment, distribution and associated support uses.
BASF FACILITY	The Brownfields Property (Tax Parcel ID No. 03909102) is
4330 Chesapeake Drive,	located at 4330 Chesapeake Drive, Charlotte, Mecklenburg
Charlotte, Mecklenburg Co.	County, North Carolina. The parcel comprises 12.8614
PD: U.S. Polymers, Inc	acres and is the site of a former BASF Corporation facility. Prospective Developer intends to effect redevelopment of the Brownfields Property for industrial, laboratory and office uses. Groundwater and soil are contaminated at the Brownfields Property due, on information and belief, to past activities at and around the site.
BASF-PENDER	The Brownfields Property is located at 110 Vitamin Drive in
110 Vitamin Drive,	New Hanover County and Pender County, North Carolina,
New Hanover & Pender Counties PD: Pender County	and comprises approximately 400 acres. The site is the
PD. Pender County	former location of a BASF Corporation facility that manufactured various vitamin products until closing in 2009.
	The Prospective Developer intends to redevelop the
	Brownfields Property as a commercial/industrial park.
BALDOR ELECTRIC	Former electric motor and motor component assembly and
3821 Barringer Drive	manufacturing facility with solvent-impacted soil and
Charlotte, Mecklenburg Co.	groundwater. PD intends to redevelop the property for use
PD: K. Brown Trust	as industrial condominiums.
BAXTER OIL, FORMER	The Brownfields Property is located at 619 Spartanburg
619 Spartanburg Hwy Hendersonville, Henderson Co.	Highway in Hendersonville, Henderson County, North Carolina. It comprises 0.21 acres. Among past activities on
PD: Jones Commercial	the Brownfields Property were the operations, from 1970-
Properties, Inc	75, of a bulk fuel oil facility known as "Baxter Oil," and since
,	then a series of restaurants and retail operations The
	Property is currently vacant. Prospective Developer intends
	to sell the Brownfields Property for retail, office and, with
	prior written DENR approval, other commercial
BENDIX HEAVY VEHICLE	redevelopment, along with associated parking. The property consists of 20.96 acres and was first
FACILITY	developed in 1961 by the Bendix Corporation ("Bendix"),
727 Bendix Drive	which manufactured compressors, valves and accessory
Salisbury, Rowan Co.	components for heavy vehicle air braking systems until
PD: DDSM Properties, LLC	1990. Subsequent site uses have included metal
	fabrication and, currently, boat sales, storage and
	maintenance. Soil and groundwater contamination are
	present at the site. Prospective Developer intends to redevelop the Brownfields Property for manufacturing,
	warehousing, distribution, office and, with prior written

	DENR approval, other commercial uses.
BLOCK 46 1101 D St. & 110 Wilkesboro North Wilkesboro, Wilkes Co. PD: Shepherd Real Estate, LLC	The Brownfields Property is located at 1101 D Street and 110 Wilkesboro Boulevard in North Wilkesboro, Wilkes County, North Carolina. It comprises 29.331 acres and is the former site of a furniture manufacturing facility. Prospective Developer intends to redevelop the Brownfields Property for retail, office, medical facility, higher education, government, residential, roadway and parking purposes, light manufacturing, and other commercial purposes with prior written DENR approval.
BLUE RIDGE BROADCASTING 1049 HWY US 70 Black Mountain, Buncombe Co. PD: Ingles Markets, Inc.	The Brownfields Property comprises 45.5 acres in Black Mountain, Buncombe County, North Carolina. Prospective Developer has committed itself to redevelopment of the Brownfields Property for no uses other than as a frozen, refrigerated and dry goods distribution center with offices, associated driveways and parking. The Brownfields Property's soil and groundwater are contaminated, due, on information and belief, to the site's prior use as a private airport and maintenance hangar, as well as the possible migration of groundwater contamination from off-site.
BOSCH TOOL 310 Stanton Road Greenville, Pitt County PD: JB & GB Properties	The Brownfields Property consists of 10.642 acres at 310 Stanton Road, Greenville, Pitt County, North Carolina. It was developed in 1966 as a tool manufacturing facility. Groundwater contamination, including low concentrations of chlorinated solvents, from past on-site and off-site uses exists at the Brownfields Property. The site has been idle and vacant since 2008. Prospective Developer intends to redevelop the Brownfields Property as a document storage and conference facility.
BOULIGNY SITE 2320 N. Davidson Street Charlotte, Mecklenburg Co. PD: NODA Properties, LLC	Approximately 3.5-acre parcel that was the former R.H Boulingy facility. The site has known groundwater impacts from chlorinated solvents. PD intends to redevelop the property for mixed-use development with commercial, retail, industrial and residential uses.
BROMMA PROPERTY II 2285 Durham Road Roxboro, person Co. PD: Daniel Talbert, Sr.	The Brownfields Property is located at 2285 Durham Road, Roxboro, Person County, North Carolina, and is approximately 11.6 acres in size. Prospective Developer has committed himself to redevelopment of the Brownfields Property for no uses other than retail and commercial businesses, including restaurants and warehousing/distribution firms, and medical and other office space. The Brownfields Property was developed in the late 1950s by an entity that manufactured plastic crates and steel products. Bromma, Inc. purchased the Brownfields Property in 1992 and manufactured cargo spreaders (large metal clasps used to load and unload cargo ships) there until May 11, 2004.
BROOKFORD STREET 9900 Brookford Street	The Brownfields Property is located at 9900 Brookford Street, Charlotte, North Carolina (Tax Parcel Identification

Charlotte, Mecklenburg Co.	Number 2031022). That parcel comprises approximately
PD: Cabot Industrial Properties, LP	10.84 acres and is the site of a former Alcan Aluminum Corporation operation. Prospective Developer intends to sell it for industrial and, if DENR issues prior written approval, other commercial redevelopment. Limited sampling and analysis of groundwater at the site has indicated exceedances of applicable maximum contaminant values. The Brownfields Property is surrounded by land in commercial and industrial use.
BROWN'S SOLVENT CO.	Former paint and solvent formulation facility with known
2935 Griffith Street	solvent-impacted soil and groundwater. PD intends to
Charlotte, Mecklenburg Co. PD: Estate of K. C. Bell	initially renovate & reuse the existing structure for office/warehouse use, and ultimately raze the building and
1 B. Estate of R. O. Bell	redevelop the site as a mixed office/retail complex in
	keeping with other redevelopment taking place in
DDOVINI FUEL TELE	Charlotte's South End.
BROYHILL FURNITURE 409 4 TH Street	The Brownfields Property is located at 409 4 th Street Place SE in Conover, Catawba County, North Carolina. It
Conover, Catawba Co.	comprises 26.45 acres and is the former site of a furniture
PD: City of Conover	manufacturing facility. Prospective Developer intends to
	redevelop the Brownfields Property for residential, retail
	(and, if DENR issues prior written approval, other
	commercial), transit depot, office, open space, roadway and parking use.
BURKE WAREHOUSE	The Brownfields Property is located at 191 Sterling Street in
191 Sterling Street	Valdese, Burke County, North Carolina. It comprises 30.43
Valdese, Burke Co. PD: Burke Warehouse Leasing,	acres. There, from 1948 to 2008, first Burkyarns Inc., then Burke Mills, Inc., manufactured, processed and dyed yarns
LLC	for use in home furnishings and automobile upholstery.
	Prospective Developer intends to redevelop the Brownfields
	Property for offices, warehousing, industrial and possibly
	other commercial uses, with associated driveways and parking.
BURKHART CAROLINA	Former pickle processing and packing facility with chloride-
1703 Dabney Drive	impacted soil and groundwater and minor solvent
Henderson, Vance Co.	contamination in groundwater. PD intends to redevelop the
PD: MPP Properties, Inc.	property for commercial retail use. Simultaneously, the
	responsible party will implement groundwater remediation at the site under separate action. The PD's development will
	provide an impervious cap on the site, further assisting
	remedial efforts.
BURLINGTON INDUSTRIES-	The Brownfields Property comprises approximately 6.38
DURHAM	acres in Durham, Durham County, North Carolina and is
749 Ninth Street Durham, Durham County	located at 749 Ninth Street. The Property is where the main portion of the former Erwin Cotton Mills textile factory, later
PD: Crescent Erwin Ventures I,	Burlington Industries, operated. Chlorinated solvents have
LLC	been detected in the Brownfields Property's groundwater
	and polycyclic aromatic hydrocarbons have been
	documented in the soil. Prospective Developer plans to redevelop the site for high-density residential use.
	redevelop the site for high-defisity residential use.

BURLINGTON – JAMESTOWN 6008 High Point Road Jamestown, Guilford Co. PD: Alberdingk Boley, Inc.	A 22-acre site containing an abandoned chemical formulation facility operated in support of Burlington Industries textile manufacturing operations. Known chlorinated and petroleum hydrocarbon contamination exists in site soil and groundwater and is being addressed under a consent order with DENR. PD intends to redevelop the property as polyurethane and polyacrylate emulsions manufacturing facility.
BURLINGTON MILLS 476 S. Main Street Mooresville, Iredell Co. PD: Cherokee Investment Partners, LLC	Abandoned textile manufacturing facility with known petroleum hydrocarbon contamination in soil and groundwater, and chlorinated solvent contamination in groundwater. PD intends to redevelop the site as an auto racing industry complex with office, flex, shop, and R&D space.
BUSS COATING 511 Creekside Drive Lenoir, Caldwell County PD: SALT Investments, LLC and S&S Holdings of Lenoir, LLC	The Brownfields Property comprises 4.52 acres in Lenoir, Caldwell County, North Carolina. PD has committed itself to redevelopment of the Brownfields Property for manufacturing, office, warehousing and, with prior written DENR approval, other commercial purposes. The Brownfields Property's groundwater is contaminated due, on information and belief, to pollution emanating from the adjoining Buss Coatings property.
C. C. DICKSON 1520 South Boulevard Charlotte, Mecklenburg Co. PD: C. K. Land Development	A large mixed use development on a former industrial services firm adjacent to a manufactured gas plant. Ground floor retail and studio with office and residential units above. Project is in vicinity of Camden Square and provides redevelopment to economically depressed area. Capping and land use restrictions regarding PAHs in soil and chlorinated solvents in soil and groundwater.
CAL-TONE PAINTS FACILITY 5115 New Bern Avenue Raleigh, Wake Co. PD: Arbor New Bern Avenue, LLC	Soil and groundwater on this 2.75-acre site are contaminated with metals and petroleum constituents. Prior uses include agricultural, and more recently, paint manufacturing. The PD is planning a mixed-use redevelopment including commercial, industrial, and residential.
CAMDEN ROAD 1600 Camden Road Charlotte, Mecklenburg Co. PD: Harris Murr & Vermillion, LLC	Approximately 0.25-acre parcel in Historic South End of Charlotte. The site has known groundwater impacts from historical site operations as a gas station, tire repair, plumbing repair, and other uses. PD intends to redevelop the property for commercial and retail purposes.
CAMDEN SQUARE 127 W. Worthington Avenue Charlotte, Mecklenburg Co. PD: Camden Square Associates	Abandoned Knitting and Printing Operations rebuilt into the "Design Center of the Carolinas". Development supported by the Wilmore Community as a vital redevelopment in an economically depressed area. Land Use restrictions for chlorinated solvents in groundwater.

	,
CAMDEN SQUARE ADDITION 307 W. Worthington Avenue Charlotte, Mecklenburg Co. PD: Camden Square Associates	This project will add, by amendment, 4.5 acres to the first brownfields agreement completed in North Carolina, Camden Square, in Charlotte's South End redevelopment corridor. Contamination includes VOC- and SVOC-impacted soil and groundwater. Intended reuse is for mixed office and retail.
CAMDEN SQUARE AMENDMENT W. Worthington Avenue Charlotte, Mecklenburg Co. PD: Camden Square Associates	By amending the Brownfields Agreement, this project served to add residential to the uses approved under the Agreement for a portion of the property. Prospective Developer conducted additional environmental assessment to evaluate the potential for vapor intrusion in the area of planned residential use, and will install a vapor barrier beneath the slab-on-grade construction.
CANAC KITCHENS 401, 403, 603, 607 Meacham Rd; and 2001 Speedball Rd., Statesville, Iredell Co. PD: Canac Kitchens U.S. Limited	The Brownfields Property comprises 28 acres in Statesville, Iredell County, North Carolina. Prospective Developer has been operating a cabinetry manufacturing facility there and intends to sell the property for redevelopment consistent with manufacturing or office uses. The Brownfields Property's soil and groundwater are contaminated, due, on information and belief, to the site's prior use as a furniture manufacturing facility.
CANNON VILLAGE 1 Lake Circle Drive Kannapolis, Cabarrus Co. PD: Castle & Cooke North Carolina, LLC	The property consists of the approximately 154 acres and was first developed in the early 1900s as Cannon Mills, a textile manufacturing facility around which eventually grew the City of Kannapolis. The Brownfields Property's groundwater and soil are contaminated, chiefly as a result of past textile operations. Prospective Developer has committed itself to redevelopment of the Property as the "North Carolina Research Campus," a health and nutrition research campus that will encompass office and laboratory space, a math and science high school, retail shops, a hotel and conference center, restaurants, potential residences, walking trails, bike paths and green space.
CAROLINA COVE 111 Lakeside Terrace Drive Greenville, Pitt Co. PD: Bradley Greenville, LLC	The Brownfields Property consists of one parcel comprising 9.02 acres. Its improvements, the Lakeview Terrace Apartments (14 buildings containing approximately 100 units), as well as parking areas and associated landscaping, were constructed in approximately 1972. Groundwater is contaminated due, on information and belief, to an off-site dry cleaner. Prospective Developer intends to renovate the structures for affordable housing.
CAROLINA LOG BUILDINGS Howard Gap Road Fletcher, Henderson Co. PD: Town of Fletcher	Former wood treating facility with known pentachlorophenol contamination in soil and groundwater. PD intends to redevelop the 30-acre site as the new heart of the Town of Fletcher to include various office and retail uses.

CAROLINA PRODUCTION FINISHING 105 Fairview Road Asheville, Buncombe Co. PD: Western Investments Co.	Former textile finishing facility with metals contamination in both soil and groundwater. PD intends to redevelop the site for warehousing and as a sewing operation. PD is in the process of reviewing DENR's draft brownfields agreement for this site.
CEDAR CREEK 3468 Cedar Creek Road Fayetteville, Cumberland Co. PD: DAK Resins, LLC	The Brownfields Property is located at 3468 Cedar Creek Road, Fayetteville, Cumberland County, North Carolina, and comprises approximately 171.82 acres in size. It is the site of a former herbicide manufacturing facility that was operated by Monsanto Chemical Company. The Prospective Developer plans to redevelop the site for use as a transloading facility for polyester resin and a railcar storage site. The Prospective Developer also plans, through a joint venture, to construct and operate a plastic bottle recycling center and dedicate a highway right of way. It is planned that steam generation and water and wastewater facilities on the Brownfields Property will continue in use. Soil and groundwater at the Brownfields Property are contaminated with metals, pesticides, chlorinated solvents, and petroleum constituents.
CELANESE DRP 2300 Archdale Avenue Charlotte, Mecklenburg County PD: Easlan Capital of Charlotte	The property consists of 120.41 acres of land originally developed by the Celanese Corporation of America in 1955 as an office, research and development facility known as "Dreyfus Research Park." Groundwater contamination is present on the Brownfields Property due, it is believed, to past activities conducted on or in the vicinity of the site. Since 1992, DENR's Inactive Hazardous Sites Branch has been overseeing environmental assessment and remedial activities at the site being conducted by Celanese, and the Branch continues to oversee groundwater cleanup activities there. Soil cleanup was completed at the site in 1993. Prospective Developer intends to redevelop the Brownfields Property for high-density, multi-family residential use, including two-, three- and four-story townhouse and condominium units with slab-on-grade construction, several small parks, a pool and a recreational facility.

CELANESE DRP AMENDMENT The Notice of Brownfields Property was originally recorded in November 2007. The Notice was amended on February 2300 Archdale Drive Charlotte, Mecklenburg County 9, 2012 to allow free-standing residences in the reuse of PD: Eastlan Capital of Charlotte this property. The property consists of 120.41 acres of land originally developed by the Celanese Corporation of America in 1955 as an office, research and development facility known as "Drevfus Research Park." Groundwater contamination is present on the Brownfields Property due, it is believed, to past activities conducted on or in the vicinity of the site. Since 1992, DENR's Inactive Hazardous Sites Branch has been overseeing environmental assessment and remedial activities at the site being conducted by Celanese, and the Branch continues to oversee groundwater cleanup activities there. Soil cleanup was completed at the site in 1993. Prospective Developer intends to redevelop the Brownfields Property for highdensity, multi-family residential use, including two, threeand four-story townhouse and condominium units with slabon-grade construction, several small parks, a pool and a recreational facility. CENTRAL PARK LANDFILL Former municipal landfill for the City of Winston-Salem. Salem and Main Streets Site is 7.23 acres in size, and has been used as a city park Winston-Salem, Forsyth Co. since the 1950s. Low levels of chlorinated solvents, with no PD: Salem Recreational Fields surficial soil contamination. PD intends to redevelop the site for soccer and a softball field for the adjoining Salem Academy and College so their current fields can be used for additional building space. A passive methane collection system will be installed prior to installation of the recreational fields. **CHARLOTTE ARMY MISSILE** The Brownfields Property is located at 1830 Statesville **PLANT** Avenue, Charlotte, North Carolina. It also has the three 1830 Statesville Ave. addresses 1011, 1013 and 1101 Woodward Avenue. The Charlotte, Mecklenburg Co. Brownfields Property is part of a tract where Charlotte Army Missile Plant operated from 1941 through 1967. The parcels PD: MV Acquisitions 1, LLC are surrounded by land in industrial, commercial and retail use. Soil, groundwater and soil gas on the property are contaminated. Prospective Developer's plans for the property include industrial use in the short term and residential (as well as commercial if DENR approves) use in the long term. The Brownfields Property is a 3.1688-acre parcel in CHARLOTTE CHEMICAL downtown Charlotte, Mecklenburg County, North Carolina, LABORATORY generally bounded by South Boulevard, East Carson 1112 and 1200 South Boulevard Boulevard and the City of Charlotte's light rail line. The Charlotte, Mecklenburg Co. former Charlotte Chemical Laboratory, an oil storage PD: 1200 South Boulevard, LLC warehouse, a dye house, a gas station and small residences and retail office buildings formerly occupied the site. Currently the Brownfields Property is used by the City of Charlotte's light rail line; a vacant two-story residence and retail lighting store also are present. Chlorinated

CHARLOTTE TANK TRUCK Border Drive Charlotte, Mecklenburg Co. PD: WR Deal Holdings LLC	solvents, petroleum fuels, and various metals have been detected in the Brownfields Property's groundwater and soil. Prospective Developer plans to use the Brownfields Property for multi-story high-density residential purposes, hotel, office, retail and other purposes approved below and, with prior DENR approval, other commercial purposes. The approximately 2.23-acre site has been used as a business to repair tanker truck chassis, with groundwater contamination potentially migrating from an off-site source. The PD intends to redevelop the property for commercial purposes.
CHEROKEE OIL 925 S. Summit Avenue Charlotte, Mecklenburg Co. PD: M & J Equities, LLC	Approximately 2-acre site was formerly a non-permitted hazardous waste storage facility and the site of an EPA removal action. Known arsenic, oil & grease, and solvent contamination exists in site soil and groundwater. PD intends to redevelop the property as a nightclub and parking facility.
CHESTER STREET PROPERTY N. Chester Street Gastonia, Gaston County PD: City of Gastonia	Site contained former Carson Dry Cleaner located in the center city area of Gastonia. Property has known chlorinated solvents contamination in the soil and groundwater. PD intends to redevelop the site in commercial retail uses.
CHOWAN VENEER 259 Coke Avenue Edenton, Chowan Co. PD: Southern Bank & Southern Bancshares (NC)	The Brownfields Property is located at 259 and 262 Coke Avenue, Edenton, Chowan County, North Carolina and comprises approximately 12.4 acres. The Prospective Developer has committed itself to redevelopment for no uses other than residential, commercial office or commercial retail use. Chowan Veneer Company, Inc. has owned the Brownfields Property since before its January 1, 1959 incorporation, and manufactured hardwood veneers there until February or March 2005. On April 26, 2005, Chowan Veneer Company, Inc. filed for protection, in the Eastern (federal) District of North Carolina, under Chapter 7 of the U.S. Bankruptcy Code. The site is currently vacant. The groundwater is contaminated with petroleum constituents.
CITY WEST COMMONS 1506 West Boulevard Charlotte, Mecklenburg Co. PD: CMDC Westover No. 1, LLC	Dilapidated shopping center seized in a drug raid by the U.S. Dept. of Justice that has been approved for transfer to the city of Charlotte. Site had VOC and chlorinated solvent contamination in soil and groundwater. The city intends to transfer the property to a not-for-profit development corporation to redevelop the site as commercial retail shopping facility.

CLARKSON STREET 1001 S. Clarkson St. and various other nearby addresses Charlotte, Mecklenburg Co. PD: COLE ORCHARD	The Brownfields Property comprises 10 parcels totaling approximately 19 acres along West Morehead Street, Cedar Street, Pitcher Street, Elliot Street, and Clarkson Street in Charlotte, Mecklenburg County, North Carolina, whose Tax Parcel Identification Numbers are 07325213, 07325207, 07325211, 07325210, 07325209, 07325601, 07325501, 07325602, 07314105 and 07314201. Through sale to a third party, Prospective Developer intends to effect redevelopment of the site for the uses specified in Land Use Restriction 1 below. Groundwater and soil vapor are contaminated at the Brownfields Property due, on information and belief, to past activities there and at surrounding properties. The Brownfields Property is surrounded by land in commercial and industrial use. The Brownfields Property comprises 55.36 acres in
Interstate 26 & Highway 25 Hendersonville, Henderson Co. PD: Summit Springs, LLC	Hendersonville, Henderson County, North Carolina. Prospective Developer has committed itself to redevelopment of the Brownfields Property for no uses other than a residential, office, hospitality, park open space, retail and, with prior written DENR approval, other commercial use project, with associated driveways and parking. The Brownfields Property's soil and groundwater are contaminated, due, on information and belief, to the site's prior use as an apple orchard.
COLOR WORKS II 3008 & 3010 Executive Dr. Greensboro, Guilford Co. PD: Matlab, Inc.	The Brownfields Property comprises approximately 4.35 acres and is located at 3008 and 3010 Executive Drive, Greensboro, Guilford County, North Carolina. It was first developed in approximately 1970 and has been occupied by Piedmont Optical Co., a vision corrections device and equipment manufacturer; Style Knits, Inc. and Flynt Knits, Inc. both of which conducted textile dyeing and finishing operations; and The Color Works, Inc. and Accurate Coatings, both of which conducted commercial coating and decorative printing operations. The site became idle in January 2008. Groundwater contamination is present due, on information and belief, to past activities conducted on or in the vicinity of the site. Prospective Developer has committed itself to redevelopment of the Brownfields Property for no uses other than for custom painting and finishing.
CONBRACO FACILITY 701 Matthews-Mint Hill Rd Matthews, Mecklenburg County PD: Carlton Development	The site is the former sediment and runoff basin for the former Conbraco Facility. The site was remediated in the EPA Superfund Program and given a "No Further Remedial Action Planned (NFRAP)" status. PD intends to redevelop the site as a medical office with other commercial uses.

	
CONITRON FACILITY 3761 Old Glenola Road Trinity, Randolph Co. PD: United Furniture Industries NC, LLC	The property comprises approximately 54.8 acres and was first developed, with residential and agricultural buildings in the northeast portion, in 1966. Manufacturing commenced on the Brownfields Property in approximately 1980. Operations there have included chair, textile, mattress and boat, canoe, and kayak manufacturing. Past activities on or in the vicinity of the property have contaminated the groundwater there. Prospective Developer has redeveloped the site for furniture manufacturing, warehousing and distribution on the Brownfields Property, and plans to expand operations at the site.
CONTEMPORARY ART MUSEUM 409 West Martin Street Raleigh, Wake Co. PD: Contemporary Art Foundation	The Brownfields Property consists of 0.56 acres located at 409 West Martin Street in Raleigh, Wake County, North Carolina. It was in use for various commercial purposes, including produce distribution, metal plating and paint formulation and distribution, from the late 1920s until 1996, as a result of which soil and groundwater are contaminated at the site. The Brownfields Property has been vacant since 1997. Prospective Developer intends to initially redevelop the site as an art museum; potential additional future uses include residential, industrial and, with prior DENR approval, other commercial uses.
COSTCO Costco Wholesale Corporation 14.8 acres 2838 Wake Forest Road Raleigh, Wake County	The former Pepsi manufacturing and bottling company was located on this site until it relocated in 2002. The southeastern portion of the property covers about 2.6 acres of a former City of Raleigh 44-acre municipal landfill. The former Alcatel site is upgradient and a potential source of chlorinated solvents found in the groundwater. Prospective Developer Has built a 149,000 ft ² Costco membership warehouse and a membership gasoline station outparcel.
COTTON MILL SQUARE 801 Merritt Drive Greensboro, Guilford Co. PD: Carl Johnson	Former cotton mill and manufacturing facility with chlorinated solvent contamination in soil and groundwater. PD intends to redevelop the site in mixed commercial retail/office and residential.
COTTON MILL SQUARE ADDENDUM 801 Merritt Drive Greensboro, Guilford Co. PD: Carl Johnson	The Brownfields Property, also known as Cotton Mill Square, consists of 32.05 acres and is located at 801 Merritt Drive in Greensboro, Guilford County, North Carolina. The Property is bounded by Spring Garden Street on the north, the Southern Railroad on the south, Merritt Drive on the west, and a parcel in use as a salvage yard on the east. Environmental contamination known to exist on the Property in soil and groundwater is being investigated and remediated by Lucent Technologies, Inc., successor to the Western Electric Company who formerly owned the site and who operated an electronic circuit board and components manufacturing facility in the former cotton mill buildings from 1950 until 1976. Prospective Developer acquired the Property in 1981 and committed itself to mixed office, retail, and residential redevelopment on the site.

CRS Facility	The Brownfields Property comprises approximately 11.53
1224 Isley Drive Gastonia, Gaston Co. PD: Gastonia Investments V, LLC	acres and is located at 1224 Isley Drive, Gastonia, Gaston County, North Carolina. It carries Gaston County tax parcel number parcel 3536-26-0117 and was used for industrial uses. Prospective Developer has committed itself to redevelopment for no uses other than as an industrial, office, storage and possibly other commercial use.
CULTURAL ARTS CENTER 205 McDonald Street, and Old Braswell Library 344 Falls Road Rocky Mount, Nash Co. PD: Imperial Centre Partners, LP	The Property consists of two parcels: 270 Gay Street, the site of the closed Imperial Tobacco Plant, and 344 Falls Road, the site of the former Braswell Memorial Library. The redeveloped parcels comprise approximately 3.6 acres and are the site of the City of Rocky Mount Cultural Arts Center, which will lease the property from Prospective Developer. The 344 Falls Road parcel contains an art education center in the former library and a recital stage. The 270 Gay Street parcel houses a children's museum and planetarium, a traveling exhibit gallery, a live animal area, a science and technology gallery, a visual arts gallery, a recital stage, offices and a food service area. The soil and groundwater at the Brownfields Property are contaminated with petroleum constituents and metals.
CUMBERLAND SHOPPING CENTER 709 E. Market Street Greensboro, Guilford Co. PD: Project Homestead	Site of former shopping center and dry cleaners with chlorinated solvent-impacted soil and groundwater. PD is a not-for-profit community development corporation. The PD has performed soil remediation activities and intends to redevelop the site with affordable residential housing.
DAYCO FACILITY 2150 South Main Street Waynesville, Haywood County PD: Haywood Advancement Foundation	The property was formerly operated as a large industrial rubber manufacturer and has both chlorinated solvent and petroleum contamination in the soil and groundwater. The PD intends to redevelop the 35.942-acre site into a mixed commercial-retail development.
DEAL MOTORS 136 Merrimon Avenue Asheville, Buncombe Co. PD: Jasmine Development, LLC	The Brownfields Property is located at 136 Merrimon Avenue in Asheville, Buncombe County, North Carolina. It comprises 4.618 acres and is now idle, though it has had various occupants since the 1890s, (including, from 1969-2007, Deal Motors). Most recently a discount furniture store occupied Deal Motors' former showroom. Prospective Developer intends to redevelop the Brownfields Property for grocery store and other retail use, and for entertainment venues, offices and contiguous parking areas and service drives.
DIXIE TRUCKING 3606 N. Graham Street Charlotte, Mecklenburg Co. PD: M.H.O.C., LLC	The Property (Tax Parcel Identification Number 08508202) is located at 3606 North Graham Street, Charlotte, Mecklenburg County, North Carolina and comprises 16.25 acres. It is the former site of a Dixie Trucking Co. facility. PD has committed itself to redevelopment of the Brownfields Property for no uses other than as a trucking terminal or for other industrial purposes.

DON CHRISTIAN PROPERTY Main Street Carrboro, Orange County PD: Main Street Properties DOUBLE OAKS APARTMENTS	This approximately 0.5-acre underused site had been in use as a bulk oil facility and gas station since the 1920s and is currently in use as an auto repair shop. The site contains petroleum hydrocarbon impacts in soil and groundwater. PD intends to reuse the property in commercial/retail use as part of the renovation and expansion of the existing, adjoining shopping center. The Brownfields Property is located at 2623 Double Oaks
2623 Double Oaks Road & 2542 Horne Drive Charlotte, Mecklenburg Co. PD: Double Oaks Development, LLC	Road and 2542 Horne Drive, Charlotte, Mecklenburg County, North Carolina; it includes 14 parcels comprising approximately 61.267 acres. Prospective Developer plans to redevelop it for no other use than those allowed by Land Use Restriction 1 below. The Brownfields Property has been in residential and commercial use since being developed in the 1950s, and is surrounded by land in commercial, retail and green space (formerly landfill) use. The Brownfields Property's groundwater is contaminated.
DUKE POWER MGP 321 e. Friendly Ave. Greensboro, Guilford Co. PD: Weaver Foundation, Inc.	The property is a 3.9-acre portion of a former Duke Energy manufactured gas plant site. The site soil and groundwater are contaminated with coal tar constituents. Remedial activities, including excavation of contaminated soil and groundwater investigation and monitoring, have been conducted at the site by Duke Energy under the jurisdiction of the Inactive Hazardous Site Branch of DENR's Superfund Section. Prospective Developer intends to reuse the property for parking, office, nonprofit services, retail, higher education, and for high-density residential above the ground floor.
DURHAM CENTRAL PARK COHOUSING 128 & 132 Hunt Street Durham, Durham County PD: Durham Central Park Cohousing Community	The Brownfields Property comprises 0.582 acres at 128 and 132 Hunt Street in Durham, Durham County, North Carolina. The site was first developed in the early 1900s for residential use. A warehouse was constructed at 128 Hunt Street in 1980 and is leased by a manufacturer of custom electrical power supplies for model trains. In 1960, the 132 Hunt Street parcel was developed as a tire replacement and automotive repair facility that does business as Tire King of Durham. Tire King moved to a new location, leaving 132 Hunt Street currently in disuse. Contamination exists at the Brownfields Property as a result of past operations conducted on or in the vicinity of the site. Prospective Developer intends to redevelop the Brownfields Property for high-density residential use, to include a multi-story 24-unit cohousing condominium building.
DYNATECH INDUSTRIES 2213 Toomey Avenue Charlotte, Mecklenburg Co. PD: R. G. Automation, Inc.	Former plating facility with metals-impacted soil and groundwater. EPA conducted soil removal activities at the site and has classified it as NFRAP. PD intends to redevelop the property for use as mixed office/retail complex.

EAST GANNON PROPERTY	This property consists of four parcels of land totaling 1.75
102 East Gannon Avenue Zebulon, Wake Co. PD: Berkshire-Hudson Capital XI, LLC	acres with four existing structures (former restaurant, current auto sales, auto service garage and hair salon). Site planned to be redeveloped into a stand-alone Eckerd Drug Store, with other surrounding complimentary retail tenants. Soil and groundwater are contaminated with petroleum constituents from above-ground storage tanks used by previous gas station.
EAST PARK – BOYER 1607 E. 4 th Street Charlotte, Mecklenburg Co. PD: Torrence Street Partners, LLC	Approximately 0.39-acre parcel that is a portion of the East Park Development Project, with known chlorinated solvent and gasoline contamination. PD intends to redevelop the site as a pedestrian urban infill multiple-use development with commercial, residential, recreational and common open space. The site is part of the City of Charlotte's East Park re-development zone.
EAST PARK – CRAVER 1609 Elizabeth Avenue Charlotte, Mecklenburg Co. PD: Providence Road Land Partners, LLC	Approximately 0.65-acre parcel that is a portion of the East Park Development Project, with known chlorinated solvent and gasoline contamination. PD intends to redevelop the site as a pedestrian urban infill multiple use development with commercial, residential, recreational and common open space. The site is part of the City of Charlotte's East Park re-development zone.
EAST PARK – DOROTHY HALL 1423 E. 4 th Street Charlotte, Mecklenburg Co. PD: 1427 East Fourth Street, LLC	Approximately 0.8-acre parcel that is a portion of the East Park Development Project, with known chlorinated solvent and gasoline contamination. PD intends to redevelop the site as a pedestrian urban infill multiple-use development with commercial, residential, recreational and common open space. The site is part of the City of Charlotte's East Park re-development zone.
EAST PARK – JOAL REALTY 1534 Elizabeth Avenue Charlotte, Mecklenburg Co. PD: Joal Realty	Part of the 24-acre site encompassing a six-block area with known chlorinated solvent contamination. PD intends to redevelop the site as a model for urban infill mixed-use development with an emphasis on the needs of pedestrians in an urban setting. The site is part of the City of Charlotte's East Park re-development zone located between the CBD and the historic residential neighborhoods of Elizabeth and Myers Park.
EAST PARK – KOSSOVE 1515 E. 4 th Street Charlotte, Mecklenburg Co. PD: David Kossove	Part of the 24-acre site encompassing a six-block area with known chlorinated solvent contamination. PD intends to redevelop the site as a model for urban infill mixed use development with an emphasis on the needs of pedestrians in an urban setting. The site is part of the City of Charlotte's East Park re-development zone located between the CBD and the historic residential neighborhoods of Elizabeth and Myers Park.

ECUSTA 1 Ecusta Road Pisgah Forest, Transylvania Co. PD: Ecusta Business Development Centers, LLC ECUSTA Tract G 1 Ecusta Road Pisgah Forest, Transylvania Co. PD: Davidson River Village, LLC	In its prime, this 540-acre site was the world's largest non-wood pulp and specialty paper manufacturing facility. Closed since late 2002, the site has known metals, caustic and solvent contamination. PD intends to re-start flax pulping operations and to market the pulp to paper manufacturers. PD may also undertake other uses of site buildings and facilities, including office space and possible use of excess wastewater treatment capacity by local municipalities. The Brownfields Property comprises 12.99 acres, was a part of an assemblage comprising approximately 527 acres (the "Ecusta Mill") and has been designated "Tract G." Decades of industrial activity at the Ecusta Mill began with the manufacture of cigarette papers in the late 1930s. Tract G was farm land or undeveloped until approximately 1963,
	and by 1978 it was used for overflow Ecusta Mill parking. Prospective Developer intends to redevelop the Brownfields Property for residential, hotel, retail and office use, the activities set forth in Land Use Restriction 1.f. below, and any other commercial uses approved in writing by DENR in advance.
ELECTRONICS COMPONENTS CORP. 513 S. Dudley Street Burgaw, Pender County PD: MoJo Properties, LLC	The approximately 5-acre site was first developed in 1966 as a facility for manufacturing small transformers. The property was idled in 1999. Site groundwater is contaminated with chlorinated solvents. Prospective Developer intends to reuse the site to manufacture sound equipment and other music-related equipment.
ELK MOUNTAIN LANDFILL Elk Mountain Road Woodfin, Buncombe Co. PD: Town of Woodfin	The property consists of approximately 156 acres of land and improvements located west of U.S. Highway 19 and approximately one mile north-northeast of downtown Woodfin, Buncombe County, North Carolina. Portions of the site were first developed in approximately 1970 as a municipal landfill. The landfill was operated by the City of Asheville, North Carolina, under a lease from the Rhodes estate, the property owner at the time. The landfill was closed in the early 1980s. Prospective Developer purchased the site in 1985 from the Rhodes estate, and, in the late 1990s, redeveloped the former landfill portion of the Brownfields Property into a 9-hole municipal golf course. The golf course was closed in 2002. Prospective Developer intends to sell the Property for redevelopment into a mixeduse residential and commercial community and, on the portion of the Brownfields Property formerly used as a municipal landfill, recreational open space, parking areas, roadways, utility corridors, ball fields, lights, walking paths and a possible golf course with associated amenities such as tennis courts and a clubhouse, or other features or structures.
ERWIN SQUARE 2211 Hillsborough Road	This approximately 6-acre property is a portion of a decommissioned former Burlington Industries site, other
ZZ I I I IIII SDUI UUGII NUAU	uecommissioned former burnington mudstnes site, other

Durham, Durham Co. PD: WP East Acquisitions, LLC	portions of which have already been redeveloped. There is known chlorinated solvent contamination in groundwater, and these impacts are being addressed under an approved Division of Water Quality corrective action plan. PD intends to redevelop the site in high-density residential use.
FABRICTEX 376 Clarks Creek Road Lincolnton, Lincoln County PD: CCR Real Estate Holdings, LLC	The Brownfields Property consists of approximately 14.7 acres and is located at 376 Clarks Creek Road in Lincolnton, Lincoln County, North Carolina. The site was in use for farming until 1981, when it was initially developed for industrial uses. Fabrictex, a textile dyeing, knitting and finishing business, operated at the site from 1983 until 2004, when Fabrictex ceased operations and closed the facility. Environmental contamination exists in soil at the Brownfields Property from past operations conducted there. The site has been redeveloped by Prospective Developer for textile knitting and finishing operations.
FERGUSON ENTERPRISES 101 W. Tremont Avenue Charlotte, Mecklenburg Co. PD: Tremont Partners, LP	The Property comprises approximately 2.88 acres and is currently the site of a warehouse and showroom operated by Ferguson Enterprises, Inc. Prospective Developer intends to effect redevelopment of the Property that will consist of a multi-story building containing luxury residential units with amenities, as well as retail, office and other commercial uses, and a parking structure. Groundwater is contaminated at the Brownfields Property due to past activities on an adjacent upgradient property known as the "Parks-Cramer Site."
FIELDCREST BLANKET MILL 206 Warehouse Street Eden, Rockingham County PD: Riverwalk Development, LLC	The Property is located along the Smith River in Eden, Rockingham County, North Carolina. It includes the sites of two former textile mills and nearby residential properties, and comprises 18.439 acres. Prospective Developer plans a mixed-use redevelopment, which may include a hotel and conference center, museum, arts and crafts studios, office space, theater, restaurants, retail space, warehousing and open public space in the form of a greenway and park along the river. The redevelopment plan also includes preservation and reuse of the historic and architecturally significant Nantucket textile mill. Groundwater at the site is contaminated with chlorinated solvents.
FISHBURNE EQUIPMENT Airport Road Arden, Buncombe Co. PD: R. & P. Van Praag	Former metal fabrication and tobacco press manufacturing facility with suspected VOC contamination in soil and groundwater, based on detection of these compounds on adjoining, downgradient property, the former Buncombe County landfill. PD intends to redevelop the site for light manufacturing/assembly, warehousing, and public storage uses.

FLEMINGTON LANDFILL US Hwy 421 North Wilmington, New Hanover Co. PD: Cape Fear Soccer Association	Site of a closed (1979), privately operated domestic and industrial solid waste landfill with VOC-impacted soil and groundwater. Intended reuse is for a soccer complex. This is the first former landfill property proposed for redevelopment under the NC brownfields statute, and the project's feasibility and technical challenges are being carefully evaluated.
FLORENCE MILL 186 Mill Street Forest City, Rutherford County PD: Florence Mill Redevelopment	Consisting of approximately 8.2 acres, the Florence (Cone) Mill is a former industrial mill that went out of business in 2001. The property also has a number of former mill warehouses that are vacant, as well as dry cleaner properties that are separate from the Cone Mill but included in Prospective Developer's submittal. Site impacts include petroleum contaminated soil and PCE impacts to site soil and groundwater. The PD intends to redevelop the property into a town hall, residences, restaurant, cinema, and pavilion with open space.
FLYNT FABRICS MILL PROPERTY 202 S. Nash Street Hillsborough, Orange County PD: Falk Companies	Former Flynt Fabrics, a textile dyeing and finishing operation, closed in late 2000. Potential, but not confirmed, contamination at the site includes asbestos, lead, peroxide, acetic acid, #5 fuel oil, dyes, salts, bleaches, cleaners, and oils. Prospective Developer desires to purchase the old mill and parking portion of the Property and redevelop it in residential use.
FONTAINE 5 th WHEEL 3883 South Church Street Rocky Mount, Nash County PD: New Standard Corporation	This former metals fabrication/manufacturing facility has been vacant since 2001 and the property contains chlorinated solvent and petroleum contamination in soil and groundwater. Prospective Developer intends to reuse the three site buildings for metal stamping, fabrication and assembly operations.
FOOD LION Waughtown & Sprague Streets Winston-Salem, Forsyth Co. PD: Food Lion, Inc.	A new large supermarket placed on the site of an abandoned grocery store in urban Winston-Salem. Project had strong community support as a quality of life issue as the community had no supermarket. Land use restrictions for chlorinated solvent contamination in groundwater. Brownfield Assessment determined the source to be nearby drycleaner.
FULFLEX, INC. PROPERTY 500 E. 7 th Street Scotland Neck, Halifax County PD: Town of Scotland Neck	Approximately 20-acre property contains a vacant 100,000 SF building, the site of rubber product manufacturing until 2002. Fulflex is the responsible party and is currently working with the Aquifer Protection program to remediate a petroleum and chlorinated solvent plume. The town plans to make site improvements to attract a new manufacturing tenant, who will purchase the site at a reduced rate if they bring enough jobs to the area.

GARCO 2242 Carl Drive Asheboro, Randolph Co. PD: P & R Development, LLC	The Brownfields Property is located at 2242 Carl Drive, Asheboro, Randolph County, North Carolina. It comprises approximately 12 acres and was formerly the site of a Klaussner Furniture Industries, Inc. assembly plant. Prospective Developer intends to use the Brownfields Property for commercial and industrial environmental services that include non-hazardous waste management and recycling operations, among which may be waste-to-energy operations. The site is adjacent to property containing a groundwater contamination plume believed to extend onto the Brownfield property.
GATEWAY AT OLD SALEM 1198 S. Broad Street Winston-Salem, Forsyth County PD: Southeast Gateway Ventures	Project size is approximately 51 acres. The property is planned for mixed-use redevelopment including offices, commercial/retail space, residences, a YWCA, a private school and parking. Contamination is from a former Duke Power Plant substation (PCBs, PAHs in soil) and groundwater contamination from a number of sources, mainly petroleum but with a few chlorinated solvents. Cleanup of contamination at the Duke Power facility under the Inactive Hazardous Sites Program is almost complete. The Duke Power site comprises only a portion of this large brownfields redevelopment project.
GENERAL WOOD 1901 Wood Treatment Road Leland, Brunswick County PD: Leland Land, LLC	A 120-acre utility pole treatment facility (creosote, chromated copper arsenate (CCA) and pentachlorophenol (PCP)) under Chapter 11 bankruptcy that is currently under RCRA jurisdiction. PD's intent is to be able to distinguish old from new contamination and then continue with pole treatment (CCA and PCP only). Groundwater contamination mainly associated with creosote and petroleum. Metal and PCP contamination in soil.
GLENCOE MILL 2362 River Road Burlington, Alamance Co. PD: Historic Preservation Foundation of NC	The Property comprises 7.04 acres and is located at 2362 River Road in Burlington, Alamance County, North Carolina. A textile mill operated on the Brownfields Property from 1880 until 1954, as did a hydroelectric plant from 1880 until 1996. From 1954 through the late 1990s, numerous businesses were housed in the site buildings, the most recent having been a metal salvage business and the hydroelectric plant-related business operations. The property contains an abandoned textile mill, picker house, napper house, dye house, cotton storage sheds, machine shop and textile warehouses. The site is adjacent to a historic mill village. Both the village and the mill complex are listed on the National Register of Historic Places. Contamination exists in soil, groundwater and stream sediment at the Property as a result of past site operations. Plans are to redevelop the Brownfields Property with a mix of commercial, office, light industrial, storage/warehouse, institutional and/or residential uses.

GOLDEN BELT MFG 900 E. Main & 400 E. Elm St. Durham, Durham Co. PD: Edgemont Realty, LLC	The Property consists of 5.478 acres and is located at 807 East Main Street in Durham, Durham County, North Carolina. In 1887, Golden Belt Manufacturing Co. constructed a textile mill on the Brownfields Property that consisted of at least 10 buildings in which it produced cotton bags, sheeting and hosiery. Golden Belt Manufacturing Co. operated on the Brownfields Property until 1996. Contamination exists in soil and groundwater at the site as a result, based on information and belief, of past site operations. Prospective Developer intends to redevelop the Property for mixed-use that may include office, high-density residential, retail, light manufacturing, institutional and, with prior written DENR approval, other commercial use.
GRIFFITH STREET PROPERTY	Prior industrial operations resulted in soil and groundwater
565 Griffith St. & 536 Jetton St.	contamination by petroleum and VOCs. The PD plans to
Davidson, Mecklenburg Co. PD: Five Six Five, LLC	redevelop the facility as a charter school and as retail and commercial space.
GUILFORD MILLS	A 55-acre site containing former textile manufacturing
W. Wendover Avenue	facility with known VOC contamination in soil and
Greensboro, Guilford Co.	groundwater. PD intends to redevelop the property in
PD: Wendover Crossing, LLC	mixed retail uses. Public benefits include the creation of an
	estimated 500 jobs and substantial tax rolls increases.
GUILFORD MILLS – HORNADAY 5644 Hornaday Road Greensboro, Guilford Co. PD: Tower Investments, LLC	The Property consists of approximately 30.23 acres and is located at 5644 Hornaday Road in Greensboro, Guilford County, North Carolina. Soil and groundwater contamination exist at the site as a result of past operations conducted thereon, which included the manufacture of textiles and textile machinery. Prospective Developer intends to initially redevelop the site for light industrial uses, such as warehousing or light manufacturing, possibly followed, within three (3) to five (5) years, by mixed retail/office redevelopment (rezoning allowing).
GUILFORD MILLS - W.	A 19.8-acre vacant textile facility with ancillary buildings.
MARKET STREET 4925 W. Market Street	Minor groundwater contamination associated with former underground storage tanks. Other non-UST contamination
Greensboro, Guilford County	has been documented but information has not yet been
PD: Kim's Greensboro Real	sent to us. PD plans to use the site for general commercial
Estate, LLC	property.
HAMILTON PROPERTY 216 Dunavant Street Charlotte, Mecklenburg Co. PD: Rush Family, LLC	A small, dilapidated property bought for the expansion of Cost Effective Maintenance Inc., a small business in the South End area of Charlotte. Expansion into this property allowed CEM to stay in Charlotte instead of move to suburbs. Land use restrictions for chlorinated solvent contamination in groundwater.

HANESBRANDS THEATRE 201 N. Spruce St. Winston-Salem, Forsyth Co. PD: The Arts Council HARRIS AUTO & BODY SHOP 2300 Statesville Avenue Charlotte, Mecklenburg County PD: Charlotte-Mecklenburg Housing Partnership	The Brownfields Property comprises approximately 0.46 acres and is located at 201 North Spruce Street, Winston-Salem, Forsyth County, North Carolina. Its previous uses have included automotive sales, service and repair businesses, and most recently an AC Delco automotive parts and service store. Groundwater at the site is contaminated with low levels of chlorinated solvents from past activities at the site. Prospective Developer plans to redevelop the site as a multi-purpose venue that can be configured to include a 300-seat theater and associated practice rooms, classrooms and office space, and that hosts events including theater, music and dance performances, film screenings, workshops, parties, fundraisers, lectures and readings. The Brownfields Property is located at 2300 Statesville Avenue, in Charlotte, Mecklenburg County, North Carolina. It comprises approximately 1.19 acres and was formerly the site of the Harris Auto & Body Shop and various commercial uses. It is surrounded by land in residential use. The parcel's groundwater and soil are contaminated. Prospective Developer plans to redevelop the parcel for residential, office, retail and, if DENR issues prior written approval, other commercial uses.
HENREDON SITE/MORGANTON HEIGHTS 400 Henredon Drive Morganton, Burke County PD: Morganton Retail Investment, LLC	The Brownfields Property is located at 400 Henredon Drive and 500 Hopewell Road, Morganton, Burke County, North Carolina. It comprises approximately 103.652 acres on which a Henredon Furniture Industries, Inc. plant formerly operated. Prospective Developer plans to redevelop the Property as a retail shopping center with several anchor tenants, small shop space and several outparcels. Office, hotel and residential uses may be included in the future.
HILEMN LABS 3125 Spring Garden Street Greensboro, Guilford Co. PD: VIC, Inc.	The property consists of approximately 0.9 acres and was formerly used in the manufacture of mirrors from 1958 to 2004. The property improvements comprise approximately 16,000 square feet in three contiguous buildings. The original building was constructed in 1958 and saw additions added through the mid-1970s. Site groundwater and soil vapor are contaminated with chlorinated solvents from past site uses. Prospective Developer has redeveloped the site for sign manufacturing and marketing.
HILLSBOROUGH VENTURES 3011 Hillsborough Street Raleigh, Wake Co. PD: Hillsborough Ventures, LLC	Project involves redeveloping an area of parking lots and dilapidated, underused retail structures. Land use restrictions are in place for the petroleum hydrocarbon and chlorinated solvent contamination in soil and groundwater. PD intends to redevelop the property as mixed residential (private student dormitory for N.C. State University) and retail complex.

HILLSBOROUGH VENTURES ADDITION 3 Concord St, 24 McKnight Ave, 3101 Stanhope Dr Raleigh, Wake Co. PD: Hillsborough Ventures, LLC HISTORIC BILTMORE VILLAGE II/RANKIN PATTERSON OIL 1 Fairview Road Asheville, Buncombe County PD: Historic Biltmore Village II,	Prospective developer added acreage to the footprint of original Hillsborough Ventures project, which involves redeveloping an area of parking lots and dilapidated, underused retail structures adjacent to N.C. State University for mixed residential (private student dormitory) and retail uses. The Brownfields Property is located at 1 Fairview Road, Asheville, Buncombe County, North Carolina. It comprises 1.26 acres and is the site of a former bulk petroleum storage and distribution facility. Prospective Developer intends to redevelop the Property for no uses other than for
LLC	retail, office, hospitality, restaurant, parking (with associated drives) purposes, and, if DENR issues prior written approval, other commercial purposes.
HISTORIC COTTON MILL 191 Riverside Drive Asheville, Buncombe Co. PD: RiverLink, Inc.	A 2.63-acre site formerly occupied by a cotton mill that operated from the 1900s but has been abandoned for many years. PD will conduct environmental assessment to determine if the site has any contamination. PD intends to redevelop the site in mixed commercial/retail and residential uses. This project is part of the Asheville French Broad Riverfront Plan.
HOLLAR HOSIERY 883 Highland Avenue Southeast Hickory, Catawba County PD: Hollar Hosiery Investments, LLC	The Brownfields Property is located at 883 Highland Avenue Southeast, Hickory, Catawba County, North Carolina. It comprises 2.07 acres and has historically been used for hosiery mill operations. It contains a large brick warehouse constructed in three (3) sections. Prospective Developer intends to redevelop the Property for no uses other than residential, light manufacturing (including without limitation a brewery), higher education, office, retail and, if DENR issues prior written approval, other commercial purposes, all of which may only occur in conformance with all land use restrictions below.
HOME DEPOT – SOUTH BOULEVARD 4750 South Boulevard Charlotte, Mecklenburg County PD: CNR Properties, RLLLP	A 12-acre site currently occupied by a produce grocer and office rental store (1 acre), parking (7 acres), abandoned plant nursery (1 acre); the rest is undeveloped. Operations at adjacent Academy Steel Drum (ASD) from 1947-69 included the disposal of wastes and sludge from drums into pits/lagoons. The location of the lagoons and overflow drainage is suspected to have been partially on subject property. After ASD burned in 1969 the property was thoroughly re-graded with contaminated soil moved around. Elevated concentrations of lead, chromium, and PCBs in soil along with lead, 2-chlorophenol, and trichloroethene. PD plans to lease property to Home Depot for construction of a new Home Depot home improvement retail store.

HONDROS PROPERTY 9101 & 9111 Nations Ford Rd. Charlotte, Mecklenburg Co. PD: Arrowood Nations Ford Property, LLC	The property comprises approximately 16 acres. Prospective Developer intends to effect the redevelopment of the property for retail, other commercial purposes and for residential use. Groundwater and soil vapor are contaminated at the site due, on information and belief, to past activities on surrounding properties.
HUGHES SUPPLY PROPERTY 1927 S. Tryon St. Charlotte, Mecklenburg County PD: 127 Tryon Investors, LLC	The Brownfields Property is located at 1927 South Tryon Street, Charlotte, North Carolina, where Hughes Plumbing Supply, Ltd. formerly operated. It carries Mecklenburg County tax parcel number 12101204, and was used for office and warehouse purposes. The Brownfields Property is surrounded by land in commercial and industrial use. Prospective Developer's redevelopment plans for the Brownfields Property include retail and office use, with ground level use restricted to parking
HUTCHINSON SHOPPING CENTER 2030 North Graham Street Charlotte, Mecklenburg Co. PD: MV Graham II, LLC	The Brownfields Property is located at 2030 North Graham Street, Charlotte, North Carolina. The parcel is currently the site of Hutchinson Shopping Center, which has approximately 15 tenants and contaminated soil and groundwater. The surrounding area is in commercial and industrial use. Prospective Developer plans to redevelop the Brownfields Property for residential use.
INDUSTRIAL PLASTICS 4810 Clover Road Greensboro, Guilford County PD: Standard Tools & Equipment	The site comprises 17.77-acres and had a variety of industrial operations since the 1970s. The PD intends to redevelop the Brownfields Property for non-residential commercial and/or industrial uses.
KIDD LANE BATTERY DISPOSAL 3607 Kidd Lane Charlotte, Mecklenburg Co. PD: Joshua's Farm	Abandoned dairy farm with historical lead battery disposal operations. The approximately 1-acre parcel is adjacent to a 22-acre horse & animal farm area for the Joshua's Farm Operations. The site has a limited area with lead contamination in the surficial soils. PD intends to redevelop the area as a parking lot for the horse and animal farm operations.
KINGS ARMS APARTMENTS 1209 Charles Boulevard, 606 East 11 th Street O Charles Street 504 East 12 th Street 508 East 12 th Street 510 East 12 th Street 600 East 11 th Sthreet Greenville, Pitt County PD: University Residences - ECU, LLC	The Brownfields Property comprises 15.81 acres that include seven (7) contiguous parcels bearing Pitt County Tax PIN numbers 4687-47-7826 (Tract 1), 4687-48-7327 (Tract 2), 4687-48-5458 (Tract 3), 4687-48-3139 (Tract 4), 4687-48-3199 (Tract 5), 4687-48-4159 (Tract 6) and 4687-48-6547 (Tract 7) at street addresses Respectively, the parcels' addresses are 1209 Charles Boulevard, 606 East 11 th Street, O Charles Street, 504 East 12 th Street, 508 East 12 th Street, 510 East 12 th Street, and 600 East 11 th Street, in Greenville, Pitt County, North Carolina. Historically, the parcels' use has been residential, in single- and multi-family buildings, with some institutional use. Prospective Developer plans to redevelop the Brownfields Property for high density residential purposes.

LEARY BROTHERS STORAGE CO. 101 Virginia Road Edenton, Chowan Co. PD: Virginia Road, LLC	The Brownfields Property consists of approximately 4.2 acres and is located at 101 Virginia Road in Edenton, Chowan County, North Carolina. Among the former uses of the land are as the site of an agricultural supply and storage business, a retail florist and a warehouse for tires. Low levels of arsenic from, it is believed, releases of fertilizer compounds, have been detected in the Brownfields Property's soil and groundwater. The Brownfields Property has been idle since its structures suffered damage as a result of Hurricane Isabel in September 2003. Prospective Developer owns the Brownfields Property and plans to sell it for the purposes of redevelopment for retail, commercial and office use.
L. I. Building 449 Trollingwood Road Haw River, Alamance Co. PD: L. I. Building, LLC	The Brownfields Property is located at 449 Trollingwood Road, Haw River, Alamance County, North Carolina. Prospective Developer plans to redevelop it for industrial, sales/distribution and, with prior written DENR approval, other commercial use. The site was developed in 1967, and used from that time until 1973 as a textile knitting facility. Hose manufacturing has occurred on the Brownfields Property since 1973.
LEWITH TEXTILE 3539 Wilkinson Boulevard Charlotte, Mecklenburg Co. PD: CMDC Wilkinson No. 1, LLC	Project involves the redevelopment of 50+ acres of abandoned and underused commercial and industrial property, including the former Lewith Textile facility. Contaminants include Petroleum hydrocarbon and chlorinated solvents in soil and groundwater. PD intends to redevelop the site as an industrial park for light manufacturing and warehousing/distribution.
LOWES OF NORTH HICKORY 1430 2 nd Street NE Hickory, Catawba Co. PD: Lowe's Home Centers, Inc.	The property comprises 13.818 acres, including all or portions of seventeen (17) contiguous tax parcels, in Hickory, Catawba County, North Carolina. A retail home improvement store and stormwater retention pond have been constructed at the site. Prospective Developer has committed itself to redevelopment of the Brownfields Property for no uses other than the subject retail home improvement store (or other retail or office use), with associated outside storage areas, parking areas, a stormwater detention pond, and related open landscaped areas. The Brownfields Property's soil and groundwater are contaminated, due, on information and belief, to the site's prior use for a hosiery mill that included dye operations.
MALLARD CREEK 3021 Driwood Court Charlotte, Mecklenburg Co. PD: Colonial Realty, Ltd.	A 21-acre site adjacent to former auto service station and chainsaw service center operations. Petroleum hydrocarbon and chlorinated solvent contamination in groundwater, sourced from underground and aboveground storage tanks releases on the adjacent site, has migrated onto the subject property. PD intends to redevelop the property as an apartment complex.

MCGILL PROPERTY 5860, 5862, 5864 & 5866 Yadkin Road Fayetteville, Cumberland County PD: Yadkin Road Land Co., LLC	The Brownfields Property is located at 5860, 5862, 5864 and 5866 Yadkin Road in Fayetteville, Cumberland County, North Carolina. Prospective Developer plans to redevelop it for rental storage, office and retail use, and possibly other commercial use if approved by DENR. The Brownfields Property was used by various automotive repair businesses from approximately 1973 until 2010.
MERCHANDISE MART 2500 E. Independence Blvd. Charlotte, Mecklenburg Co. PD: The Park Ministries, Inc.	The Brownfields Property comprises approximately 34 acres and is located at 2500 Independence Boulevard (the surrounding streets are East Independence Boulevard, Colonnade Drive, Briar Creek Road and Madeleine Avenue) in Charlotte, Mecklenburg County, North Carolina. Prospective Developer has committed itself to redevelopment for no uses other than as a religious center that would be known as "The Park." The Park would be used for a religious center, office, restaurant, retail and wholesale purposes, a conference/ exhibition center, trade shows, educational/training programs and charity events.
MIDCAL ALUMINUM 4933 Brookshire Blvd. Charlotte, Mecklenburg Co. PD: G3 Enterprises, Inc.	The Brownfields Property is located at 4933 Brookshire Boulevard, Charlotte, Mecklenburg County, North Carolina and carries tax parcel identification number 03907111. Prospective Developer, its former owner, has sold it to a North Carolina general partnership, the Walthom Group, for use as a recycling facility. Groundwater is contaminated at the Brownfields Property due, on information and belief, to past activities at surrounding properties.
MIDTOWN MALL 401 South Independence Blvd. Charlotte, Mecklenburg Co. PD: Midtown Redevelopment	The Brownfields Property consists of two (2) parcels located at 401 South Independence Boulevard and 431 South Kings Drive, Charlotte, North Carolina; they bear Mecklenburg County tax parcel identification numbers 12522701 and 12522801, respectively. The Brownfields Property comprises approximately 10.3 acres and is the site of the former Midtown Square Mall. Prospective Developer intends to effect mixed-use redevelopment of the Brownfields Property that may include commercial, retail, office, residential and institutional uses, as well as parking structures and open space. Groundwater and soil are contaminated at the Brownfields Property due to past activities.

MITCHELL'S FORMAL WEAR 115-145 Scaleybark Road Charlotte, Mecklenburg Co. PD: Crosland Centre Associates	The Brownfields Property is located at 115-145 Scaleybark Road in Charlotte, Mecklenburg County, North Carolina. The affected parcels are, for tax purposes, #14905468B and a portion of #14905468A. Redevelopment of the site in conformance with the Land Use Restrictions below is planned. Groundwater and soil are contaminated at the Brownfields Property due, on information and belief, to drycleaning conducted by former occupant Mitchell's Formal Wear. In 2002, the site was certified for entry into DENR's Dry-Cleaning Solvent Clean-up Act Program and assigned number 060-005.
MODEL LINEN PD: QUB Studios 120 West Lewis Street Greensboro, Guilford Co. PD: QUB Studios	The site was used to manufacture wood stoves and has low levels of chlorinated solvents in the groundwater. The site will be redeveloped as a photographic studio and other commercial space.
MOORESVILLE CROSSROADS 465, 479, 481 & 485 River Highway Mooresville, Iredell County PD: MPG Mooresville, LLC	The Brownfields Property is located at 465, 479, 481 and 485 River Highway, Mooresville, NC. The property is comprised of approximately 6.9 acres composed of a coal combustion by-products structural fill. MPG Mooresville LLC proposes to use the property for retail, office, restaurant and possibly other commercial purposes.
MTE HYDRAULICS 105 Chickasaw Road (intersection of Chickasaw Rd. & Pearson's Turnpike (state Hwy 2663) Gastonia, Gaston County PD: Liberty Land, LLC	A 9.76-acre parcel in Gastonia. The site has known soil and groundwater impacts from historical site operations, which included the manufacturing of hydraulic components and brake pads and other uses. Prospective Developer intends to upgrade the property for manufacturing purposes and additional commercial use.
NACCO 2040 Morganton Boulevard Lenoir, Caldwell County PD: SV Lim Holdings, LLC	The Brownfields Property is located at 2040 Morganton Boulevard in Lenoir, Caldwell County, North Carolina. It comprises 27.55 acres and is the site of a facility that manufactured masts, hydraulic cylinders for forklifts, and electric motors there from1978 until 2004. Prospective Developer purchased the Brownfields Property in 2005 and has used it for warehousing. Prospective Developer intends to sell the tract for retail, office, light manufacturing, warehouse, roadway and parking redevelopment, and additional commercial uses with prior written DENR approval.
NATIONAL TEXTILES 100 Reep Drive Morganton, Burke Co. PD: Reep Drive, LLC	This former textile plant has contaminated soil and groundwater, likely from previous operations which included two drycleaning machines to clean textiles with perchloroethylene. The approximately 32-acre site will be redeveloped by the PD as a furniture manufacturing facility.

N.C. EQUIPMENT COMPANY 3101 Hillsborough Street Raleigh, Wake Co. PD: Rose Mary Development, LLC	The property consists of approximately 2.04 acres at 3101 Hillsborough Street, Raleigh, Wake County, North Carolina. The land was first developed in 1949 as the headquarters of North Carolina Equipment Company, a heavy equipment sales and service business. The site has been idle since December 2001. Groundwater contamination is present on the Brownfields Property, attributable, on information and belief, to past activities on or in the vicinity of the tract. Prospective Developer intends to redevelop the site for office space and commercial uses, including retail sales.
N.C. EQUIPMENT CO. II 5 & 7 Rosemary Street and 3112 Stanhope Ave. Raleigh, Wake Co. PD: Rose Mary Development, LLC	The Property consists of 0.99 acres located at 5 & 7 Rosemary Street and 3112 Stanhope Ave. in Raleigh, Wake County. The land had been in residential use since the mid- 1930s. Groundwater contamination exists at the property, attributable to past commercial activities that have occurred in the vicinity of the site. PD intends to redevelop the property for use exclusively as a parking lot that will support the redevelopment that has taken place on the adjoining former N.C. Equipment Co. brownfields property.

NEWMAN MACHINE

801A Spring Garden Street, 702 Fulton Street, 507 Houston Street, Greensboro, Guilford County PD: University Residences – Greensboro, LLC The Brownfields Property consists of approximately 10.22 acres that include three (3) parcels bearing Guilford County Tax PIN numbers 7864331862 (Lot 1), 7864336768 (Lot 2) and 7864346003 (Lot 3). Respectively, the parcels' addresses are 801A Spring Garden Street, 702 Fulton Street and 507 Houston Street, Greensboro, Guilford County, North Carolina. The Brownfields Property was initially developed for residential use in the late 1800s. Newman Machine Company, a manufacturer of woodworking equipment for the pulp and paper industry, began operations at the site in 1906. That company ceased operations in 2008. Soil and groundwater contamination, believed to have resulted from past operations and activities at the Property, exist at the Brownfields Property. Prospective Developer razed all buildings at the Brownfields Property and has committed itself to redevelopment of the site for no uses other than as a multi-family apartment complex.

NORTH COLLEGE STREET PROPERTY

900 N. College Street Charlotte, Mecklenburg Co. PD: SilverGirls, LLC The Property comprises approximately 0.85 acres. It is bordered to the north by the former location of a Holiday Inn motel, to the south and southeast by railroad tracks and the site of the former Consolidated Metals facility (the subject of N.C. Brownfields Project No. 07009-03-60, now in residential use), to the east by land in commercial use, and to the west by Brookshire Freeway/Interstate I-277. From the 1900s through the 1960s, the Property's only use was as the location of a single family residence; the southern portion of the Property also formerly contained a railroad right of way that was present as early as 1911. Since the mid-1960s, the site has been idle and vacant, other than a large billboard that has been present since the 1990s. Prospective Developer's redevelopment plans for the site include residential, retail and other commercial use.

NU-TREAD TIRE

545 Foster Street, Durham, Durham County PD: Durham CREDO-1, LLC The Brownfields Property is located at 545 Foster Street, Durham, North Carolina. The property comprises approximately 0.37 acres and is the former site of one (1) 1,600-square foot building with ground floor and walk-in basement levels. The building was demolished in 2007 and 2008. The site was used for automotive maintenance and repair purposes from the mid-1940s to 2006. The most recent occupant of the property was Nu-Tread Tire, which conducted heavy duty truck tire services at the site. Prospective Developer proposes to redevelop the property for high-density residential, office and retail use, with associated parking.

OLD PINEVILLE ROAD	The property consist of a parcel at 4928 Old Pineville Road
4928 Old Pineville Road	and a parcel at 649 Scholtz Road, both in Charlotte,
Charlotte, Mecklenburg Co.	Mecklenburg County, North Carolina; carrying tax parcel
PD: John H. Huson	identification numbers 16907608 and 16907607,
	respectively; and comprising a total of approximately 3.5
	acres. The parcels are surrounded by land in commercial
	and industrial use. A business known as Queen City Boiler
	formerly operated on the 4928 Old Pineville Road parcel for
	approximately 40 years, beginning in 1965. The 649
	Scholtz Road parcel is cleared but undeveloped.
	Prospective Developer intends to redevelop the two parcels
	for mixed office, retail, residential and, with prior written
	DENR approval, other commercial use.
THE OLD WOOD	The Brownfields Property is located at 99 Riverside Drive,
99 Riverside Drive	Asheville, Buncombe County, North Carolina and comprises
Asheville, Buncombe County	0.49 acres. Prospective Developer intends to redevelop it
PD: The Old Wood Company	for the manufacture of furniture and other wood products
T. D. The Old Wood Company	from reclaimed wood products, and for a retail furniture
	showroom, offices, parking, and access drives. The
	Brownfields Property was residential in nature until
	approximately 1913, when it became vacant. Its next
	known use was by "Bedding and Furniture Supplies" in the
	, , ,
	1960s, and it was most recently used as an appliance warehouse from 1982 to 2010.
OXFORD PRINTING	Former textile printing and finishing facility with VOC
8 Industry Drive	contamination in groundwater. PD has conducted
Oxford, Granville Co.	remediation of floor drain contents. PD intends to redevelop
PD: FHO Partners, LLC	the site for industrial/distribution use.
PACE CONSERVATION	The Brownfields Property is located at Freedom Park Road
CENTER	and Lennoxville Road in Beaufort, Carteret County, North
Freedom Park Road &	Carolina. It consists of 10.01 acres and is the former site of
Lennoxville Road	the Town of Beaufort Refuse Dump. Prospective Developer
Beaufort, Carteret County	intends to create a natural area, through the use of a
Pd: Buried Treasures, Inc.	conservation easement, that will preserve and foster the
a. Banea Troacarco, mo.	return of the natural flora and fauna of the area.
PADGETTE LANE PROPERTY	The property is located at 105 Padgette Lane, Carrboro,
105 Padgette Lane	Orange County, North Carolina. It consists of 0.97 acres
Carrboro, Orange County	intended by Prospective Developer for planned mixed
PD: Downtown Urban Ventures,	residential and commercial use. The site previously was
LLC	the location of an automobile salvage lot and repair shop,
	Butler's Garage. The site's soil and groundwater are
	contaminated from past site operations.
PARKER HANNIFIN	A 33-acre former air control devices manufacturing facility
12415 Capital Boulevard	with known Trichloroethene contamination in soil and
Wake Forest, Wake Co.	groundwater resulting from former wastewater treatment
PD: St. Ives 220 Commercial,	operations. PD intends to redevelop the site in mixed
LLC	commercial, retail, and office space uses. Responsible
	party is currently undertaking assessment and remediation
	within RCRA and N.C. Hazardous Waste Section oversight.

PELTON & CRANE PLANT	The Property (Tax Parcel Identification Number is
200 Clanton Road	14702106) is located at 200 Clanton Road, Charlotte, North
Charlotte, Mecklenburg County	Carolina and comprises approximately 6 acres. The Pelton
PD: Clanton Partners I, LLC	& Crane Company, a division of Siemens Medical Solutions,
	USA, Inc., manufactured products for the dental industry on
	the Brownfields Property from 1955 until 1992. Soil and
	groundwater at the site are impacted by chlorinated
	solvents. Prospective Developer has committed itself to
	redevelopment of the Brownfields Property for no uses
	other than for warehouse and, with prior written DENR
	approval, other commercial purposes.
PIEDMONT TRIAD RESEARCH	The Property consists of approximately 1.27 acres located
PARK #1 CAMEL CITY	at 415 East Third Street in Winston-Salem, Forsyth County,
CLEANERS/MGP	North Carolina. The site was most recently used as a dry-
401 East Third Street	cleaning facility and was originally developed in the late
Winston-Salem, Forsyth Co.	1800s as a manufactured gas plant. Soil and groundwater
PD: PTRP Holdings, LLC	contamination are present on the site due to past activities
	conducted on or in the vicinity of the site. In conjunction
	with the development of the planned Piedmont Triad
	Research Park, Wake Forest University Health Sciences,
	through BRF-A1a, LLC, intends to redevelop the subject
	property as a bio-technology research and office facility.

PIEDMONT TRIAD RESEARCH The Brownfields Property comprises approximately 49.02 PARK #2 acres in Winston-Salem. The land, initially used residentially and then industrially, has been in use for more Various properties east and south of downtown Winstonthan 100 years. Site soil and groundwater are contaminated from past operations as a R. J. Reynolds Tobacco Salem Winston-Salem, Forsythe County Company cigarette manufacturing facility. Prospective PD: PTRP Holdings, LLC Developer intends to redevelop the Brownfields Property with bio-technology research facilities, offices, retail outlets, public open areas, high-density residences, performance/concert halls, hotels, community centers, swimming pools, parking and schools. PIEDMONT TRIAD RESEARCH The Brownfields Property consists of 40.637 acres in **PARK – SOUTHERN DISTRICT** Winston-Salem, Forsyth County, North Carolina and is Various Addresses south of I-40 bordered by U.S. Interstate 40 "Business," Stadium Drive, Business U.S. Highway 52 and Salem Avenue. It has been Winston-Salem. developed for more than 100 years and has been put to Forsvth Co. various uses, including bulk oil distribution, lumber and PD: PTRP Holdings, LLC building materials storage, ready-mix concrete plant, furniture manufacturing, warehousing, fire extinguisher sales, linen-washing service, electrical component assembly, food and beverage distribution, vehicle parking, ceramic tile sales and service, and single-family residences. Soil and groundwater contamination exist at the Brownfields Property as a result of historical operations conducted there. In conjunction with the development of the planned Piedmont Triad Research Park, PTRP Holdings, LLC intends to redevelop the site for one or more of the following uses: bio-technology research facilities, office, retail outlets, public open areas, high-density residential, performance/concert hall, hotel, community centers, swimming pool, vehicle parking and schools. **PILOT MILLS** Abandoned, condemned turn-of-the-century textile mill in Downtown Raleigh redeveloped into office space and 1121 Haynes Street Raleigh, Wake Co. preserved on the National Register of Historic Places. Land PD: Capital Way, Inc, & use restrictions for chlorinated solvent in groundwater and Hedgehog Holdings, LLC capping of mercury in soils. **PLANTERS OIL MILL** The Brownfields Property comprises 7.3 acres and is located at 1006 Cokey Road, Rocky Mount in Edgecombe 1006 Cokey Road County, North Carolina. Prospective Developer has Rocky Mount, Edgecombe County committed itself to redevelopment of the Brownfields PD: City of Rocky Mount Property for no uses other than multi-unit residential, associated parking and community garden purposes, and potentially for light industrial and other commercial use in the long term. The site was originally developed in the early 1900s and hosted cottonseed oil, soybean oil and fertilizer production operations at various times until 1983, when a fire destroyed the facilities.

BOND BOAD LANGE	T. D. (11 D.)
POND ROAD LANDFILL	The Brownfields Property comprises 4.72 acres in Asheville,
79 Pond Rd	Buncombe County, North Carolina. Prospective Developer
Asheville, Buncombe County	has committed itself to limit redevelopment of the
PD: Sonia Gribble	Brownfields Property to updating of existing structures and
	operation of a resource recovery facility for recycling of
	metals and recovery of Freon. The Brownfields Property's
	soil and groundwater are contaminated due, on information
	and belief, to previous county landfill and auto salvage
	operations there.
PPD HEADQUARTERS	Approximately 8-acre site is a small portion of the ~ 40-acre
SW corner of Harnett and Front	Almont Shipping site that will all eventually be redeveloped
Streets	once Almont moves to the Wilmington Port Authority.
Wilmington, New Hanover	Almont has been a dealer in bulk commodities (saltcake,
County	urea, potash, phosphate, etc.). The site as a whole has
PD: River Ventures, LLC	been in business for almost a hundred years, with
	warehouses currently on this property being built in the late
	1970s. Prior to that time it was operated as a fuel depot
	with large ASTs located on the site. Contamination from the
	adjacent CSX property spill of 2.2 million gallons of diesel in
	1982 is suspected, although a Phase II assessment is
	currently underway. PD intends to demolish the buildings
	on site in order to construct a 400,000 ft ² office building.
PROCTOR PROPERTY	The Brownfields Property comprises 7.10 acres and is
4084 NC Highway 186	located at 4084 N.C. Highway 186, Seaport, Northampton
Seaport, Northampton County	County, North Carolina. Prospective Developer proposes to
PD: North Carolina Biofuels, LLC	redevelop this former site of an agricultural chemical
·	storage, mixing and distribution facility for the purpose of
	manufacturing biofuel from soy bean oil.
PURSER DRIVE-GARNER	
	The Brownfields Property is 1.981 acres and is located at
816 & 818 Purser Drive	The Brownfields Property is 1.981 acres and is located at 816 and 818 Purser Drive, Garner, Wake County, North
816 & 818 Purser Drive Garner, Wake Co.	The Brownfields Property is 1.981 acres and is located at 816 and 818 Purser Drive, Garner, Wake County, North Carolina. It is comprised of two parcels with tax parcel
816 & 818 Purser Drive	The Brownfields Property is 1.981 acres and is located at 816 and 818 Purser Drive, Garner, Wake County, North Carolina. It is comprised of two parcels with tax parcel identification numbers 1701166307 and 1701163369. The
816 & 818 Purser Drive Garner, Wake Co.	The Brownfields Property is 1.981 acres and is located at 816 and 818 Purser Drive, Garner, Wake County, North Carolina. It is comprised of two parcels with tax parcel identification numbers 1701166307 and 1701163369. The Prospective Developer has developed the Brownfields
816 & 818 Purser Drive Garner, Wake Co.	The Brownfields Property is 1.981 acres and is located at 816 and 818 Purser Drive, Garner, Wake County, North Carolina. It is comprised of two parcels with tax parcel identification numbers 1701166307 and 1701163369. The Prospective Developer has developed the Brownfields Property into a parking lot for a retail shopping center. Prior
816 & 818 Purser Drive Garner, Wake Co.	The Brownfields Property is 1.981 acres and is located at 816 and 818 Purser Drive, Garner, Wake County, North Carolina. It is comprised of two parcels with tax parcel identification numbers 1701166307 and 1701163369. The Prospective Developer has developed the Brownfields Property into a parking lot for a retail shopping center. Prior to the Prospective Developer's purchase and
816 & 818 Purser Drive Garner, Wake Co.	The Brownfields Property is 1.981 acres and is located at 816 and 818 Purser Drive, Garner, Wake County, North Carolina. It is comprised of two parcels with tax parcel identification numbers 1701166307 and 1701163369. The Prospective Developer has developed the Brownfields Property into a parking lot for a retail shopping center. Prior to the Prospective Developer's purchase and redevelopment of the Brownfields Property, two light
816 & 818 Purser Drive Garner, Wake Co.	The Brownfields Property is 1.981 acres and is located at 816 and 818 Purser Drive, Garner, Wake County, North Carolina. It is comprised of two parcels with tax parcel identification numbers 1701166307 and 1701163369. The Prospective Developer has developed the Brownfields Property into a parking lot for a retail shopping center. Prior to the Prospective Developer's purchase and redevelopment of the Brownfields Property, two light industrial/commercial businesses were present: Fowler's
816 & 818 Purser Drive Garner, Wake Co.	The Brownfields Property is 1.981 acres and is located at 816 and 818 Purser Drive, Garner, Wake County, North Carolina. It is comprised of two parcels with tax parcel identification numbers 1701166307 and 1701163369. The Prospective Developer has developed the Brownfields Property into a parking lot for a retail shopping center. Prior to the Prospective Developer's purchase and redevelopment of the Brownfields Property, two light industrial/commercial businesses were present: Fowler's Trucking (816 Purser Drive) and C&M Electric (818 Purser
816 & 818 Purser Drive Garner, Wake Co. PD: WLA Garner Land, LLC	The Brownfields Property is 1.981 acres and is located at 816 and 818 Purser Drive, Garner, Wake County, North Carolina. It is comprised of two parcels with tax parcel identification numbers 1701166307 and 1701163369. The Prospective Developer has developed the Brownfields Property into a parking lot for a retail shopping center. Prior to the Prospective Developer's purchase and redevelopment of the Brownfields Property, two light industrial/commercial businesses were present: Fowler's Trucking (816 Purser Drive) and C&M Electric (818 Purser Drive).
816 & 818 Purser Drive Garner, Wake Co. PD: WLA Garner Land, LLC	The Brownfields Property is 1.981 acres and is located at 816 and 818 Purser Drive, Garner, Wake County, North Carolina. It is comprised of two parcels with tax parcel identification numbers 1701166307 and 1701163369. The Prospective Developer has developed the Brownfields Property into a parking lot for a retail shopping center. Prior to the Prospective Developer's purchase and redevelopment of the Brownfields Property, two light industrial/commercial businesses were present: Fowler's Trucking (816 Purser Drive) and C&M Electric (818 Purser Drive). This 11-acre site contains an abandoned facility of 48,000
816 & 818 Purser Drive Garner, Wake Co. PD: WLA Garner Land, LLC QUALITY METAL PRODUCTS 1111 Oates Road	The Brownfields Property is 1.981 acres and is located at 816 and 818 Purser Drive, Garner, Wake County, North Carolina. It is comprised of two parcels with tax parcel identification numbers 1701166307 and 1701163369. The Prospective Developer has developed the Brownfields Property into a parking lot for a retail shopping center. Prior to the Prospective Developer's purchase and redevelopment of the Brownfields Property, two light industrial/commercial businesses were present: Fowler's Trucking (816 Purser Drive) and C&M Electric (818 Purser Drive). This 11-acre site contains an abandoned facility of 48,000 square feet formerly used as for metal fabrication. Parts
816 & 818 Purser Drive Garner, Wake Co. PD: WLA Garner Land, LLC QUALITY METAL PRODUCTS 1111 Oates Road Gastonia, Gaston Co.	The Brownfields Property is 1.981 acres and is located at 816 and 818 Purser Drive, Garner, Wake County, North Carolina. It is comprised of two parcels with tax parcel identification numbers 1701166307 and 1701163369. The Prospective Developer has developed the Brownfields Property into a parking lot for a retail shopping center. Prior to the Prospective Developer's purchase and redevelopment of the Brownfields Property, two light industrial/commercial businesses were present: Fowler's Trucking (816 Purser Drive) and C&M Electric (818 Purser Drive). This 11-acre site contains an abandoned facility of 48,000 square feet formerly used as for metal fabrication. Parts cleaning activities resulted in solvent impacts to site soil and
816 & 818 Purser Drive Garner, Wake Co. PD: WLA Garner Land, LLC QUALITY METAL PRODUCTS 1111 Oates Road	The Brownfields Property is 1.981 acres and is located at 816 and 818 Purser Drive, Garner, Wake County, North Carolina. It is comprised of two parcels with tax parcel identification numbers 1701166307 and 1701163369. The Prospective Developer has developed the Brownfields Property into a parking lot for a retail shopping center. Prior to the Prospective Developer's purchase and redevelopment of the Brownfields Property, two light industrial/commercial businesses were present: Fowler's Trucking (816 Purser Drive) and C&M Electric (818 Purser Drive). This 11-acre site contains an abandoned facility of 48,000 square feet formerly used as for metal fabrication. Parts

R. W. MCCOLLUM 107 W. Meadowview Rd.	The Brownfields Property consists of approximately 6.5 acres at 107 West Meadowview Road in Greensboro,
Greensboro, Guilford Co.	Guilford County, North Carolina. Since 1960, R.W.
PD: R.W. Holding, LLC	McCollum Company, Inc. has engaged in cleaning, repair
	and maintenance of tanker trailers used for the
	transportation of bulk liquids on the Brownfields Property.
	Groundwater contamination exists at the Brownfields
	Property due, on information and belief, to previous site
	activities. Prospective Developer has committed itself to
	redevelop the Brownfields Property as a tanker trailer
	cleaning and repair facility, a trucking dispatch terminal,
	office space and, possibly, truck wash and diesel repair
	facilities, or other commercial uses if DENR approves same.
RACHEL STREET	The Brownfields Property comprises approximately 0.516
2404 Rachel St.	acres, the address of which is 2404 Rachel Street,
Charlotte, Mecklenburg Co.	Charlotte, NC. Prospective Developer plans to redevelop it
PD: Charlotte-Mecklenburg	for residential, recreational and open space uses. The site
Housing Partnership	was formerly in commercial use and is surrounded by land
· · · · · · · · · · · · · · · · · · ·	in residential use. Groundwater and soil on the Brownfields
	Property are contaminated.
RADIATOR SPECIALTY	The Brownfields Property includes six (6) parcels,
Wilkinson Blvd. & Suttle St.	comprising approximately 27 acres of the former Radiator
Charlotte, Mecklenburg Co.	Specialty Facility, in Charlotte, Mecklenburg County, North
PD: Suttle Avenue, LLC	Carolina, which Prospective Developer plans to redevelop
,	for no uses other than mixed residential, commercial, office,
	retail, medical, institutional and school purposes.
RALEIGH MGP	The Brownfields Property is a portion of the former site of
600 West Cabarrus St.	the "Number 2" manufactured gas plant at 600 West
Raleigh, Wake County	Cabarrus Street, Raleigh, Wake County, North Carolina. It
PD: Clancy & Theys Construction	comprises 4.08 acres of a 4.76-acre parcel (tax
Co.	identification #1703475257). Prospective Developer
	proposes reuse for light industrial (including without
	limitation construction company offices and warehouses),
	other office and retail purposes, as well as for parking
	areas, service drives, a city street extension and high-
	density residential purposes, as well as any additional
	commercial uses DENR approves in writing in advance.
RBC TOWER PARKING DECK	The Brownfields Property comprises approximately 1.2
331 S. Wilmington St.	acres and is located at 331 South Wilmington Street,
Raleigh, Wake Co.	Raleigh, Wake County, North Carolina. Historic uses of the
PD: Highwoods 301 Fayetteville	property since the late 1800s have included various
Street, LLC	commercial, retail and light manufacturing activities. Soil
	and groundwater contamination are present on the
	Brownfields Property due, on information and belief, to past
	activities conducted on or in the vicinity of the site. The site
	became idle, and all structures had been demolished, prior
	to August 2008. Subsequent to acquiring the Brownfields
	Property, Prospective Developer constructed an eight-story,
	pre-cast concrete parking deck containing approximately
	1,240 spaces and two ground-level retail spaces totaling

	approximately 5 900 equare fact
REA ASPHALT PLANT	approximately 5,800 square feet.
	The Brownfields Property consists of three (3) parcels
2701 Youngblood Street	located at 2701 Youngblood Street in Charlotte. The
Charlotte, Mecklenburg Co.	Property comprises 8.551 acres and is the site of the former
PD: South End Silos, LLC	Rea Construction Asphalt Plant. Prospective Developer
	intends to effect mixed use redevelopment of the Property
	that may include commercial, office, retail and residential
	uses. Groundwater and soil are contaminated at the
DE4 4001141 T D1 411T	Brownfields Property due to past activities.
REA ASPHALT PLANT	Prospective Developer added 0.768 acres of real property
ADDITION	that had been a right-of-way along Griffith Road adjacent to
2701 Youngblood Street	the original Rea Asphalt Plant Property. The additional
Charlotte, Mecklenburg Co.	acres are impacted from past site activities, and the
PD: South End Silos, LLC	proposed uses are the same as those for the original
	project.
REDMAN HOMES	Former mobile home manufacturing facility with metals and
Redman Road	solvent contamination in soil and groundwater. PD has
Mebane, Orange Co.	performed drum removal and soil remediation activities. PD
PD: Barber & Ross Co.	intends to redevelop the site as a manufacturing facility to
	produce windows and doors.
REEVES SITE	Approximately 20-acre parcel that was historically the
8900 Research Drive	former Reeves Brother Facility that operated as a textile
Charlotte, Mecklenburg County	research and development laboratory. The site has known
PD: Linda Wolfe, Paul Ferrigan	groundwater impacts from chlorinated solvents. PD intends
	to redevelop the property for commercial and light industrial
	uses.
RETREAT AT RALEIGH	The Brownfields Property comprises approximately 22.143
5801 Hillsborough Street	acres in Raleigh, Wake County, North Carolina and is
Raleigh, Wake County	located at 5801 Hillsborough Street. A plastering business
PD: Retreat At Raleigh, LLLC	and brass and copper polishing business formerly operated
	at the site. Residences and associated outbuildings
	currently occupy the Property. Chlorinated solvents have
	been detected in the Brownfields Property's groundwater.
	Prospective Developer plans to redevelop the site for high-
	density residential use.
RUSAK PROPERTY	A 1.21-acre parcel that is adjacent to the Marie G. Davis
3331 Griffith Street	Middle School. The site is contaminated from historical
Charlotte, Mecklenburg Co.	operations as a metal plating facility. The PD intends to
PD: CharMeck Board of	incorporate the adjacent parcels into the new middle school
Education	construction. The brownfields parcel will be the plaza
	entrance.
SALEM UNIFORM	2.53-acre site that has been vacant for many years. Was
4015 N. Cherry Street	leased out from 1967-83 to Salem Uniform and from 1983-
Winston-Salem, Forsyth County	86 to Cintus Corporation which purchased the assets for
PD: Winston Weaver Co. Inc.	Salem Uniform. During a Limited Site Assessment for
	petroleum USTs, high levels of PCE were discovered,
	probably from dry cleaning solvents. PD is currently leasing
	space, but would like to improve it for use for fertilizer
	storage and other commercial usage.
SANFORD WWTP	Former municipal wastewater treatment plant site with

1251 Daugles Drive	notroloum impacted cower cludge and metals impacts in
1351 Douglas Drive	petroleum impacted sewer sludge and metals impacts in
Sanford, Lee Co.	site soils and low concentrations of volatile and semi-volatile
PD: S. Wornnom & G. Perkins	compounds in groundwater. PD intends to redevelop the
	property in commercial use, including restaurant, retail
	space and a multi-screen movie theater.
SCHLAGE LOCK FACILITY	49.15 acre/196,000 square foot former manufacturing
3551 North Wesleyan Blvd.	facility for lock/doorknob plating and assembly that used
Rocky Mount, Nash County	PCE as a degreasing solvent. Working with the Hazardous
PD: Community Resource	Waste Section as site is a RCRA TSD post-closure facility
Exchange	with active voluntary GW remediation system (Ingersoll-
	Rand is RP). Chlorinated solvents (PCE, TCE, 1,2-DCE,
	toluene and acetone are main constituents of concern in
	both soil and groundwater. PD is non-profit organization
	needing a loan in order to make improvements to former
	manufacturing facility, in order to provide tenant space for
	non-profit organizations and possible outparcels for
	commercial retail businesses.
SCHRADER-BRIDGEPORT	The Brownfields Property is located at 1609 Airport Road,
1609 Airport Road	Monroe, Union County, North Carolina. It comprises
Monroe, Union Co.	approximately 10 acres and contains a manufacturing
PD: Carolina Classifieds.com,	structure of approximately 108,000 square feet. The
LLC	Brownfields Property was developed by Schrader
	Automotive, Inc. (now Schrader-Bridgeport International,
	Inc.) in 1979. That firm manufactured tire valve stems and
	associated accessories at the Brownfields Property,
	including core components and inserts, from 1979 until
	2004. Groundwater, soil and indoor air at the Brownfields
	Property are contaminated. Air sparging and soil vapor
	extraction are being conducted to remediate the
	groundwater and soil. Prospective Developer intends to
	redevelop the Brownfields Property for commercial and light
	industrial use by refitting the manufacturing structure for use
	in its printing and distribution business.
SCOTLAND MEMORIAL	The Brownfields Property consists of 4.31 acres and
HOSPITAL	comprises a city block bordered to the north by McLean
600 McLean Street	Street, to the south by West Covington Street, to the east by
Laurinburg, Scotland County	King Street, and to the west by Malcolm Street, in
PD: City of Laurinburg	Laurinburg, Scotland County, North Carolina. The
1 1, 1 111 1111 111	surrounding properties include a city park, a nursing facility,
	a school, and land in residential and institutional use. The
	Prospective Developer has committed itself to
	redevelopment of the Brownfields Property for no uses
	other than institutional and recreational purposes.
	Sales alan medicalena and reoreational purposes.

SHULER PROPERTY US 23/74 & Hyatt Creek Road Waynesville, Haywood Co. PD: Waynesville Commons Retail Assoc, LLC	The property comprises 4.494-acres and was formerly a Drive-In Movie Theater, after which the property was used to dump construction and demolition debris. The PD has committed itself to redevelopment for no uses other than a roadway that provides access to the Brownfields Property to the west, and for restaurants, banks, retail shops, gas station uses, other commercial uses with prior written DENR approval, and offices, plus contiguous accessory uses such as parking areas and service drives.
SINGER COMPANY 357 Amilite Way Chocowinity, Beaufort Co. PD: DMB NC 2, LLC	Abandoned rural manufacturing facility with lead and phthalate contamination in soil and groundwater. The brownfields agreement provides for partial site remediation. PD intends to redevelop the site with mixed retail and light industrial uses.
SMITH METAL & IRON 725 W. 4 th Street Charlotte, Mecklenburg Co. PD: City of Charlotte	Former site of a scrap metal yard and of a waste cell created for the temporary disposal of impacted soil removed during the construction of the adjoining Carolina Panther's practice field. The waste in the cell has been removed, and minor chlorinated solvent impacts remain in site groundwater. PD intends to redevelop the site in high density residential with additional office, entertainment, and retail potential.
SMITH PROPERTY 309 Campbell Street Shelby, Cleveland Co. PD: Cleveland County	Project involves the redevelopment of an area occupied by seven underused and dilapidated residential homes with petroleum hydrocarbon and chlorinated solvent contamination in groundwater. PD has the support of local residents to reuse the site as a parking lot serving the Cleveland County Offices.
SONOCO FLEXIBLE PACKAGING FACILITY 2203 Hawkins Street Charlotte, Mecklenburg Co. PD: Harris Murr & Vermillion, LLC	It is believed that groundwater and soil are contaminated at the Brownfields Property due to historical activities. The PD intends to redevelop the property for commercial (including retail and office), residential and ancillary purposes.
SOUTH END TRANSIT DISTRICT Various Dunavant and Hawkins Street, South Boulevard and Remount Road Addresses Charlotte, Mecklenburg Co. PD: Cherokee Investment Partners IV, LLC	The Brownfields Property consists of parcels comprising approximately 22.41 acres in Charlotte, Mecklenburg County, North Carolina with the following addresses: 2205, 2303, 2309, 2321, 2401, 2405, 2415/2418 and 2517 Dunavant Street; 2235 Hawkins Street; 2300, 2316, 2400, 2500 and 2508/2522 South Boulevard; and 140 Remount Road. The parcels have been in use since as early as the late 1930s for residential and various commercial, retail and light industrial uses. Soil and groundwater contamination exist on the Brownfields Property as a result of these past uses. Prospective Developer intends to redevelop the Brownfields Property for mixed commercial, high density residential and recreational use, with associated parking and landscaped areas.

SOUTH TRYON STREET 2036 S. Tryon Street Charlotte, Mecklenburg Co. PD: Citiline, LLC SOUTHERN MANUFACTURING 1000 Seaboard Street Charlotte, Mecklenburg Co. PD: Fiber Mills, LLC	A 2.88-acre parcel near historic SouthEnd. PD intends to redevelop the property for commercial purposes such as office and showroom condominiums. Groundwater is contaminated at the property due to historical site operations as industrial/warehouse storage. This 9-acre site located in inner Charlotte was a former asbestos tile manufacturing facility. Asbestos was discontinued in 1986, and the facility was closed in 1999. The site has asbestos contamination in soils. Intended reuse of the site includes an outdoor amphitheater, a technical business park, or a mixed-use development with industrial, commercial, and residential uses.
SOUTHSIDE PROPERTIES 2208 South Boulevard #2222 Charlotte, Mecklenburg Co. PD: Atlantic Realty Partners, Inc.	The Property comprises approximately 4.2 acres and is the former site of operations conducted by, among others, Carolina Metal Products, LLC and Lida Manufacturing Company. Groundwater and soil are contaminated at the site due, on information and belief, to past activities. Southend Realty Partners, LLC intends to effect redevelopment of the property for residential (including hotel) purposes, and/or for office, merchandise sales space/showroom, food and beverage facility, health/personal care provider and, with prior written DENR approval, other commercial use.
SPATCO (Southern Pump & Tank Co.) 1680 Lowery Street Winston-Salem, Forsyth Co. PD: Dimmette Properties, LLC	The Brownfields Property comprises approximately 2.97 acres and is located at 1680 Lowery Street in Winston-Salem, Forsyth County, North Carolina. Decades of commercial use of the property have resulted in soil and groundwater contamination. The Prospective Developer desires to sell the subject property for industrial and commercial use, with associated office space.
SPECTRUM MILLS 136 Patterson Road Kings Mountain, Cleveland County PD: The Spectrum Mills, LLC	The Brownfields Property is located at 136 Patterson Road, Kings Mountain, Cleveland County, North Carolina. It comprises approximately 43 acres and contains an idle textile dyeing facility. Spectrum Mills, LLC proposes to use the Brownfields Property for industrial purposes, including textile dyeing, manufacturing and warehousing operations.
STATE FARM ROAD 660 State Farm Road Boone, Watauga Co. PD: Glen Wilde, LLC	Project involves the redevelopment of property occupied by a rural residence with chlorinated solvent contamination in groundwater and in a spring from an off-site source. PD intends to redevelop the site as a medical office complex.
STONEVILLE FURNITURE CO. 525 S. Henry Street Stoneville, Rockingham Co. PD: Community Resource Exchange	The site is a 22.5 acre historic furniture manufacturer that was idled in 2003. PD plans to redevelop the facility for light industrial, warehousing and flex space, thereby creating at least 200 jobs and greatly improving the tax base. The site has chlorinated solvent impacts to soil and groundwater.

SUN CHEMICAL 1100 Fairchild Road Winston-Salem, Forsyth PD: Warhal Properties, LLC	The property consists of 5.26 acres and was formerly used as an ink manufacturing facility. The property was abandoned in the 1990s. Groundwater and soil vapor at the site are contaminated with chlorinated solvents from past site operations. The property has been renovated and redeveloped for office and warehouse use and plumbing systems fabrication.
SWIFT ADHESIVES 9724 Industrial Drive Pineville, Mecklenburg Co. PD: Bjorn Industries, Inc.	The Brownfields Property comprises approximately 5.4 acres and is located at 9724 Industrial Drive in Pineville, Mecklenburg County, North Carolina. The site has historically been used for the manufacture of adhesive products. Prospective Developer intends to sell it for commercial and industrial redevelopment, as more particularly described in Land Use Restriction 1 below. The Brownfields Property's groundwater, soil and sub-slab vapor are contaminated.
SYNCOT FIBERS 660 State Farm Road Boone, Watauga Co. PD: Glen Wilde, LLC	The Brownfields Property is located at 2459 Wilkinson Boulevard, Charlotte, NC 28208, in Mecklenburg County. The Brownfields Property consists of a two-story (plus basement) brick building containing 56,958 square feet on a 3.136 acre parcel. The site previously was the location of Syncot Fibers, which stored and processed waste cotton and synthetic filler materials to make mattress filler, mops and other products. Prior businesses that operated at the site included offices, laboratories and warehouses of companies that reportedly handled large volumes of dyes and other textile chemicals. The Brownfields Property's soil and groundwater are contaminated.

	T=
TAR HEEL LIFT 7055 Albert Pick Road Greensboro, Guilford Co. PD : Albert Pick, LLC TARTAN MARINE S. N.C. Hwy 177	The Brownfields Property comprises approximately 7.64 acres at 7055 Albert Pick Road, Greensboro, Guilford County, North Carolina. The site was developed in 1974 as a forklift service and repair facility. Soil and groundwater contamination at the property are attributable, on information and belief, to past activities conducted there. Prospective Developer acquired the Brownfields Property on July 15, 2003, and has subsequently redeveloped it for use for a grading equipment storage facility and for office and showroom space for other commercial uses Former boat manufacturing facility with lead contamination in soil. Additional site sampling conducted by the PD has
S. NC Hwy 177 Hamlet, Richmond Co. PD: Chair Specialist Co.	in soil. Additional site sampling conducted by the PD has shown previous soil removal actions have left no health-based lead problems. PD intends to redevelop the site as a chair and table base manufacturing facility.
TERRELL MACHINE 3030 South Boulevard Charlotte, Mecklenburg Co. PD: SESCO Group-Carolina Bldg., LLC	Site of former textile manufacturing and gear box machining operations, property in Charlotte's South End district is being redeveloped with ground floor retail and office/residential above. Remedial actions to eliminate hot spot contamination included soil removal and groundwater pump and treat. Land use restrictions are in place to address chlorinated solvent contamination remaining in groundwater.
TOBACCO WAREHOUSE 221-223 NE Main Street Rocky Mount, Edgecombe Co. PD: City of Rocky Mount	The Brownfields Property is an assemblage of 18 contiguous parcels comprising 4.12 acres that encompass a portion of the Douglas Block Redevelopment Area, an historically African-American commercial and residential community near downtown Rocky Mount, Edgecombe County, North Carolina. The parcels are bounded to the west by N.E. Main Street and commercially developed property; to the north by Goldleaf Street; to the east by Albemarle and Atlantic Avenues; and to the south by E. Thomas Street and commercial property. The site previously was the location of large tobacco warehouse facilities, and numerous retail, medical and dental establishments. Soil and groundwater at the property are contaminated.
TOWN & COUNTRY RENT-A- CAR 5324 Independence Blvd. Charlotte, Mecklenburg Co. PD: SRE-North Carolina II, LLC	The property is located at 5324 East Independence Boulevard, Charlotte, Mecklenburg County, North Carolina, and comprises approximately 1.6 acres. It has previously been the site of a heating oil distribution business, a service station, an automobile repair shop, a car wash and a rental car business. Soil at the property is contaminated with gas and diesel-range organics. The site has been vacant and idle since July 2004. The Prospective Developer has committed itself to redevelopment of the property exclusively for commercial/office use, through sale of the site to a developer.

TRIANGLE DRIVE PROPERTY 6009 Triangle Drive Raleigh, Wake Co. PD: Thornwood Partners, LLC	The Brownfields Property consists of approximately 2.00 acres and is located at 6009 Triangle Road in Raleigh, Wake County, North Carolina. It was first developed in 1971 and initially occupied, from 1971 until the early 1990s, by an electric motor repair company, then, until 2002, by a countertop manufacturer. Remediation of petroleum, oil & grease and PCB-impacted soil was conducted at the Brownfields Property in 1993. Analytical results of confirmatory soil samples collected after completion of soil remediation activities indicated no concentrations of contaminants in excess of soil remediation goals of the Inactive Hazardous Sites Branch of DENR's Superfund Section. Residual environmental contamination exists in groundwater at the Brownfields Property from past activities conducted thereon and/or from off-site sources. Prospective Developer has committed itself to redevelopment of the Brownfields Property for no uses other than as a facility that manufactures, warehouses and sells stone, wood and solid surface countertops.
UNION CARBIDE 5400 Hovis Road Charlotte, Mecklenburg County PD: CSX Transportation, Inc.	The Brownfields Property comprises approximately 17.65 acres in Charlotte, Mecklenburg County, North Carolina and is located at 5400 Hovis Road. It is also known as the former Union Carbide Battery Recycling Site. Chlorinated solvents and metals have primarily been detected in the Brownfields Property's groundwater, and Polycyclic Aromatic Hydrocarbons and metals have been documented in the soil. Prospective Developer plans to develop a parking and storage facility to expand its railroad operations adjacent to the site.
UNIVERSAL STAINLESS 10801 Nations Ford Road Charlotte, Mecklenburg Co. PD: ADH Properties, LLC	The Brownfields Property is located at 10801 Nations Ford Road, Charlotte, North Carolina (Tax Parcel Identification Number 20514109). It comprises approximately 8.132 acres and has been the site of a Universal Stainless, Inc. facility and other industrial operations that have included textile equipment manufacturing and metal fabrication, cutting and sewing of quilts and bedspreads, and the manufacture of batting material for bedspreads and quilts. Prospective Developer intends to redevelop the acreage for office, industrial, retail, parking and, if DENR issues prior written approval, other commercial uses. The Brownfields Property is surrounded by land in commercial and industrial use.
V F Site 2831 Wilson Park Road Statesville, Iredell Co. PD: Statesville Partnership LLC	This former textile plant has chlorinated solvent contamination as a result of on-site dry-cleaning operations. The PD plans to upgrade the property for light manufacturing or distribution facility.

VANIER GRAPHICS 655 E. Meadow Road Eden, Rockingham Co. PD: A. C. Furniture Co.	Former printing facility with petroleum and chlorinated hydrocarbon contamination in the soil and solvent contamination in the groundwater. Developer intends to redevelop the site as a furniture assembly and upholstering facility.
VIRKLER FACILITY II 1000, 1010 and 1020 Pressley Road Charlotte, Mecklenburg Co. PD: Old Steel, LLC	The Brownfields Property consists of approximately four acres that contain two adjoined warehouses comprising approximately 63,000 square feet. Prospective Developer intends to redevelop the Brownfields Property for warehousing and manufacturing. Groundwater, soil, soil and sub-slab vapor, and indoor air contamination are present at the site.
WAL-MART – GARNER 4424 Fayetteville Road Garner, Wake Co. PD: WLA Garner Retail, LLC	The Brownfields Property is located at 4500 Fayetteville Road, Garner, Wake County, North Carolina and is associated with the tax parcel identification numbers 1701162830 and 1701169565. The Brownfields Property comprises approximately 21.71 acres. Prospective Developer has redeveloped the Property as a retail shopping center. The current uses include a retail shopping center with Wal-Mart as the anchor tenant, and attendant parking areas. Residential, office and hotel uses are not currently planned but may occur in the future.
WAL-MART #1666-04 3800-3900 Independence Blvd. Charlotte, Mecklenburg Co. PD: Wal-Mart Real Estate Business	The Brownfields Property comprises 18.79 acres south of East Independence Boulevard and northwest of Pierson Drive in downtown Charlotte, Mecklenburg County, North Carolina. It is the site of the former Amity Gardens shopping center. Groundwater and soil there are contaminated. Prospective Developer's plans for the Brownfields Property involve demolition of all existing structures and construction of a large retail store with associated access-ways and parking.
WARREN MARKETING GROUP 626 Greenville Highway Hendersonville, Henderson Co. PD: Carl H. Ricker, Jr.	The Brownfields Property comprises 0.35 acres in Hendersonville, Henderson County, North Carolina. Prospective Developer has committed itself to redevelopment of the Brownfields Property for no uses other than a parking lot and access way for an adjacent development. The Brownfields Property's soil and groundwater is contaminated due, on information and belief, to an underground storage tank and possible use as a dry cleaning operation.

WATER'S OIL 697 Highway 17 So. Washington, Beaufort Co. PD: Bridge Harbor, LLC	The Brownfields Property is located at 697 Highway 17 South in Washington, Beaufort County, North Carolina, and comprises 5.94 acres. It consists of two (2) adjacent tracts formerly owned by Timothy G. Forrest and Julian D. Moore, respectively. The former has previously been used for various commercial and retail purposes. The latter is the former location of Waters Oil, a petroleum bulk storage distribution and unloading business. The Prospective Developer plans to redevelop the Brownfields Property for use as a marina. Soil and groundwater at the site are contaminated with constituents of petroleum products previously stored there.
WESLEY VILLAGE II 2000 Wesley Village Road 2000 Rushing Creek Lane Charlotte, Mecklenburg County PD: Wesley Village, LLC	The Brownfields Property comprises approximately 2.90 acres in Charlotte, Mecklenburg County, North Carolina, bearing Tax Identification Numbers 07104111 and 07104113; the acreage was part of the site of a former Wampler-Longacre, Inc. beef and poultry processing and packaging plant whose former address was 2000 Thrift Road. The relevant addresses are now 2000 Wesley Village Road and 2000 Rushing Creek Lane. Prospective Developer has committed itself to sale of the Brownfields Property for redevelopment as the site of no uses other than retail, wholesale, office and entertainment purposes (and other commercial purposes if DENR issues prior written approval), as well as related contiguous parking areas and service drives, and a storm water detention pond.
WEST END VILLAGE Properties on N. Broad, W. Fourth, W. Fifth, North Green, N. Spring Streets and Brookstown Avenue, Winston-Salem, Forsyth County PD: West End Ventures, LLC	The property is located in western downtown Winston-Salem, Forsyth County, North Carolina, comprises approximately eight (8) acres and is surrounded primarily by commercial development. It is bordered by West Fourth Street to the north, West Second Street to the south, North Broad Street to the east and land in commercial use to the west. The property was mainly residential until around the 1960s to 1970s, after which time most of the site underwent commercial redevelopment in the form of offices, retail businesses and service businesses. Groundwater and soil are contaminated at the property from past site uses. Prospective Developer has committed itself to redevelopment of the property for no uses other than mixed commercial and/or high-density residential purposes.
WEST MOREHEAD 1310 W. Morehead Street Charlotte, Mecklenburg Co. PD: Addison Investments, LLC	Former automobile repair and maintenance facility with chlorinated solvent contamination in soil and groundwater. Developer intends to redevelop the site, to include both facility renovation and new construction for use as commercial office/retail.

WEST MOREHEAD UPFIT 2401 West Morehead Street Charlotte, Mecklenburg County PD: D& R Properties of Charlotte, LLC	The Brownfields Property is located at 2401 West Morehead Street in Charlotte, Mecklenburg County (where its Tax Parcel Identification Number is 06702102), North Carolina. It comprises approximately 2.13 acres and was historically used for office and industrial purposes. The Brownfields Property is surrounded by land in commercial and industrial use. Soil and groundwater at the site are contaminated. Prospective Developer plans to redevelop the land for office, industrial, retail and, if DENR issues prior written approval, other commercial purposes.
WEST PHARMACEUTICAL 2525 Rouse Road Kinston, Lenoir Co. PD: NC Global Transpark Authority	The Brownfields Property is located at 2525 Rouse Road in Kinston, Lenoir County, North Carolina, and is 26.5 acres in size. It is the former location of West Pharmaceutical Services, Inc., which manufactured rubber components of various medical supplies there until its facility was destroyed in 2003 by an explosion. Prospective Developer intends to incorporate the Brownfields Property into its larger facility that seeks to stimulate economic growth and job creation in the region by providing a desirable location for commercial and industrial development.
330 WEST TREMONT West Tremont Ave. Charlotte, Mecklenburg Co. PD: 330 West Tremont, LLC	The Brownfields Property comprises approximately 2.18 acres in downtown Charlotte, Mecklenburg County, North Carolina that lie on the north side of West Tremont Avenue approximately 300 feet east of its intersection with South Tryon Street (N.C. Highway 49). The land is zoned for mixed use as part of a transit-oriented district and is part of property recently occupied by a retail supplier of construction materials and a national pest-control company. It is currently occupied by a dog training/pet grooming operation. Pesticides have been detected in the Brownfields Property's groundwater and soil. Prospective Developer plans to redevelop the site for multi-story high-density residential use.
WEST WORTHINGTON 118 West Worthington Ave. Charlotte, Mecklenburg Co. PD: Design Center Carolinas, LLC	The property is comprised of approximately 0.28 acres in downtown Charlotte, generally at the intersection of West Worthington Avenue and Hawkins Street. The property's groundwater is contaminated with small concentrations of chlorinated solvents. Design Center Carolinas LLC intends to combine the subject property with the adjacent property to the east (at 100 West Worthington Avenue) and effect construction there of a 20-plus story residential building that includes office and/or retail use on the ground level.
WILLARD LEAD FACILITY 101 New Bern Street Charlotte, Mecklenburg Co. PD: Harris Murr & Vermillion, LLC	Groundwater at the approximately 4.5-acre site is contaminated with chlorinated solvents, while soil shows metals contamination. The majority of the property has been vacant since 1996, the PD intends to redevelop the property into residential, retail, and possibly other commercial uses.

WILLARD LEAD RIGHT-OF-WAY 185 Foster Avenue Charlotte, Mecklenburg County PD: New Bern Station Holdings, LLC	The Brownfields Property is located at 185 Foster Avenue, Charlotte, Mecklenburg County, North Carolina. It comprises two areas of right of way along Foster Avenue, comprising 7,635 square feet (0.1753 acres) and 8,610 square feet (0.1977 acres), that are adjacent to the former Willard Lead facility. In August 2007, under the grantor's name (HMV Hawkins, LLC), a Notice of Brownfields Property was recorded at the Mecklenburg County Register of Deeds office, in Book 22632, Page 304 through 342, against the 4.8295-acre site of the former Willard Lead facility (101 New Bern Street). Thus, the two Brownfields Properties together comprise 5.2025 acres. The Brownfields Property is surrounded by land in commercial, industrial and residential use; soil and groundwater there are contaminated. The Prospective Developer plans to redevelop the land principally for high-density residential use, with some retail and, with DENR approval, other commercial use.
WILMA DYKEMAN/ASHEVILLE MGP 14 Riverside Drive Asheville, Buncombe County PD: City of Asheville	The Brownfields Property is located at 14 Riverside Drive, Asheville, Buncombe County, North Carolina. It comprises 0.2889 acres known as Parcel 3 and is the site of a former manufactured gas plant. The site consists of three parcels; this Agreement pertains to Parcel 3. Prospective Developer intends to redevelop the Property for no other uses office and retail purposes, and a visitor and recreation center that serves as a gateway to the Asheville River Arts District; or as open space and greenways; or for other commercial purposes, not herein specified, if DENR issues prior written approval.
WILMINGTON CONVENTION CENTER 525 Nutt Street Wilmington, New Hanover Co. PD: River Ventures, LLC	The property is a former industrial site, approximately 9.22 acres that was most recently used as a petroleum receiving facility for CSX Transportation. Soil and groundwater at the site are contaminated with metals and petroleum constituents. The PD plans to redevelop the property into a publicly-owned convention center, parking deck and open space. The redevelopment plans also include a proposed privately-owned hotel and restaurant.
WILSON LANDFILL US Hwy 301 South Wilson, Wilson Co. PD: Dillon Properties, LLC	This underused 14-acre site was formerly occupied by a wastewater treatment facility owned and operated by the City of Wilson. The site has known metals contamination in groundwater. Developer intends to redevelop in mixed commercial, warehousing, and residential uses.
WIX FILTRATION 2900 Northwest Blvd. Gastonia, Gaston Co. PD: Beacon #22, LLC	The property consists of 31.25 acres and is located at 2900 Northwest Boulevard in Gastonia, Gaston County, North Carolina. Environmental contamination exists on the site in groundwater, soil and sub-slab vapor at concentrations that preclude unrestricted use. Prospective Developer plans to redevelop the site for industrial purposes.

ACTIVE ELIGIBLE PROJECTS (136)

(PD = Prospective Developer)

77 CENTER DRIVE

Seventy Seven Center Drive Charlotte, Mecklenburg Co. PD: WPFII REIV, LLC

801 BILTMORE AVENUE

801 Biltmore Avenue Asheville, Buncombe Co. PD: Rising Sun Properties Group, LLC

ABERNATHY LUMBER

308 Craighead Road Charlotte, Mecklenburg Co. PD: NoDa – Tidewater Development

AIR PARK

3800 N. Liberty Street Winston-Salem, Forsyth Co. PD: Air Park, LLC

AMERICAN TOBACCO HISTORIC DISTRICT

Blackwell & Pettigrew Streets
Durham, Durham County
PD: SBER Development Holdings, LLC

AMP FACILITY

1126 Church Street Greensboro, Guilford Co. PD: Church Street Medical, LLC

ANNEDEEN HOSIERY

717 North Park Avenue Burlington, Alamance County PD: OE Commercial Holdings

ANVIL KNITWEAR II

304 Linwood Road Kings Mountain, Cleveland Co. PD: Cleveland Chamber Holdings, LLC

AQUAIR, FORMER

13300 Sam Neely Road Charlotte, Mecklenburg County PD: Westinghouse Real Estate

ASHEVILLE HARDWARE

91 Biltmore Avenue Asheville, Buncombe Co. PD: Public Interest Projects, Inc.

ATHERTON MILL PROPERTY

2000-2140 South Boulevard Charlotte, Mecklenburg County PD: Atherton Mill (E&A)

AUTO UNDERTAKERS

510-520 South Main Street Hendersonville, Henderson Co. CVS 5537 NCC, LLC

AVONDALE MILLS

700 West Main Street Burnsville, Yancey Co. PD: Tyner Construction Co.

B&HSHEET METAL

115-119 ½ Riverside Drive Asheville, Buncombe Co. PD: RiverLink, Inc.

BAKER PROPERTY, former

PIN 0649468316 Holly Springs, Wake Co. PD: Alminta Partnership

BASF - ENKA

Sand Hill Road Asheville, Buncombe Co. PD: Enka Partners of Asheville, LLC

BASF, Former

Sand Hill Road Asheville, Buncombe Co. PD: Enka Partners of Asheville, LLC

BEACON MANUFACTURING CO.

202 Whitson Ave. Swannanoa, Buncombe Co. PD: Swannanoa Valley Properties, LLC

BELDING HAUSMAN

2130 E. Main Street Lincolnton, Lincoln Co. PD: Ingles Markets, Inc.

BELGIUM BREWING

55, 157 & 163 Cravinsert Asheville, Buncombe County PD: New Belgium Brewing

BILLER PROPERTY

107 West Bragg Street Greensboro, Guilford PD: Redevelopment Commission

BLOOM INDUSTRIAL

3000 & 3100 Stitt Street Monroe, Union Co. PD: Bloom Industrial, LLC

C.P. PROPERTIES

2301 Brown Road Sanford, Lee Co. PD: Central Carolina Shredding, LLC

C.C. MANGUM

6105 Chapel Hill Road Raleigh, NC PD: CCM 54, LLC

CAMPBELL-EVERHART SITE

Thurmond Road New Bern, Craven County PD: Brice's Creek Bible Church

CANNON MILLS VILLAGE WWTP

West "C" St. & Glenn Ave. Kannapolis, Rowan Co. PD: Castle & Cooke North Carolina, LLC

CAROLINA COUNTERS

605 Central Ave. N. Locust, Stanly Co. PD: Working Dog, LLC

CAROLINA CREOSOTING CORP.

Eastbrook Drive Leland, Brunswick County PD: Eastbrook, LLC

CAROLINA SPORTSPLEX

13317 Dorman
Pineville, Mecklenburg Co.
PD: Carolina Sportsplex, LLC

CENTRO

W. Blvd, Camden Rd Charlotte, Mecklenburg Co. PD: Camden USA, Inc.

CHRONICLE MILLS

96 East Catawba Street Belmont, Gaston Co. PD: Chronicle Mill Land, LLC

CHT FACILITY

5046 Pineville Road Charlotte, Mecklenburg County PD: Old Pineville Investments

CITY OF WASHINGTON FUTURE DEVELOPMENT

234 Springs Road Washington, Beaufort Co. PD: City of Washington

CLINTON RAIL DISTRIBUTION

100-A Fontana Street Clinton, Sampson County PD: City of Clinton

COASTAL LUMBER

912, 934, 936, 1000 N. Craven St. Aberdeen, Craven County PD: New Bern Investments, LLC

COASTAL LUMBER - WELDON

1772 Trueblood Road Weldon, Halifax Co. PD: Meherrin River Forest Products

CONSOLIDATED WAREHOUSE

8300 Moores Chapel Road Charlotte, Mecklenburg Co. PD: TBA

10.10/

COOLEEMEE COTTON MILL

314 Mail Street
Cooleemee, Davie Co.
PD: Davie County Economic Development
Corporation

COUNTER CULTURE COFFEE FACAILITY

812 Mallard Avenue Durham, Durham Co. PD: CCC HQ, LLC

CREATIVE DYEING

417 East Charlotte Avenue Mt. Holly, Gaston County PD: CaroMont Health, Inc.

CROWN HONDA

7001 E Independence Blvd. Charlotte, Mecklenburg Co. PD: TT OF Harris, LLC

DAY WAREHOUSE

336 Old Lyman Street Asheville, Buncombe Co. PD: BD90, LLC

DOLLAR GENERAL – BURLINGTON

1031 S. Williamson Avenue Burlington, Alamance Co. PD: DG Strategic II, LLC

ECUSTA TRACT E

1 Ecusta Road Pisgah Forest, Transylvania County PD: Davidson River Village, LLC

ECUSTA TRACT F

1 Ecusta Road Pisgah Forest, Transylvania County PD: Davidson River Village, LLC

ECUSTA GATEWAY

US 62 Hwy Brevard, Transylvania Co. PD: Davidson River Village, LLC

EDACO JUNKYARD

190 Amboy Road Asheville, Buncombe Co. PD: RiverLink, Inc.

ELKINS CHRYSLER MITSUBISHI

905 East Jackie Robinson Dr. Durham, Durham Co. PD: Van Alen Associates, LLC

ERWIN SQUARE RENOVATION

2200 South Main Street Durham, Durham Co. PD: Erwin Square Plaza, LLC

FAMILY DOLLAR – LAGRANGE

S. Carey & E. Washington Streets LaGrange, Lenoir Co. PD: Eastern Pride, Inc.

FLEMING LABORATORIES

2205-2215 Thrift Road Charlotte, Mecklenburg Co. PD: TBD (Ready-For-Reuse)

FLOWSERVE FACILITY

264 Wilson Park Road Statesville, Iredell Co. PD: Big Top, LLC

FUEL SYSTEMS

5019 Hovis Road Charlotte, Mecklenburg Co. PD: Hovis, LLC

GELTMAN CORP.

1703 Pineview Street, SE Conover, Catawba Co. PD: GWCW Properties, LLC

GENERAL MARBLE

350 Generals Blvd. Lincolnton, Lincoln Co. PD: Houston Roberts

GLEN RAVEN MILLS

114 Raven Circle
Kings Mountain, Cleveland Co.
PD: Consortium for Progress

GREEN VALLEY OFFICE PARK

706, 708, 802, 804 & 806 Green Valley Rd. Greensboro, Guilford Co. PD: SL Green Valley, LLC

GREY HOSIERY MILL

Fourth & Laurel Streets Hendersonville, Henderson Co. PD: Old Mill Arts Committee

GROVER INDUSTRIES

206 Laurel Avenue Grover, Cleveland Co. PD: STEAG Energy Services, LLC

GROVER MILLS DEVELOPMENT CENTER

Unknown Lynn, Polk County PD: Grover Mills Development Center

HAMILTON BEACH

234 Springs Road Washington, Beaufort Co. PD: Beaufort County Committee of 100

HEATCRAFT FACILITY

602 Sunnyvale Drive Wilmington, New Hanover Co. PD: Port City Distribution, LLC

HERFF JONES YEARBOOK

9601 Monroe Road Charlotte, Mecklenburg Co. PD: Monroe Storage, LLC

HERITAGE SQUARE

401 E. Lakewood Ave.
Durham, Durham Co.
PD: Woodlake Avenue Partners, LLC

HIGH PENN OIL REFINERY

PPG Road Greensboro, Guilford County PD: Sunoco, Inc. (R&M)

HIGHLAND BUSINESS PARK

12 Old Charlotte Highway Asheville, Buncombe County PD: Clan Highland, LLC

HOLMES PROPERTY

450 & 498 Carolina Pines Avenue, and 500 Granite Road Raleigh, Wake County PD: South Saunders Redevelopment LLC

HOME INNOVATIONS SITE

Hwy 52 S & Ratliff Gin Road Morven, Anson Co. PD: Dan River Inc. HONEYWELL, FORMER

400 Hickory Drive Mars Hill, Madison County PD: JenGor-Mars Hill, LLC

HUNT MANUFACTURING

2301 Speedball Road Statesville, Iredell County PD: Speedball Road LLC

IDAHO TIMBER OF NC

1431 Nicholas Street Henderson, Vance County PD: Idaho Timber of NC, LLC

IMPERIAL CAMPUS II

710 Atlantic Avenue Greenville, Pitt Co. PD: City of Greenville

JDS UNIPHASE

3026 Cornwallis Road Research Triangle Park, Durham County PD: Cree, Inc.

KAISER FLUID TECHNOLOGIES

530 E. Sugar Creek Road Charlotte, Mecklenburg Co. PD: City of Charlotte

KENT CORNER

709 etc. Kent and 1201 etc. W. Chapel Hill St. Durham, Durham County PD: Chapel Hill Street Development, LLC

KOLORTEX FACILITY

2810-2910 Horseshoe Charlotte, Mecklenburg Co. Carolina Realty Holdings, LLC

LAKEVIEW TOWER

2610 Erwin Road Durham, Durham Co. PD: Lakeview Tower, LLC

LIBERTY FABRICS

28333 US Hwy 64 Jamesville, Martin Co. PD: Carolina Store Fixtures, LLC

LIEBHERR MINING

Fayetteville Road Fuquay-Varina, Wake County PD: Liebherr Mining Construction Company

LOFTIS/BLYTHE CONSTRUCTION

5600 David Cox Road Charlotte, Mecklenburg Co. PD: David Cox Road, LLC

MARBLE UNLIMITED

2210 E. Pettigrew Street
Durham, Durham County
PD: Eastern Carolina Organics, LLC

MECK BAR CENTER

Judson Ave at Zebulon
Charlotte, Mecklenburg Co.
PD: Mecklenburg Bar Foundation

MOTOR WERKS

410 Oberlin Rd, 2120 Clark Ave., 445 Daniels Street Raleigh, Wake County PD: Brian J. Natwick

MT. OLIVE INDUSTRIAL PARK

311 Northeast Church Road Mt. Olive, Wayne Co. PD: Wayne County

NAD LABS

2101 Westinghouse Blvd. Charlotte, Mecklenburg Co. PD: Beacon #32, LLC

NATURE'S EARTH PELLETS

16900 Aberdeen Rd. Laurinburg, Scotland Co. Scotland Holdings, LLC

NORFOLK SOUTHERN INTERMODAL FACILITY

N. Brevard St & 401 Parkwood Ave. Charlotte, Mecklenburg County PD: City of Charlotte

OVERDALE ROAD

5060, 5066 Overdale Road Winston-Salem, Forsyth County PD: 2M Associates, LLC

OWEN MANUFACTURING

875 Warren Wilson College Road Swannanoa, Buncombe Co. PD: Carben, LLC

PARK BOAT COMPANY

W. Third and Van Norden Streets Washington, Beaufort County PD: Washington Center, LLC

PARKER ZENITH

160 Taylor Street Aberdeen, Moore County PD: Triple L. Holdings Taylor Street

PARKS SUZUKI

2307 & 2309 North Main Street High Point, Guilford County PD: Parks Holdings, LLC & Nancy S. Spencer

PCA INTERNATIONAL

815 Matthew-Mint Hill Matthews, Mecklenburg County PD: Matthews Property 1, LLC

PIEDMONT TRIAD RESEARCH PARK CENTRAL DISTRICT

Various properties south of Third St and north of Bus I-40
Winston-Salem, Forsyth Co.
PD: PTRP Holdings, LLC

PROVIDENCE PLACE

207 Coxe Avenue Asheville, Buncombe Co. PD: Asheville Buncombe Community Christian Ministry

PTH PARK

Lee Avenue & Juno Drive Sanford, Lee Co. PD: PTH Properties, LLC

QUALITY FOREST PRODUCTS

21144 Hwy 301 South Enfield, Halifax Co. PD: Enfield Timber, LLC

QUIKTRIP NO. 1045

310 East Long Avenue Gastonia, Gaston County PD: QuikTrip Corporation

REVOLUTION MILL STUDIOS

1200 N. Revolution Mill Drive Greensboro, Guilford Co. PD: Historic Revolution, LLC

RIVERLINK OUTDOOR ADVENTURE

704 Riverside Dr Asheville, Buncombe County PD: RiverLink, Inc.

RIVERMAN PROJECT

712 & 720 Surry Street
Wilmington, New Hanover County
PD: Riverman, LLC

RIVERSIDE DRIVE

233 Riverside Drive Asheville, Mecklenburg County PD: 233 Riverside, LLC

RJR-WHITAKER PARK

Winston-Salem, Forsyth County PD: WPDA, Inc. c/o Kilpatrick Stockton

S & W CHEMICALS, Inc. FACILITY

1530 1st Avenue, SW Hickory, Catawba Co. PD: Western Piedmont Regional Transit Authority

SALVATION ARMY

Person, Hargett, Bloodworth Streets Raleigh, Wake Co. PD: City of Raleigh

SCOTT AVIATION

309/310 W. Crowell Street Monroe, Union County PD: City of Monroe

SCOTTS & ROBERTS

733 Foster Street
Durham, Durham County
PD: Todd Atlas

SILVERMAN PROJECT

48 Swannanoa River Road Asheville, Buncombe Co. PD: AWANASA. LLC

SOUTH BLOODWORTH

1501-1513 South Bloodworth Street Raleigh, Wake County PD: Ready for Reuse

SOUTH ELM STREET

44 properties along South Elm St. Greensboro, Guilford County PD: City of Greensboro, Dept. of Housing and Urban Development

SOUTH JOHN STREET PROJECT

714 South John Street Goldsboro, Wayne County PD: City of Goldsboro

SOUTHERN APARTMENTS

811 & 1331 W. Morehead Charlotte, Mecklenburg Co. PD: Southern Apartments Group – 49, LLC

SOUTHERN FURNITURE

415 Peanut Road Elizabethtown, Bladen Co. PD: Town of Elizabethtown

SOUTHERN STATES COOPERATIVE

6601 Ward Boulevard Wilson, Wilson County PD: Sirius Metal Recycling, LLC

SOUTHSIDE EAST

S. Roxboro Street & E. Piedmont Avenue Durham, Durham County PD: McCormack Baron Salazar Development, Inc

SPECTRUM MILLS II

136 Patterson Road Kings Mountain, Cleveland County PD: The Spectrum Mills, LLC

STANLEY ENVIRONMENTAL

1404 Angier Avenue Durham, Durham Co.

PD: Stanley Environmental Solutions, LLC

STANLEY FURNITURE

Intersection NC Hwy 73 and 211 West End, Moore Co. PD: JR Square, LLC

STEVCOKNIT FABRICS

615 Old Wilmington Road Wallace, Duplin Co.

PD: Four Points Land Development, LLC

STRATFORD METAL FINISHING

807 S. Marshall Street Winston-Salem, Forsyth County PD: City of Winston-Salem

TARHEEL LIFT

7055 Albert Pick Road Greensboro, Guilford County PD: Idlewild Grading Company

TARHEEL TEXTILE

107 E. 7th Street Winston-Salem, Forsyth Co. PD: Artaissance, LLC

TEXFI - HAW RIVER

105 Stone St. Haw River, Alamance Co. PD: Haw River Historic Development

TEXFI - NEW BERN

Bosch Boulevard New Bern, Craven County PD: MGR, LLC

TFI FINISHING BUILDING WEST

1200 Patterson Avenue Winston-Salem, Forsyth Co. PD: City of Winston-Salem\

THE FOUNDRY

601,619 & 623 Cedar Street Charlotte, Mecklenburg Co. PD: John A. Weston

TOOMEY AVENUE

2240-2250 Toomey Avenue Charlotte, Mecklenburg Co. PD: The Horne Company Partners, LLC

TOWN OF SWEPSONVILLE

2703 Darrell Newton Graham, Alamance County PD: Town of Swepsonville

TYNER STREET REDEVELOPMENT

7810-7842 Tyner St. Charlotte, Mecklenburg Co. PD: Tyner Street Investments, LLC

UNION CARBIDE

5400 Hovis Road Charlotte, Mecklenburg County PD: CSX Transportation, Inc.

WAGON WORKS

1539 & 1517 Waughtown Street Winston-Salem, Forsyth Co. PD: Nissen Wagon Works Properties

WEST LEE STREET SHOPPING CENTER

801-829 West Lee Street Greensboro, Guilford County PD: Weidl Properties II, LLC

WINDSOR OIL

738 River Road
Williamston, Martin Co.
PD: Town of Williamston

WINSTON MUTUAL BLDG

1225 East Fifth Street Winston-Salem, Forsyth County PD: Fifth Street Investments, LLC

WOODLAND MILLS

4021 Highway 108 East Mill Springs, Polk County PD: Polk County

WRIGHTSVILLE AVENUE

2501, 2503, 2505, 2507, 2509 Wrightsville Avenue Wilmington, New Hanover County PD: The Susan A Myers Generation Skipping Trust

ZAGORA – NEW

1327 S. Mint & 309 Lincoln Streets Charlotte, Mecklenburg Co. PD: Batandpick Partners, LLC

PROJECTS PENDING ELIGIBILITY (20)

Project Name City County

4 th & Broad Streets	Winston-Salem	Forsyth
ATC Phase II	Durham	Durham
City Market	Raleigh	Wake
Crabtree Holiday Inn	Raleigh	Wake
Doran Mill	Shelby	Cleveland
Douglas Battery Manufacturing	Winston-Salem	Forsyth
Goodyear Service Center	Charlotte	Mecklenburg
High Point South Center	High Point	Guilford
Interpane Glass	Clinton	Sampson
Lin Pac	Greensboro	Guilford
Minico Building	Asheville	Buncombe
Montana Tractors	Tarboro	Edgecombe
PSNC, Former	Statesville	Iredell
Renaissance Place Apartments	Charlotte	Mecklenburg
Rental Towel	Wilson	Wilson
Sears Service Center	Charlotte	Mecklenburg
Southern Mechanical	Charlotte	Mecklenburg
Static Control	Sanford	Lee
Winston-Salem Police Firing Range	Clemmons	Forsyth
WSECU Wet Pond	Winston-Salem	Forsyth